








Security Closure Map
Horse Creek Complex
Rebel Fire
OR-WIF-170234
September 16, 2017



| Symbol | ID | | | | |
|---|----|--|---------------|---|-----------------|
| | 0 |  | Road Closure |  | Drop Point |
| | |  | Closure Areas |  | Camp |
|  | |  | Fire Area |  | Forest Boundary |

