


Div O

Div M
Branch II

Div K

Div J

Div G



Chetco Bar Fire


OR-RSF-000326

Branch II Briefing Map- Repair

Operational period 9/26/2017

191,067 acres

Perimeter 9/21/2017 @ 1700 hrs



0 1 2 Miles




 Fire Polygon

 Special Protection Areas

 HaulRoute

 SOD Quarantine Area

 Closure

 Drop Point

 Gate

 Helispot

 Incident Command Post

 Landmark

 Lookout

 Mobile Weather Unit

 Pump

 Photo Point

 Repeater

 Safety Zone

 Staging Area

 Water Source

 Water Tank

 Value at Risk

 Division Break

 Branch Break

 Completed - Inspected

 Repair Needed

 No Repair Needed

 Other - See Comments

 Unknown

 ChetcoTimberSales

 Forest Service Roads

 InvCat

 Completed Dozer Line

 Completed Hand Line

 Road as Completed Line

 Ridge/Geographic Feature

 Other

 Unknown

 Completed - Inspected

 Completed - Ready for Inspection

 In Progress

 Repair Needed

 No Repair Needed

 Other - See Comments

 Unknown

 BLM: Bureau of Land Management

 FS: US Forest Service

 FWS: US Fish and Wildlife Service

 ST: State of California; State of Oregon

PNW #2
9/25/2017 - 2222 hrs