

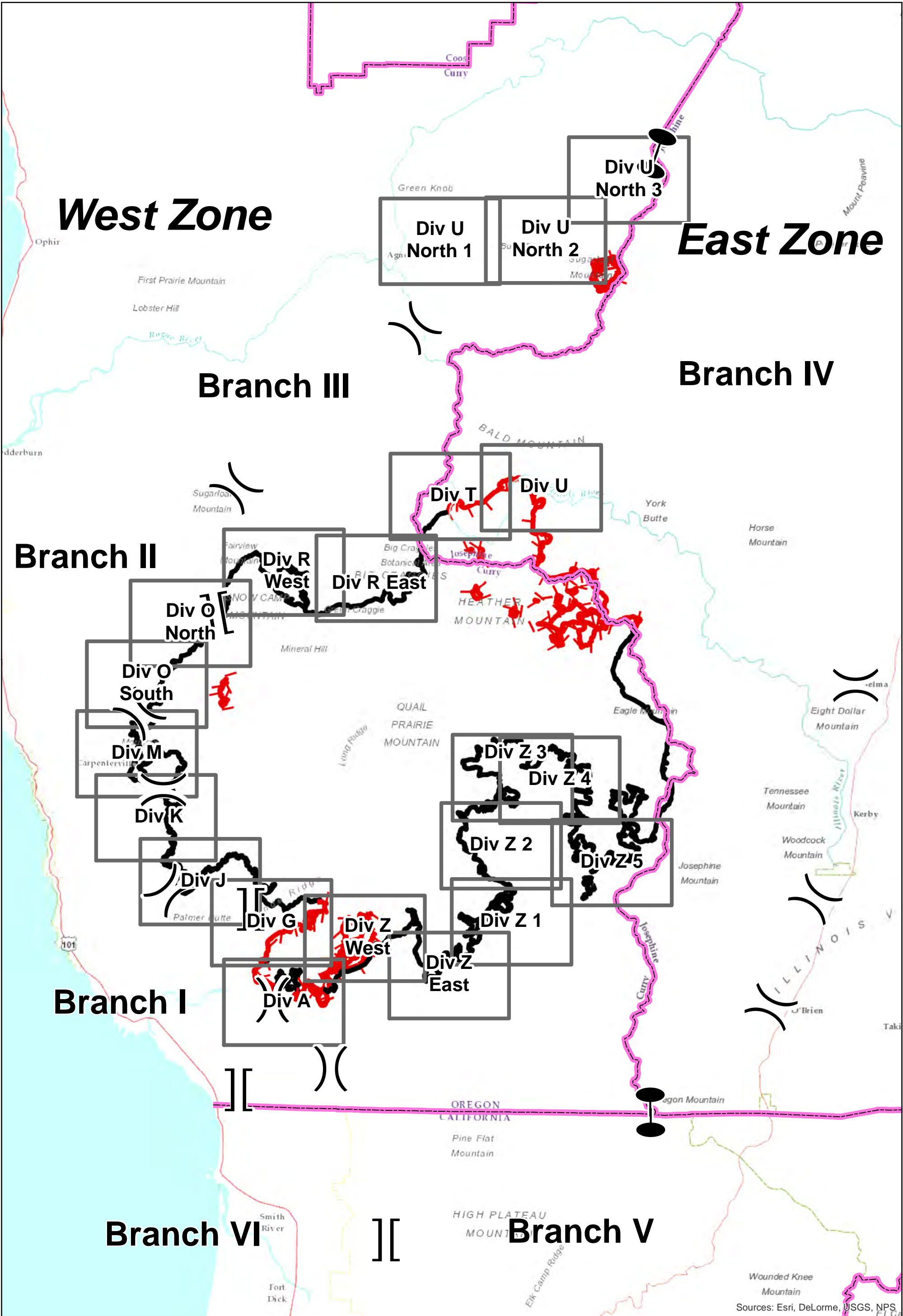


CHETCO BAR FIRE

OR-RSF-000326
9/19/2017

Perimeter as of
9/18/2017 @ 1930 hrs
190,512 acres

Division Map Tiles -
Index



Chetco Bar Fire
OR-RSF-000326

Division Map Tile
Div Z West



Legend

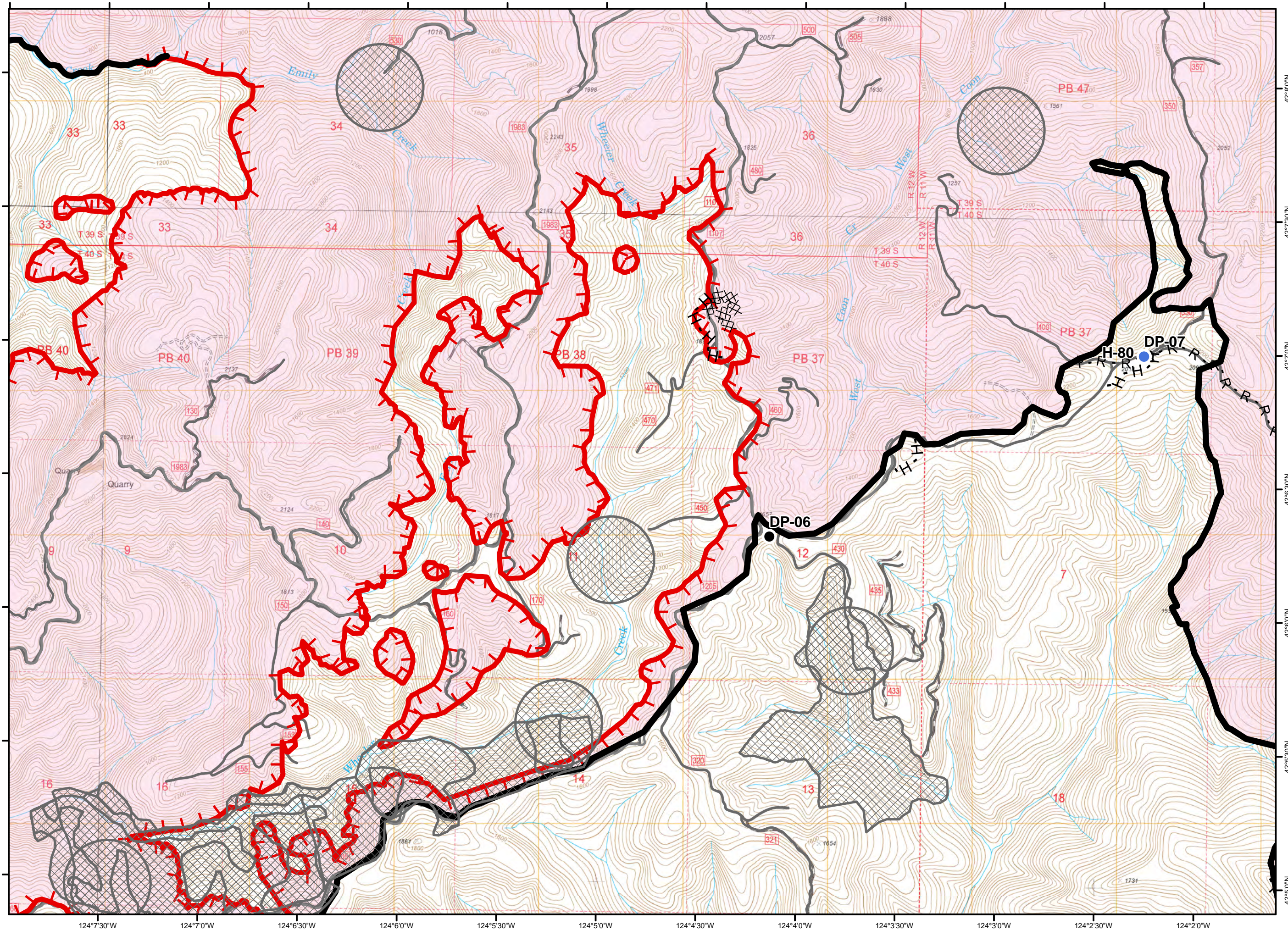
- Drop Point
- Helispot
- Completed Line
- XXXX Completed Dozer Line
- H - Completed Hand Line
- Uncontrolled Fire Edge
- R - Road as Completed Line
- Rock/Gravel
- Special Protection Areas
- Sudden Oak Death (SOD) Quarantine Area
- Fire Perimeter

No movement
of wood from SOD
quarantine area

Operational Period:
9/19/2017

Perimeter
9/18/2017 @ 1930 hrs
190,512 acres

0 0.125 0.25 0.5 Miles



Chetco Bar Fire
OR-RSF-000326

Division Map Tile
Div Z East



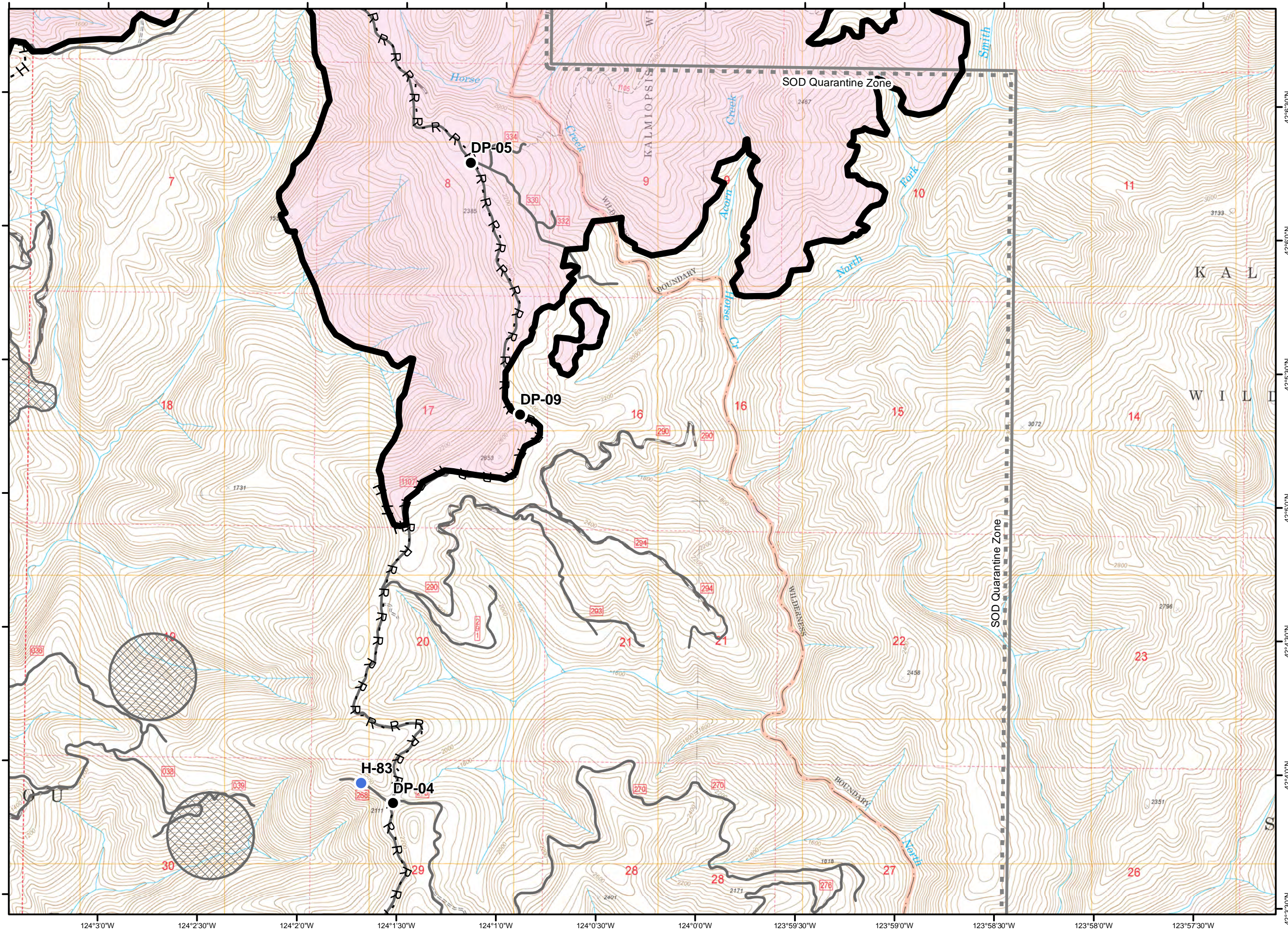
- Legend**
- Drop Point
 - Helispot
 - Completed Line
 - H - Completed Hand Line
 - R - Road as Completed Line
 - ▨ Special Protection Areas
 - ▨ Sudden Oak Death (SOD) Quarantine Area
 - Fire Perimeter

No movement
of wood from SOD
quarantine area

Operational Period:
9/19/2017

Perimeter
9/18/2017 @ 1930 hrs
190,512 acres

0 0.125 0.25 0.5 Miles



Chetco Bar Fire
OR-RSF-000326

Division Map Tile
Div Z 5



Legend

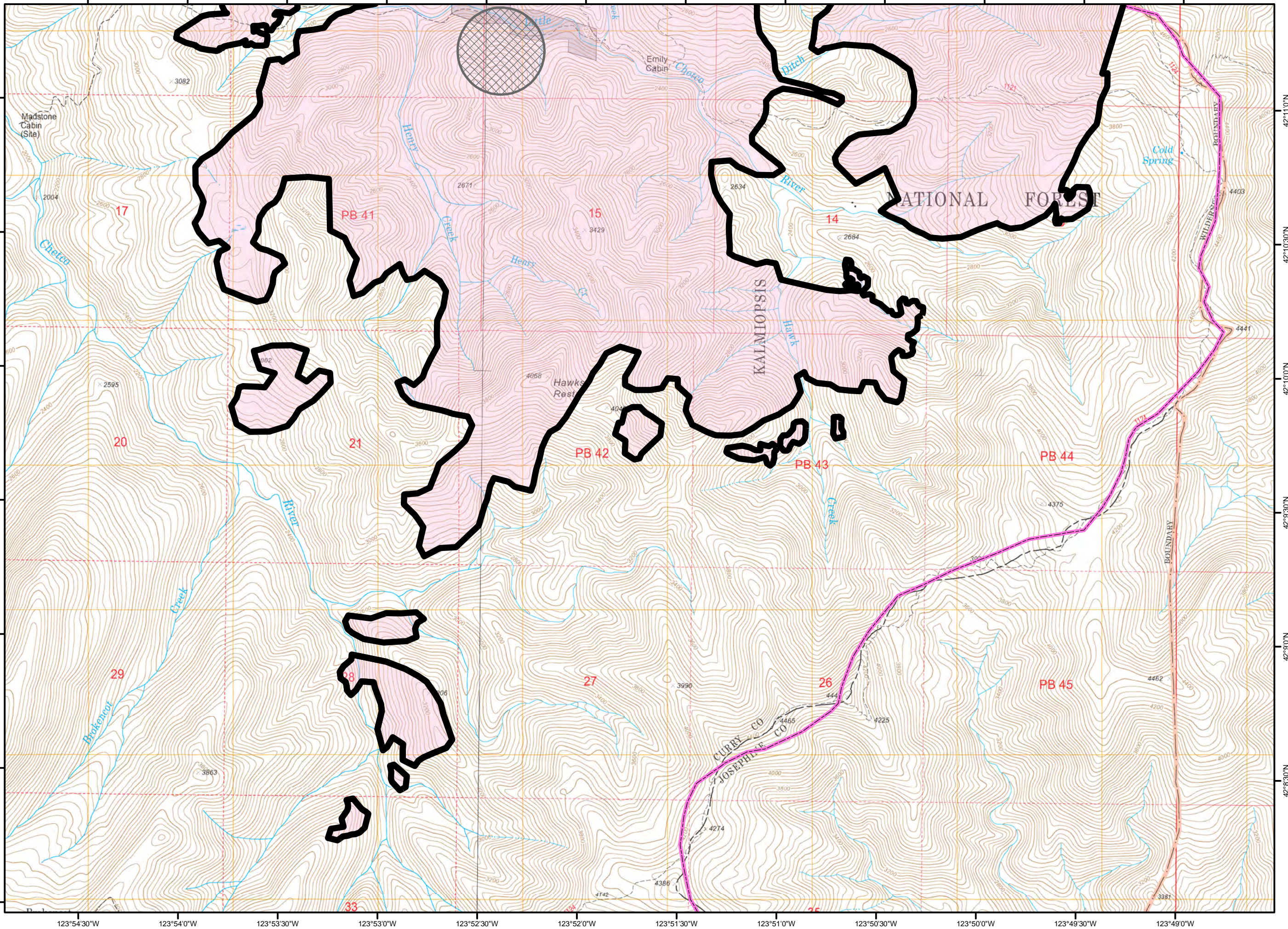
- Completed Line
- County Line / Zone Boundary
- Special Protection Areas
- Fire Perimeter

No movement
of wood from SOD
quarantine area

Operational Period:
9/19/2017

Perimeter
9/18/2017 @ 1930 hrs
190,512 acres

0 0.125 0.25 0.5 Miles



Chetco Bar Fire
OR-RSF-000326

Division Map Tile
Div Z 4



Legend

- Completed Line
- Special Protection Areas
- Fire Perimeter

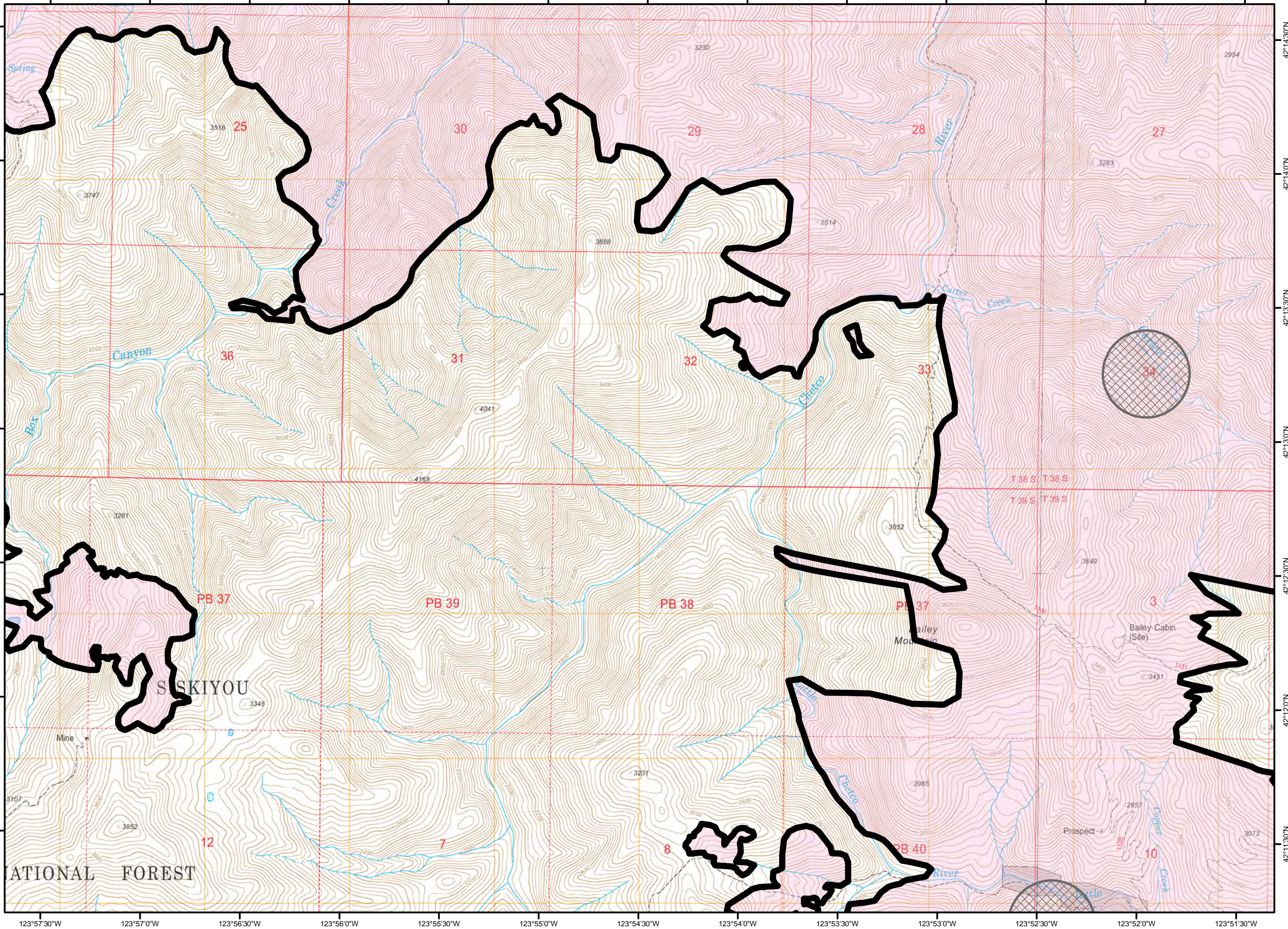
No movement
of wood from SOD
quarantine area

Operational Period:
9/19/2017

Perimeter
9/18/2017 @ 1930 hrs
190,512 acres

0 0.125 0.25 0.5 Miles

N



Chetco Bar Fire
OR-RSF-000326

Division Map Tile
Div Z 3



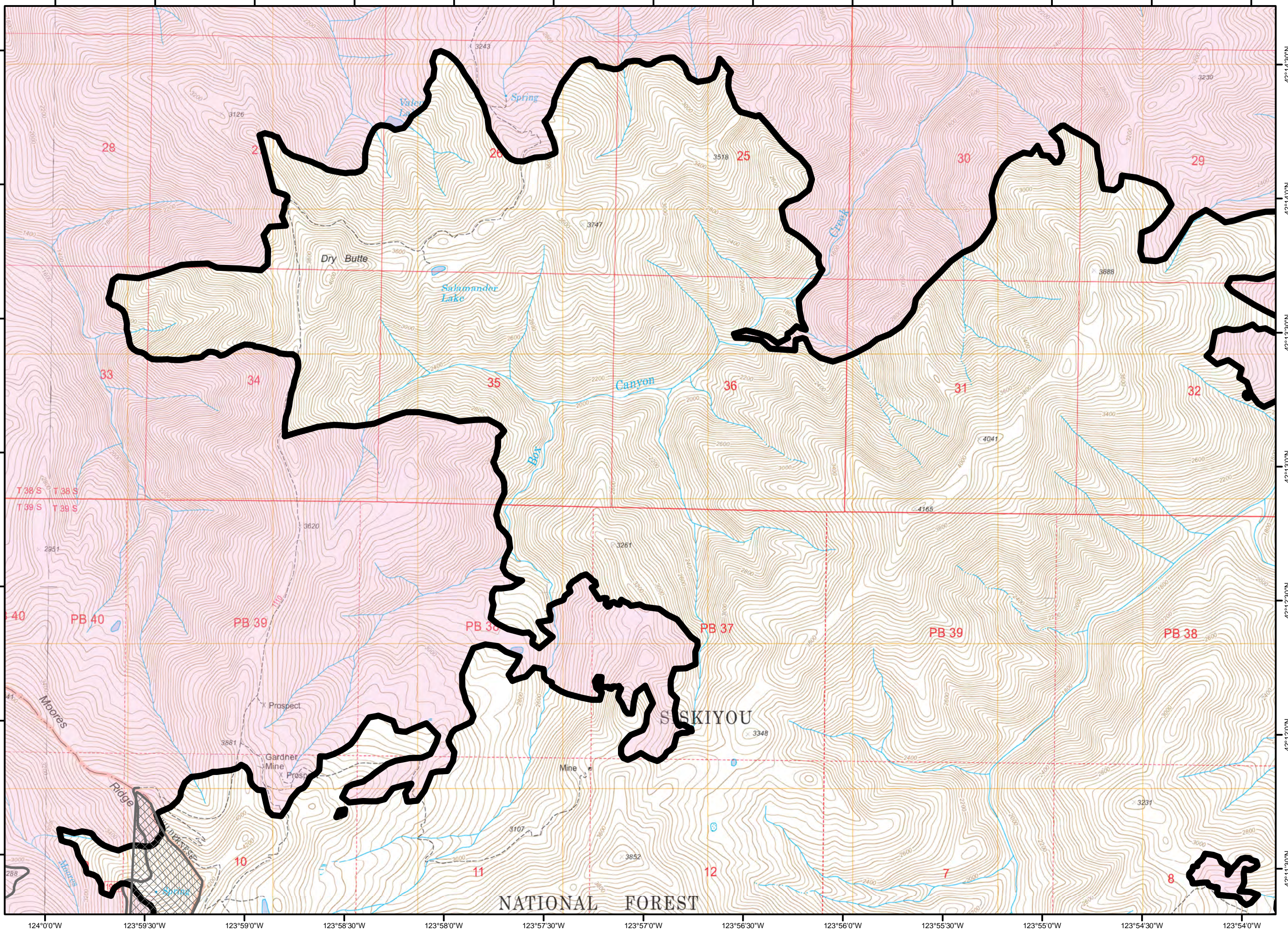
- Legend**
- Completed Line
 - Special Protection Areas
 - Fire Perimeter

No movement
of wood from SOD
quarantine area

Operational Period:
9/19/2017

Perimeter
9/18/2017 @ 1930 hrs
190,512 acres

0 0.125 0.25 0.5 Miles



Chetco Bar Fire
OR-RSF-000326

Division Map Tile
Div Z 2



Legend

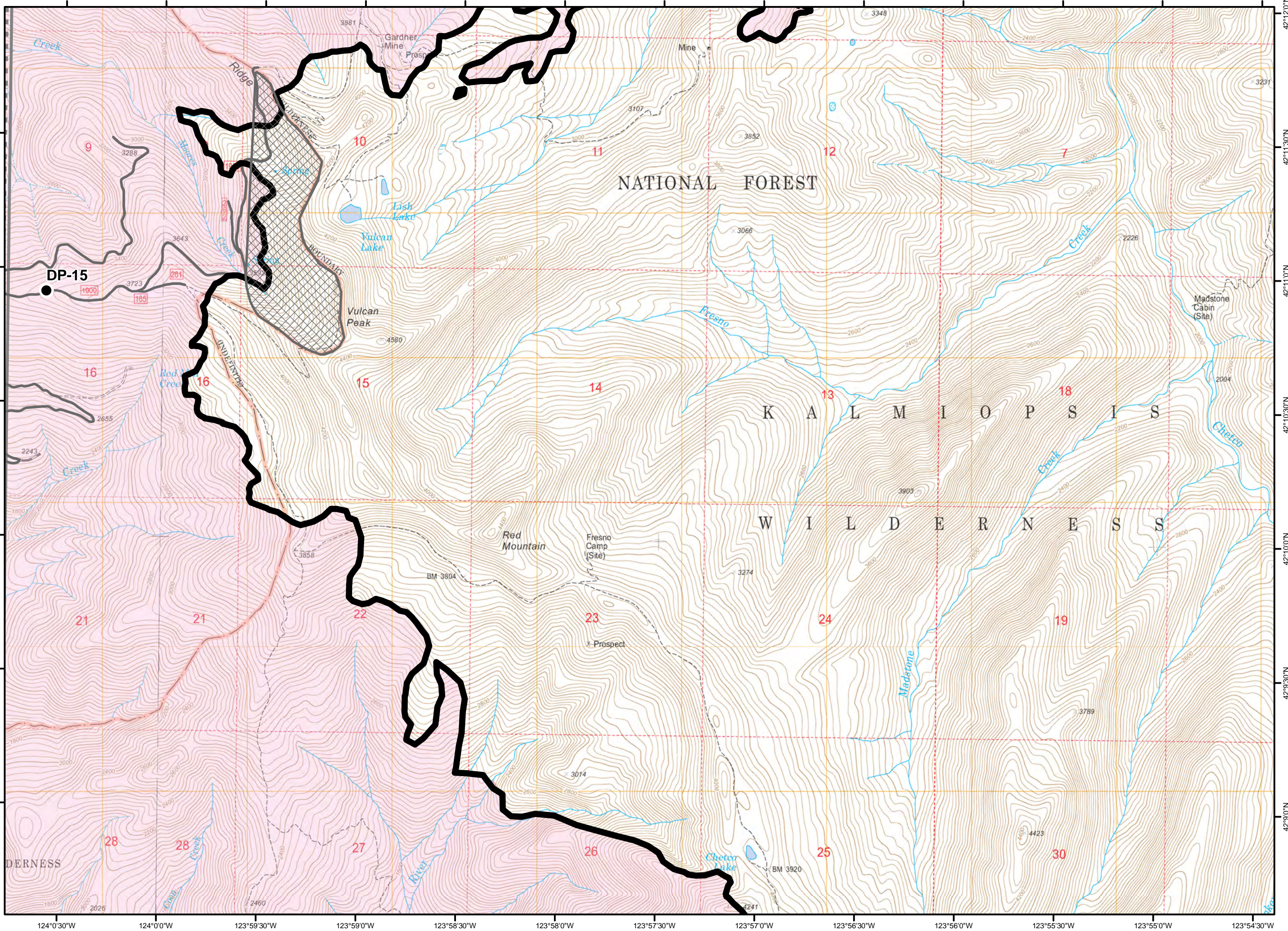
- Drop Point
- Completed Line
- ▨ Special Protection Areas
- ▭ Sudden Oak Death (SOD) Quarantine Area
- Fire Perimeter

No movement
of wood from SOD
quarantine area

Operational Period:
9/19/2017

Perimeter
9/18/2017 @ 1930 hrs
190,512 acres

0 0.125 0.25 0.5 Miles



Chetco Bar Fire
OR-RSF-000326

Division Map Tile
Div Z 1



Legend

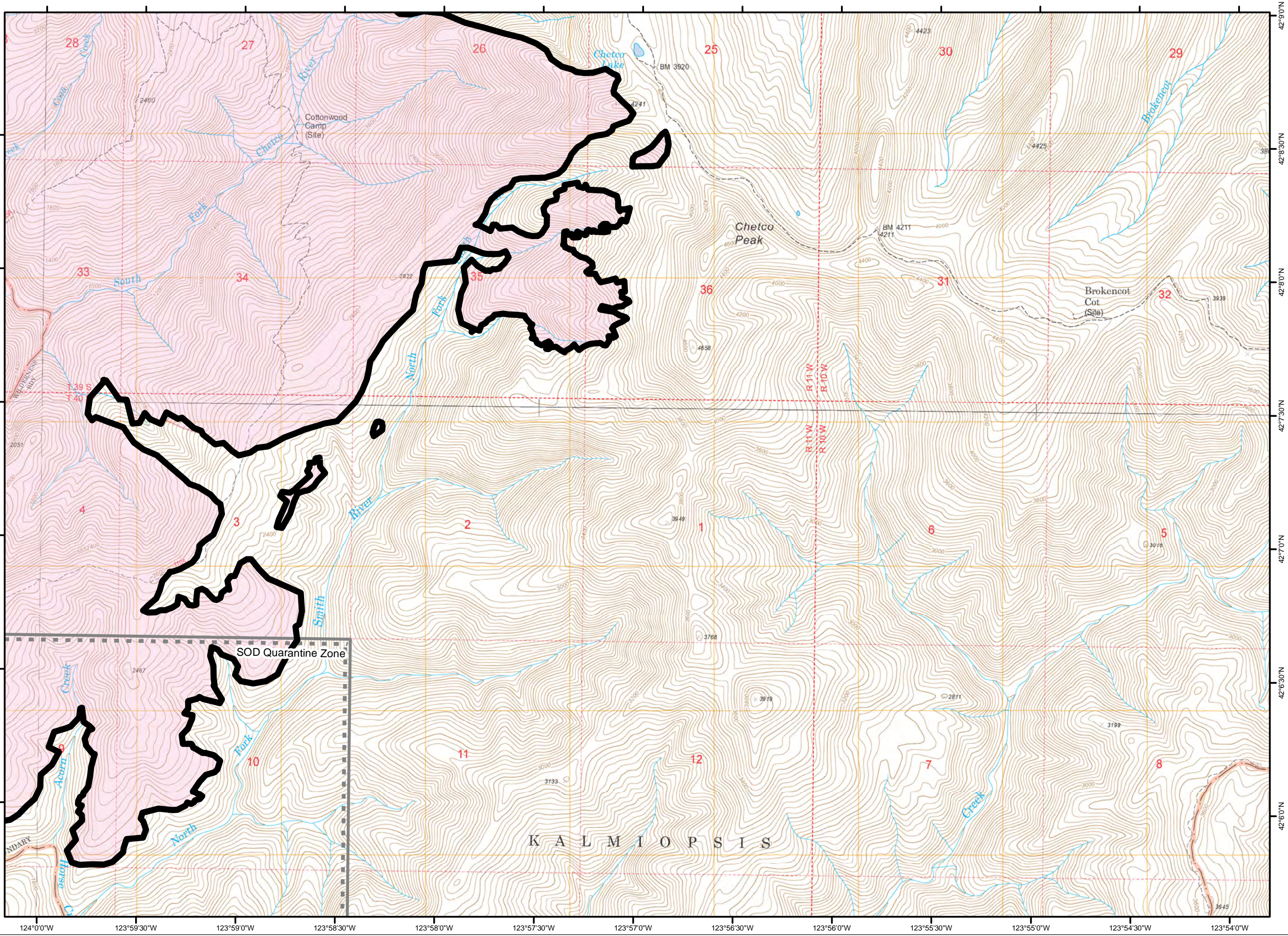
- Completed Line
- Sudden Oak Death (SOD) Quarantine Area
- Fire Perimeter

No movement
of wood from SOD
quarantine area

Operational Period:
9/19/2017

Perimeter
9/18/2017 @ 1930 hrs
190,512 acres

0 0.125 0.25 0.5 Miles




Chetco Bar Fire
OR-RSF-000326

Division Map Tile

Div U



Legend

-  Spot Fire
-  Uncontrolled Fire Edge
-  Road as Completed Line
-  Special Protection Areas
-  Fire Perimeter

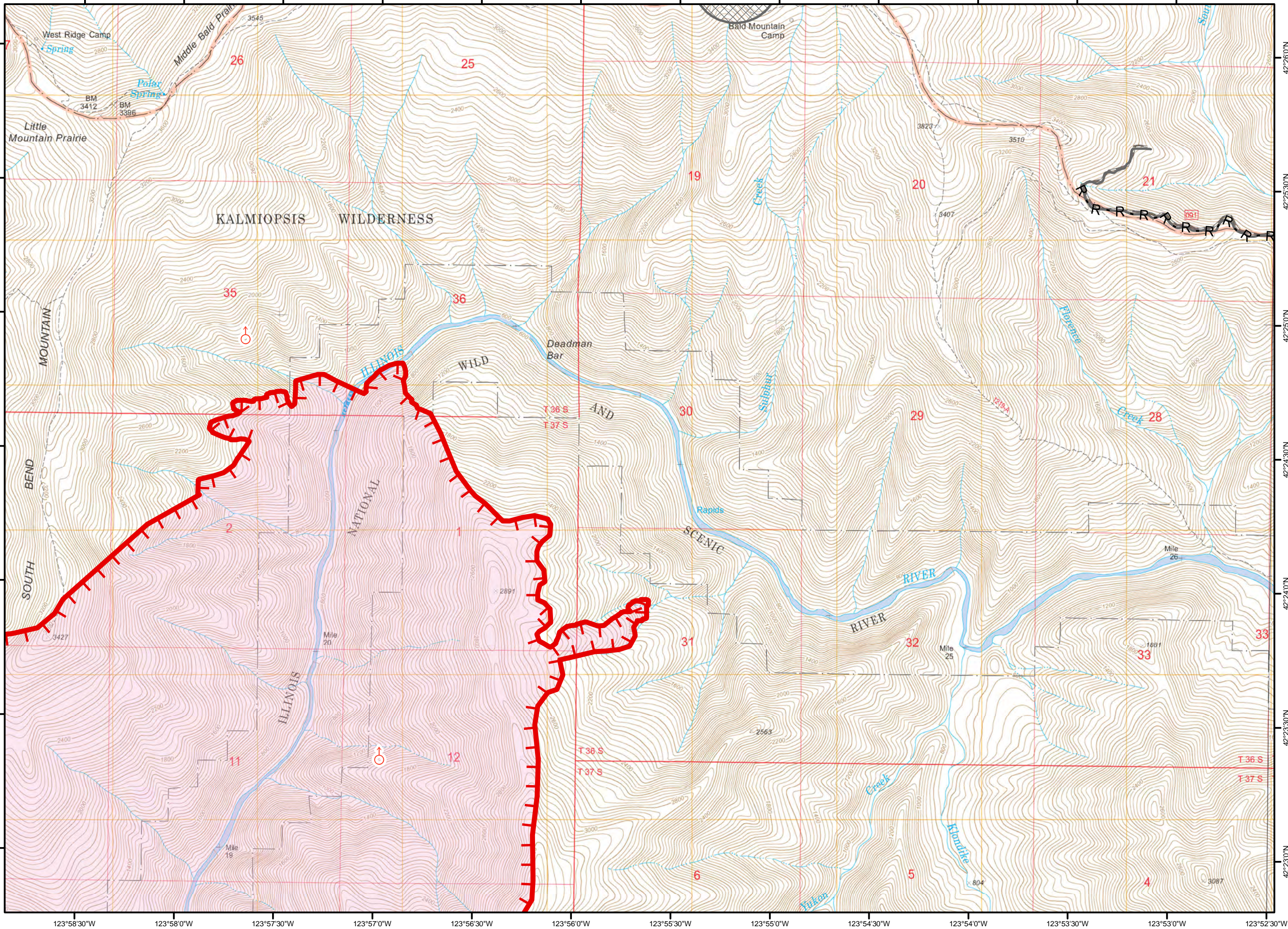
No movement
of wood from SOD
quarantine area

Operational Period:
9/19/2017

Perimeter
9/18/2017 @ 1930 hrs
190,512 acres

0 0.125 0.25 0.5 Miles

N



Chetco Bar Fire
OR-RSF-000326

Division Map Tile
Div U North 3



Legend

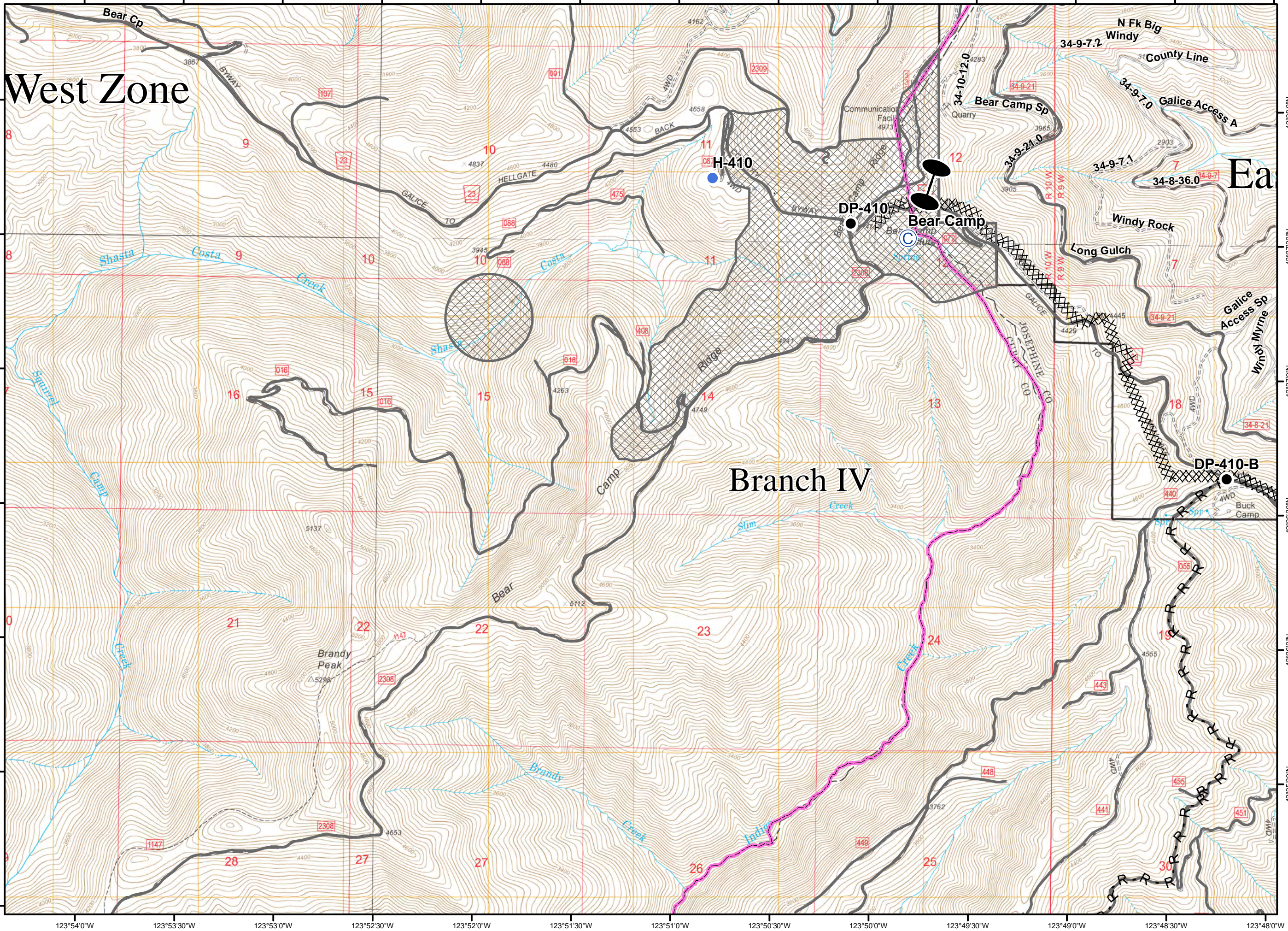
- Camp
- Drop Point
- Helispot
- Zone Break
- Completed Dozer Line
- R - Road as Completed Line
- County Line / Zone Boundary
- Special Protection Areas

No movement
of wood from SOD
quarantine area

Operational Period:
9/19/2017

Perimeter
9/18/2017 @ 1930 hrs
190,512 acres

0 0.125 0.25 0.5 Miles



Chetco Bar Fire
OR-RSF-000326

Division Map Tile
Div U North 2



Legend

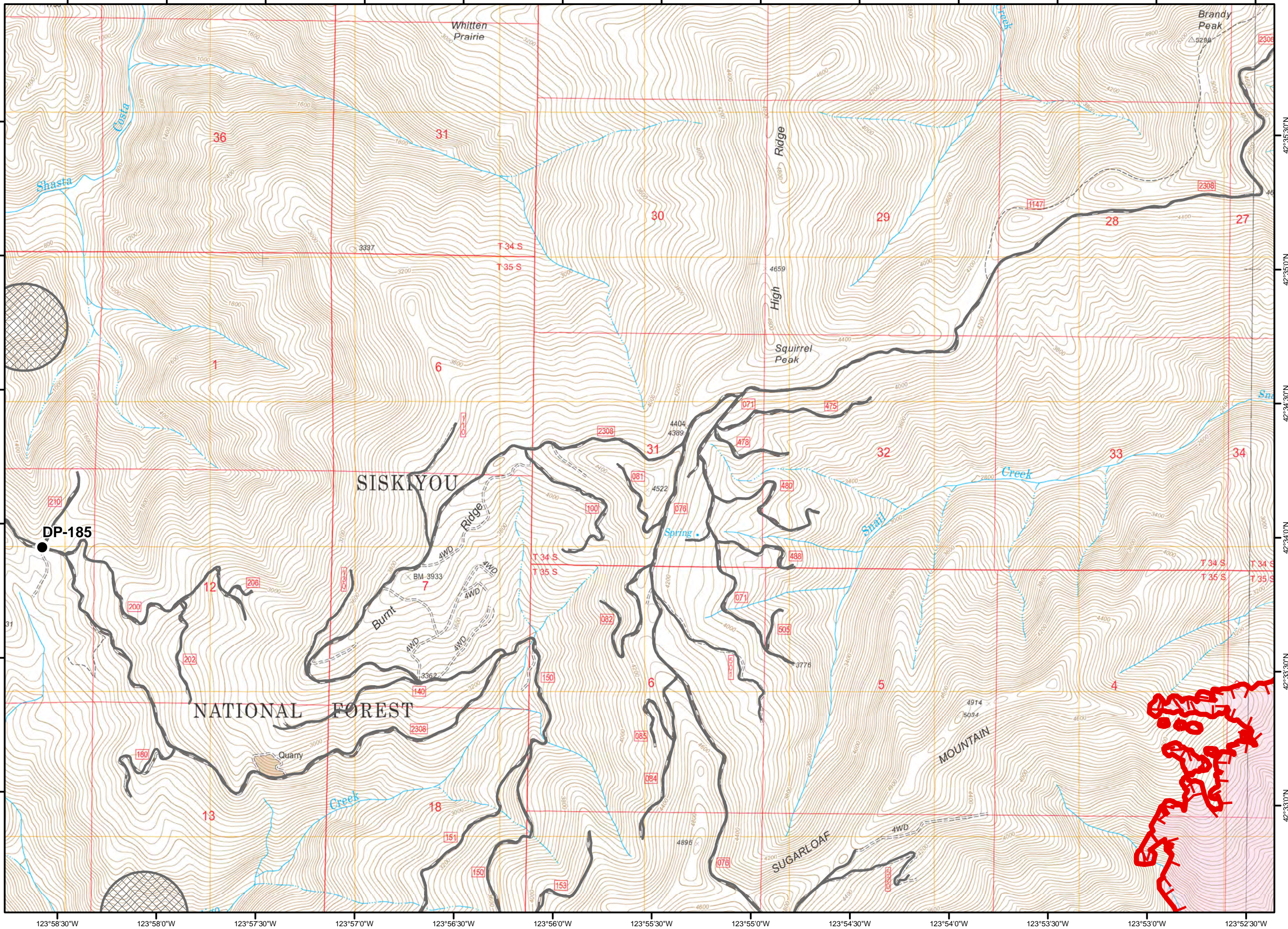
- Drop Point
- Uncontrolled Fire Edge
- Special Protection Areas
- Fire Perimeter

No movement
of wood from SOD
quarantine area

Operational Period:
9/19/2017

Perimeter
9/18/2017 @ 1930 hrs
190,512 acres

0 0.125 0.25 0.5 Miles



Chetco Bar Fire
OR-RSF-000326

Division Map Tile
Div U North 1



Legend

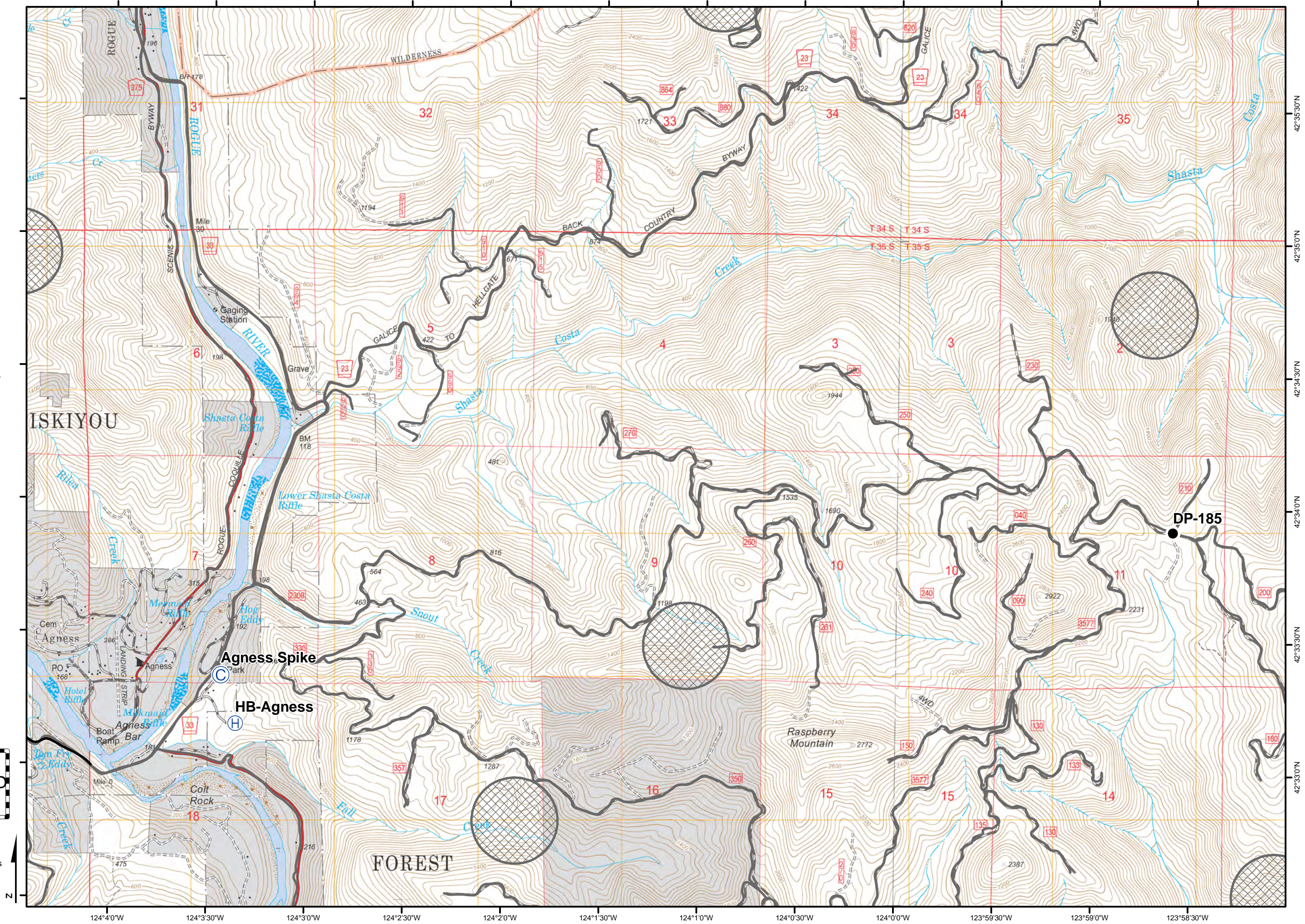
- Ⓒ Camp
- Drop Point
- Ⓗ Helibase
- Paved
- - - Single Lane
- ▨ Special Protection Areas

No movement
of wood from SOD
quarantine area

Operational Period:
9/19/2017

Perimeter
9/18/2017 @ 1930 hrs
190,512 acres

0 0.125 0.25 0.5 Miles



Chetco Bar Fire
OR-RSF-000326

Division Map Tile

Div T



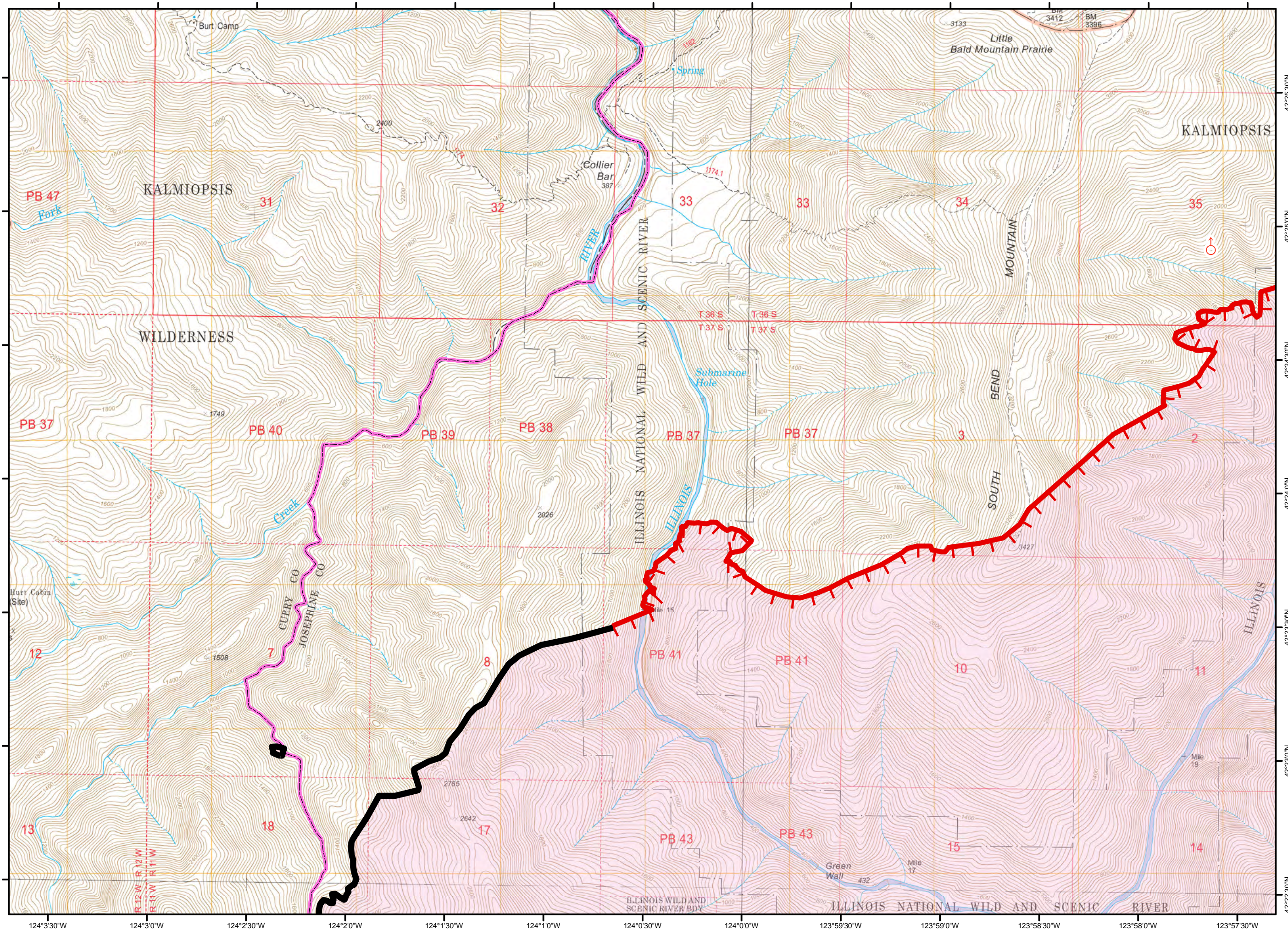
- Legend
- Spot Fire
 - Completed Line
 - Uncontrolled Fire Edge
 - County Line / Zone Boundary
 - Fire Perimeter

No movement
of wood from SOD
quarantine area

Operational Period:
9/19/2017

Perimeter
9/18/2017 @ 1930 hrs
190,512 acres

0 0.125 0.25 0.5 Miles



Chetco Bar Fire
OR-RSF-000326

Division Map Tile
Div R West



Legend

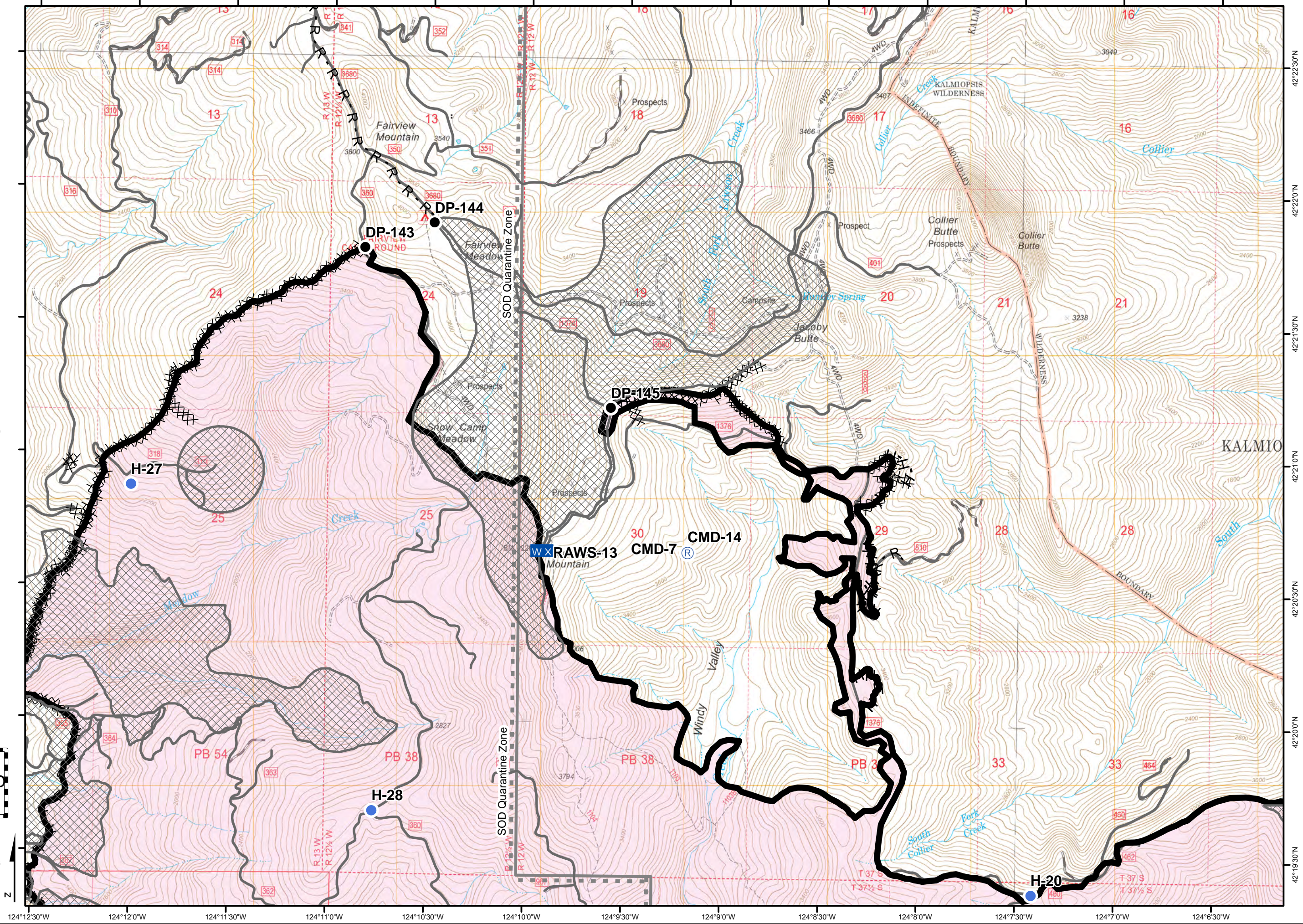
- Drop Point
- Helispot
- W X Mobile Weather Unit
- Ⓡ Repeater
- Completed Line
- XXX Completed Dozer Line
- H - Completed Hand Line
- R - Road as Completed Line
- Rock/Gravel
- Special Protection Areas
- Sudden Oak Death (SOD) Quarantine Area
- Fire Perimeter

No movement
of wood from SOD
quarantine area

Operational Period:
9/19/2017

Perimeter
9/18/2017 @ 1930 hrs
190,512 acres

0 0.125 0.25 0.5 Miles



Chetco Bar Fire
OR-RSF-000326

Division Map Tile
Div R East



Legend

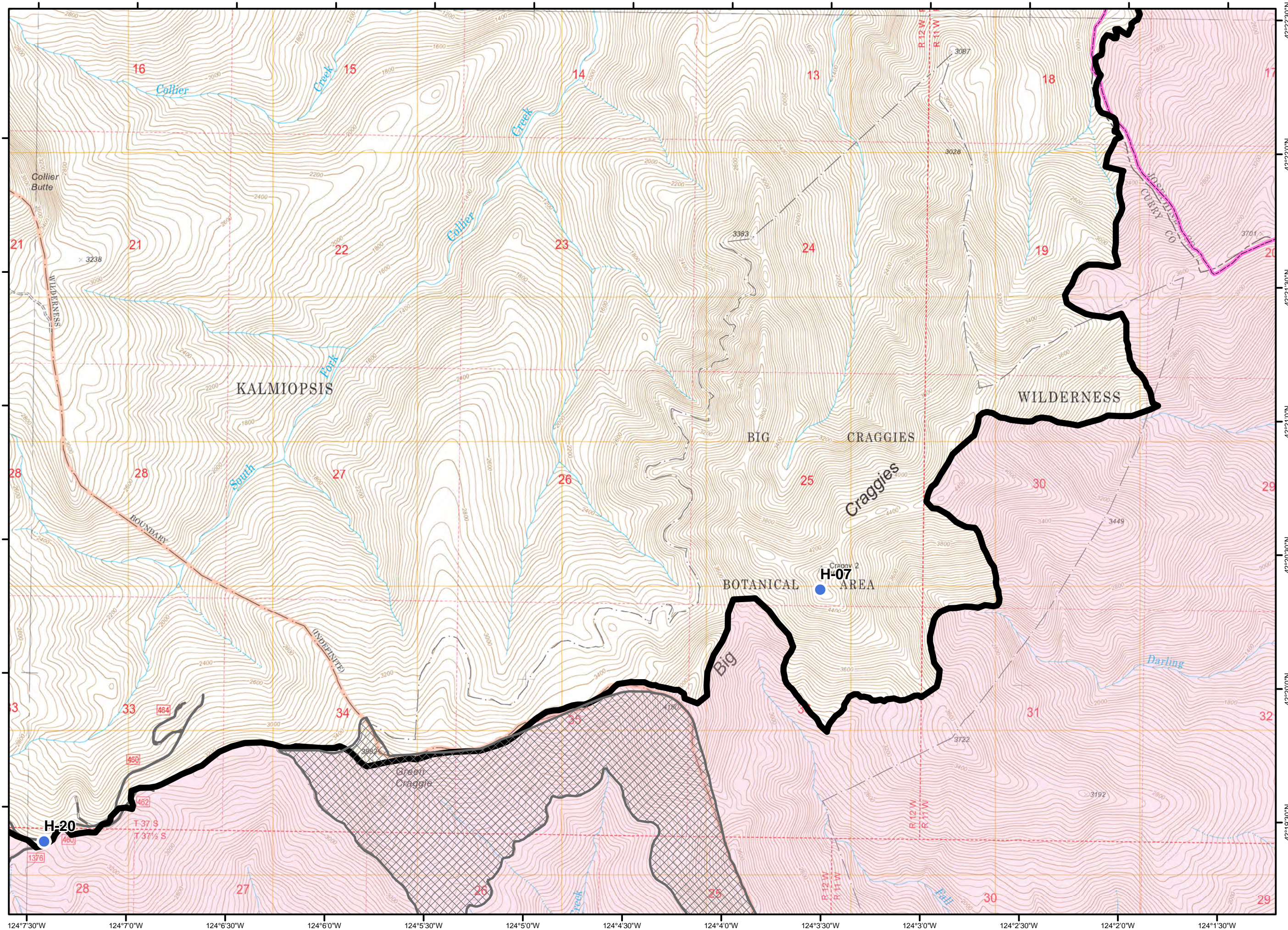
- Helispot
- Completed Line
- County Line / Zone Boundary
- ▨ Special Protection Areas
- Fire Perimeter

No movement
of wood from SOD
quarantine area

Operational Period:
9/19/2017

Perimeter
9/18/2017 @ 1930 hrs
190,512 acres

0 0.125 0.25 0.5 Miles



Chetco Bar Fire
OR-RSF-000326

Division Map Tile
Div O South



Legend

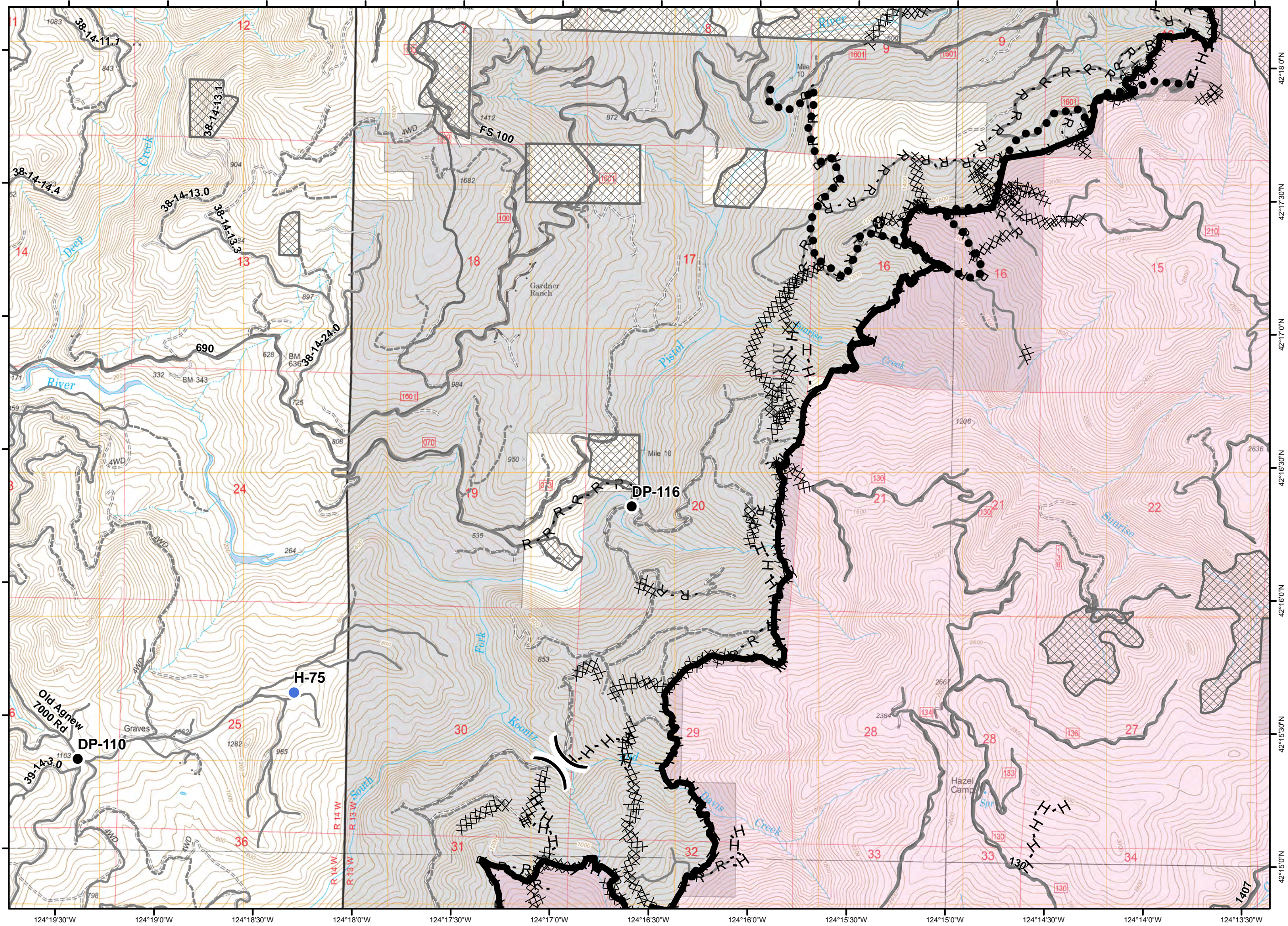
- Drop Point
- Helispot
-) (Division Break
- Completed Line
- XXXX Completed Dozer Line
- H - Completed Hand Line
- R - Road as Completed Line
- Planned Secondary Line
- () Ridge/Geographic Feature
- ⊕ Other
- Rock/Gravel
- - - Single Lane
- Special Protection Areas
- Sudden Oak Death (SOD) Quarantine Area
- Fire Perimeter

No movement
of wood from SOD
quarantine area

Operational Period:
9/19/2017

Perimeter
9/18/2017 @ 1930 hrs
190,512 acres

0 0.125 0.25 0.5 Miles



Chetco Bar Fire
OR-RSF-000326

Division Map Tile
Div O North



Legend

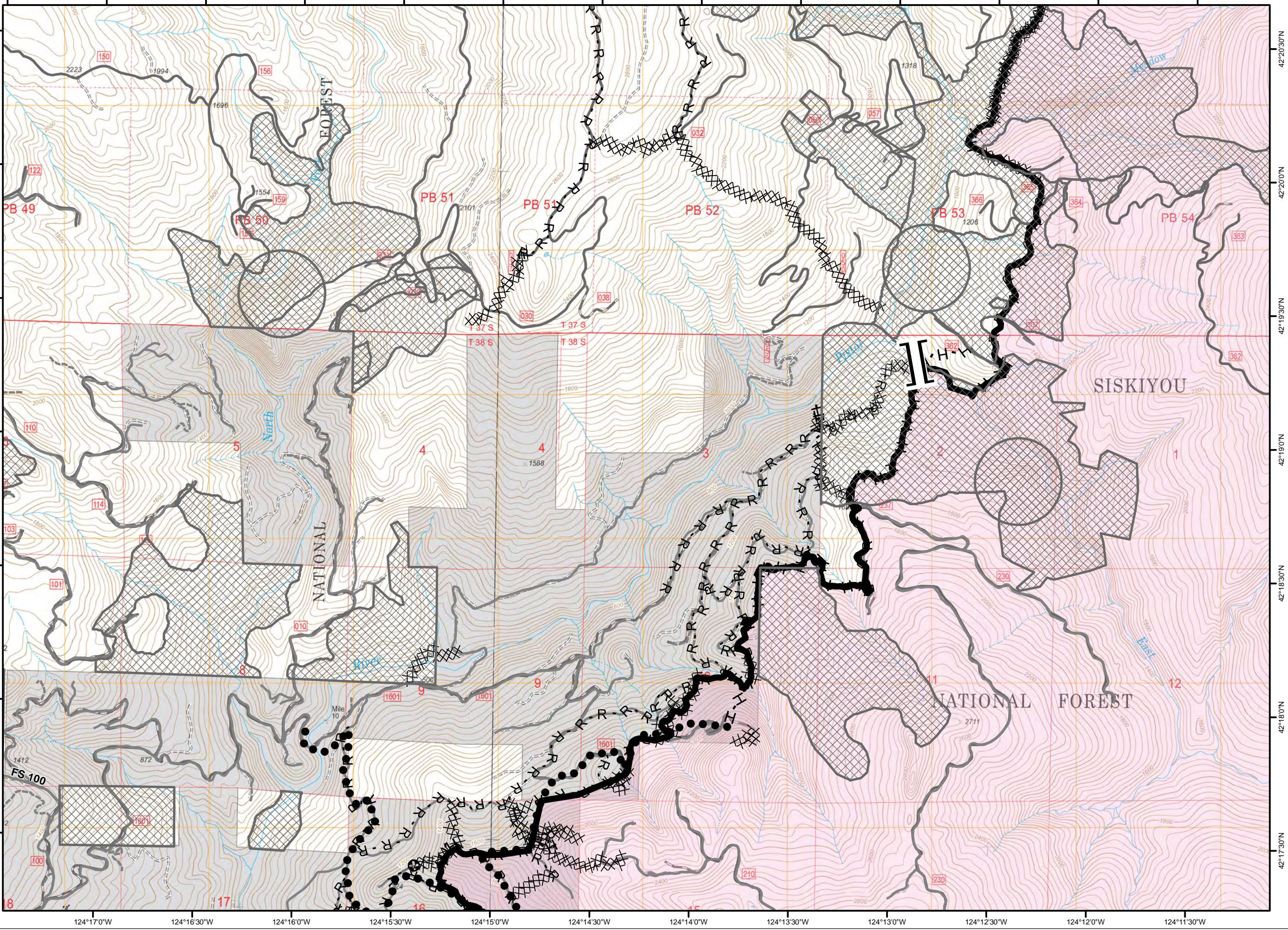
- || Branch Break
- Completed Line
- XXXX Completed Dozer Line
- H - Completed Hand Line
- R - Road as Completed Line
- Planned Secondary Line
- ⊕ Other
- Rock/Gravel
- - - Single Lane
- Special Protection Areas
- Sudden Oak Death (SOD) Quarantine Area
- Fire Perimeter

No movement
of wood from SOD
quarantine area

Operational Period:
9/19/2017

Perimeter
9/18/2017 @ 1930 hrs
190,512 acres

0 0.125 0.25 0.5 Miles



Chetco Bar Fire
OR-RSF-000326

Division Map Tile

Div M



- Legend**
- Drop Point
 - Helispot
 -) (Division Break
 - Completed Line
 - XXXX Completed Dozer Line
 - H - Completed Hand Line
 - R - Road as Completed Line
 - Oregon Coast Hwy
 - Paved
 - Rock/Gravel
 - - - Single Lane
 - Special Protection Areas
 - Sudden Oak Death (SOD) Quarantine Area
 - Fire Perimeter

No movement
of wood from SOD
quarantine area

Operational Period:
9/19/2017

Perimeter
9/18/2017 @ 1930 hrs
190,512 acres

0 0.125 0.25 0.5 Miles

↑

N

This topographic map displays the Chetco Bar Fire perimeter, which is outlined in a thick black line. The map includes a grid of red and yellow lines representing township and range coordinates. Key features include:

- Geographic Labels:** Siskiyou National Forest, Pistol River, South Fork, Kootz Davis Rd, Bosley Butte Rd, and various creeks like Bull, Gulch, and Scott.
- Infrastructure:** Roads such as Old Agnew Rd, Konaick Road, and various local roads like 39-14-3.0, 39-13-8.0, and 39-14-14.0.
- Fire Management Features:** Completed lines (solid black), completed dozer lines (cross-hatched), and completed hand lines (marked with 'H').
- Quarantine Areas:** Sudden Oak Death (SOD) Quarantine Areas are indicated by cross-hatched rectangles.
- Drop Points and Helispots:** DP-110, DP-100, H-70, and H-67 are marked on the map.
- Topography:** Contour lines show elevation, with peaks like 1439, 1412, and 1641.

Chetco Bar Fire
OR-RSF-000326

Division Map Tile
Div K



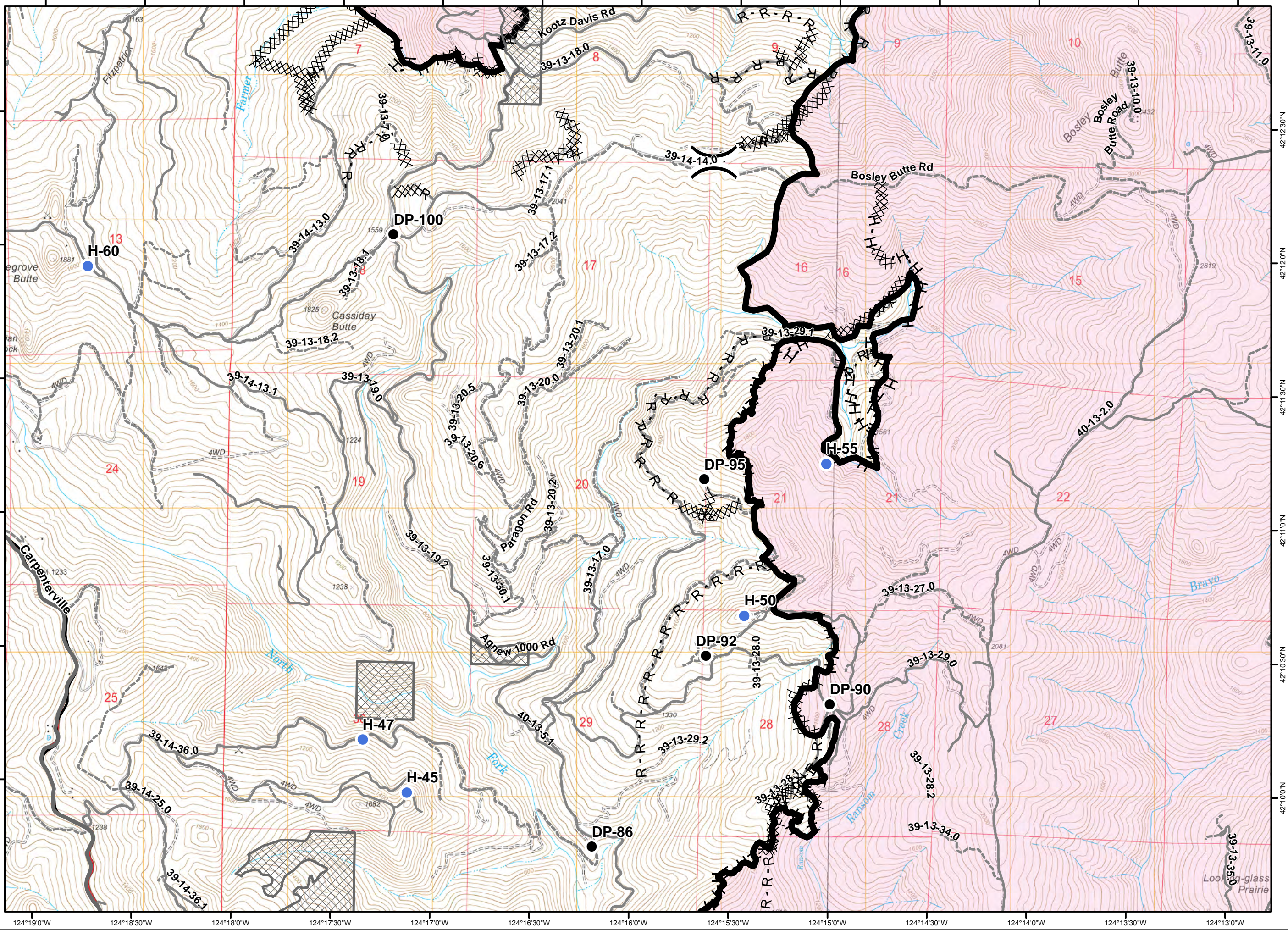
- Legend**
- Drop Point
 - Helispot
 -) (Division Break
 - Completed Line
 - XXXX Completed Dozer Line
 - H - Completed Hand Line
 - R - Road as Completed Line
 - Oregon Coast Hwy
 - Paved
 - Rock/Gravel
 - - - Single Lane
 - XXXX Special Protection Areas
 - Sudden Oak Death (SOD) Quarantine Area
 - Fire Perimeter

No movement
of wood from SOD
quarantine area

Operational Period:
9/19/2017

Perimeter
9/18/2017 @ 1930 hrs
190,512 acres

0 0.125 0.25 0.5 Miles



Div J



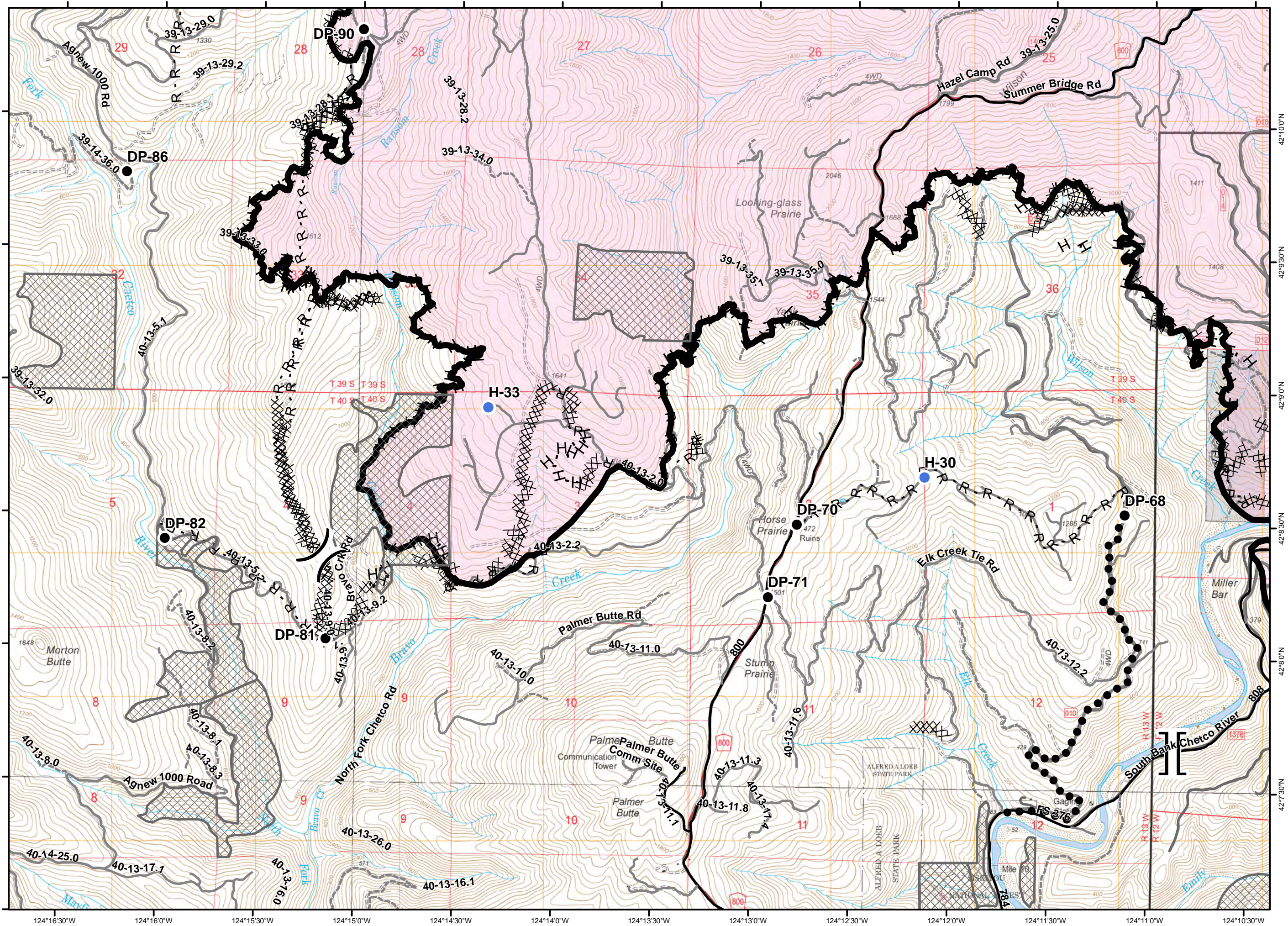
- Drop Point
- Helispot
-) (Division Break
-] [Branch Break
- Completed Line
- XXXX Completed Dozer Line
- H - Completed Hand Line
- R - Road as Completed Line
- ● Planned Secondary Line
- Paved
- Rock/Gravel
- Single Lane
- ☒ Special Protection Areas
- ☒ Sudden Oak Death (SOD) Quarantine Area
- Fire Perimeter

No movement
of wood from SOD
quarantine area

Operational Period: 9/19/2017

Perimeter
9/18/2017 @ 1930 hrs
190,512 acres

0 0.125 0.25 0.5 Miles



Chetco Bar Fire
OR-RSF-000326

Division Map Tile
Div G



Legend

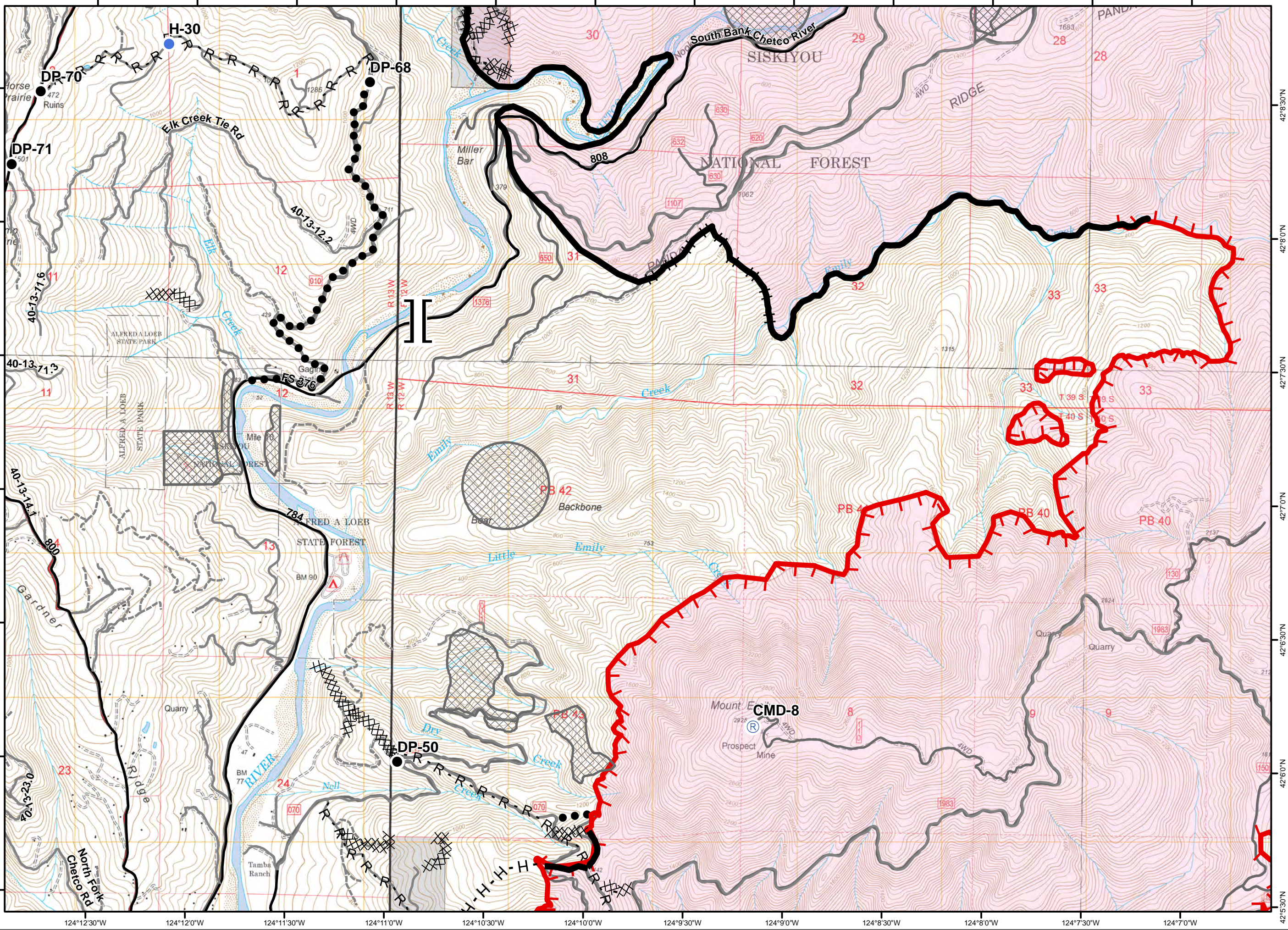
- Drop Point
- Helispot
- Ⓡ Repeater
- || Branch Break
- Completed Line
- XXXX Completed Dozer Line
- H - Completed Hand Line
- Uncontrolled Fire Edge
- R - Road as Completed Line
- Planned Secondary Line
- Paved
- Rock/Gravel
- - - Single Lane
- Special Protection Areas
- Sudden Oak Death (SOD) Quarantine Area
- Fire Perimeter

No movement
of wood from SOD
quarantine area

Operational Period:
9/19/2017

Perimeter
9/18/2017 @ 1930 hrs
190,512 acres

0 0.125 0.25 0.5 Miles



Chetco Bar Fire
OR-RSF-000326

Division Map Tile
Div A



- Legend**
- Drop Point
 -) (Division Break
 - Completed Line
 - XXXX Completed Dozer Line
 - H - Completed Hand Line
 - Uncontrolled Fire Edge
 - R - Road as Completed Line
 - Paved
 - Rock/Gravel
 - - - Single Lane
 - Special Protection Areas
 - Sudden Oak Death (SOD) Quarantine Area
 - Fire Perimeter

No movement
of wood from SOD
quarantine area

Operational Period:
9/19/2017

Perimeter
9/18/2017 @ 1930 hrs
190,512 acres

0 0.125 0.25 0.5 Miles

