

# Chetco Bar Fire



OR-RSF-000326


**Operations/Fire History**


**9/19/2017**


190,273 acres


IR Perimeter 9/18/2017 @ 1646 hrs





-  Uncontrolled Fire Edge



 Completed Line


 County Line / Zone Boundary


 Fire Polygon
- Fire History

 1990-1995

 1996-1999

 2000-2005
-  2006-2009

 2010-2015

 Rivers