

# Indigo Fire

Indigo: 578 Acres  
OR-RSF-000784  
IR Perimeter 9/17/2017 @ 0300 hrs

Chetco Bar: 190,512 Acres  
OR-RSF-000326  
GPS Perimeter 9/18/2017 @ 2030 hrs

JO 9/19/2017 0600



A horizontal scale bar with tick marks at 0, 0.5, 1, 1.5, and 2. The word "Miles" is written at the right end of the bar.












## Indigo Fire

Agness

## Curry Oak Flats

© Bear Camp

## Illinois River

-  Uncontrolled Fire Edge      Roads  
 Completed Dozer Line      Indigo Fire Perimeter  
 Completed Hand Line      Rogue River-Siskiyou National Forests  
 Road as Completed Line      Rivers  
 Planned Fire Line      Waterbody  
 Camp

Source: Esri, DigitalGlobe, GeoEye, Earthstar Geographics, CNES/Airbus DS, USDA, USGS, AeroGRID, IGN, and the GIS User Community