






















Division Map Tile



- Drop Point
- Helispot
- wx** Mobile Weather Unit
- Ⓡ Repeater



-  Campground
-  Lookout/Cabin
-  Trailhead
-  Completed Line
-  Completed Dozer Line
-  Completed Hand Line
-  Uncontrolled Fire Edge
-  Road as Completed Line
-  Proposed Dozer Line
-  Planned Fire Line
-  Planned Secondary Line
-  Biscuit Dozer Lines
-  County Line / Zone Boundary
-  Forest Service Roads
-  South Coast Lumber Roads
-  Gravel/Rock
-  Single Lane Gravel
-  Primary Routes
-  Sudden Oak Death (SOD) Quarantine Area
-  Special Protection Areas
-  Fire Perimeter

IR Perimeter
9/15/2017 @ 2212 hrs

