



















Chetco Bar Fire

Public Information Map

Chetco Bar: 189,562 Acres
OR-RSF-000326
IR Perimeter 9/15/2017 @ 2112 hrs

Indigo: 578 Acres
OR-RSF-000784
IR Perimeter 9/17/2017 @ 0300 hrs

JO 9/17/2017 0900

-  Incident Command Post
-  Uncontrolled Fire Edge
-  Completed Line
-  Completed Dozer Line
-  H - H Completed Hand Line
-  R - R Road as Completed Line
-  Planned Fire Line
-  State
-  County
-  Highways
-  Streets (Josephine Co)
-  Level 2 Evacuation Area
-  Chetco Bar Fire Perimeter
-  Biscuit Fire 2002
-  Forest Closure
-  Rivers
-  Waterbody
-  Rogue River-Siskiyou National Forests



0 2.5 5 7.5 10
Miles

