









## Division Map Tile

### Div U North 3



### Legend

-  Special Protection Areas
-  Completed Dozer Line
-  Biscuit Dozer Lines
-  County Line / Zone Boundary
-  Camp
-  Drop Point
-  Helispot
-  Zone Break

No movement  
of wood from SOD  
quarantine area

Operational Period:	IR Perimeter
9/16/2017	9/14/2017 @ 2349 hrs
	188,284 acres

