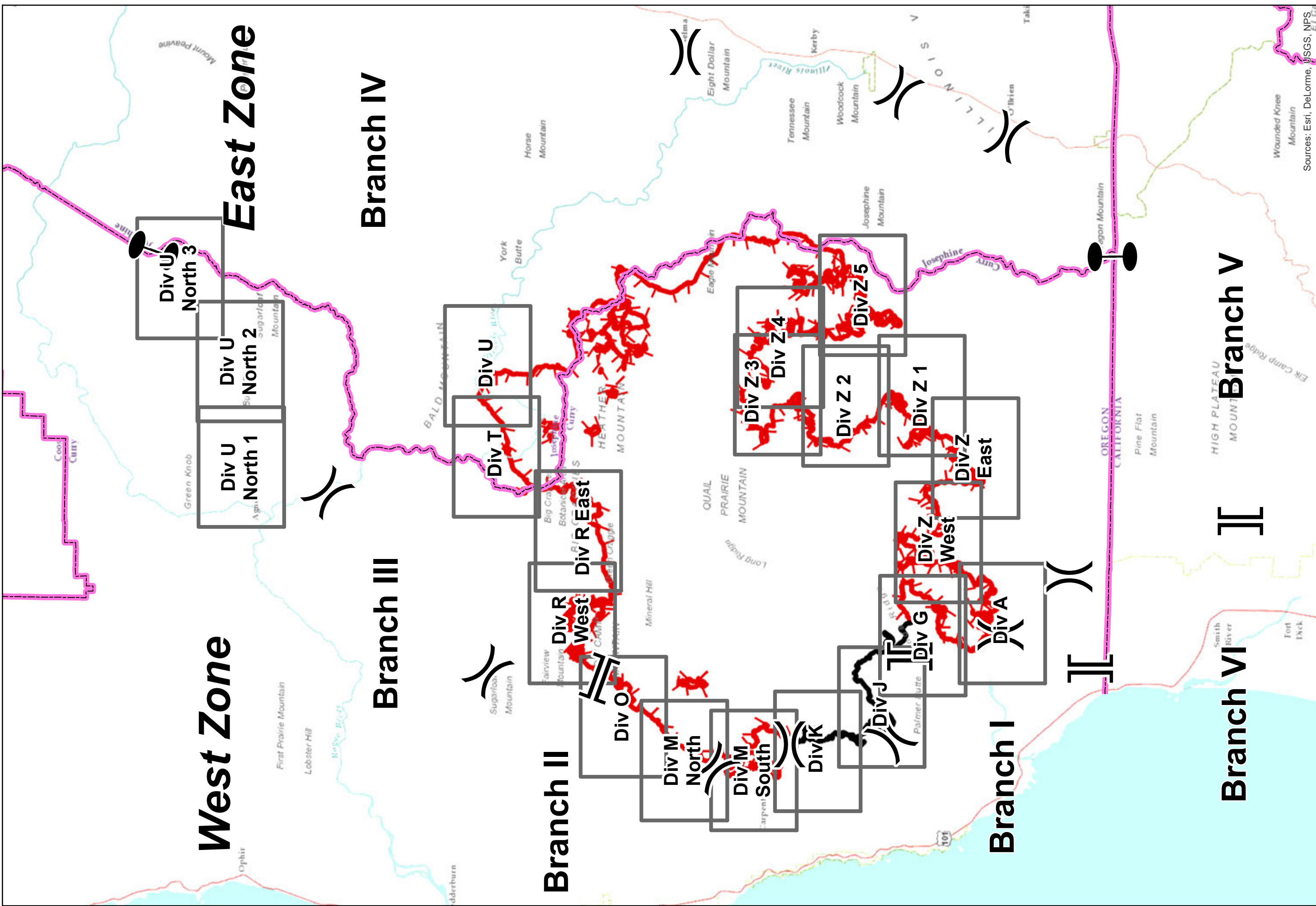




**CHETCO BAR FIRE**  
OR-RSF-000326  
9/12/2017

Perimeter as of  
9/10/201 @ 2253 hrs  
184,257 acres

**Division MapTiles -  
Index**





Chetco Bar Fire  
OR-RSF-000326

Division Map Tile  
Div R West



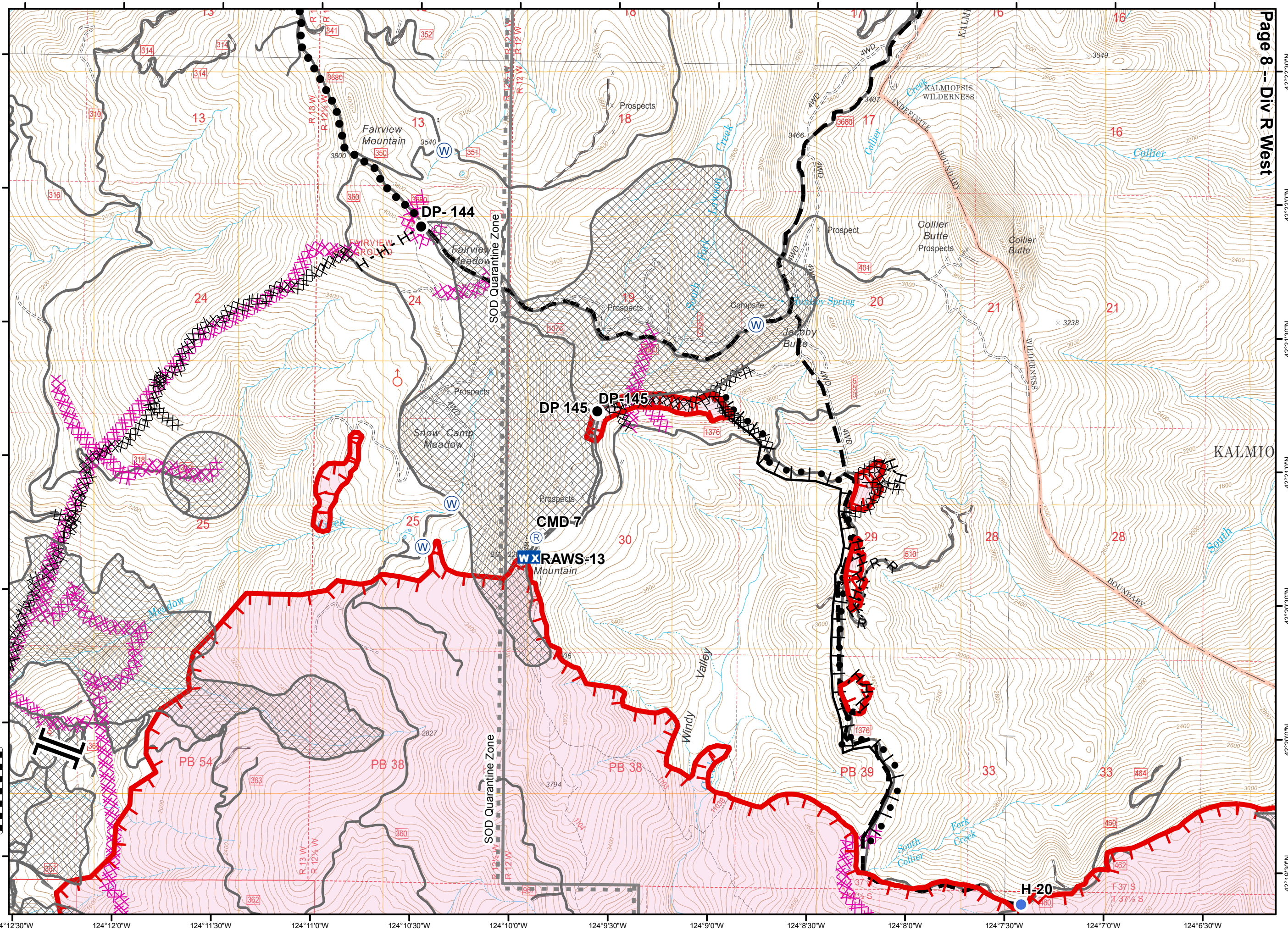
- Legend**
- Special\_Protection\_Areas
  - Completed Line
  - Completed Dozer Line
  - Completed Hand Line
  - Uncontrolled Fire Edge
  - R - Road as Completed Line
  - Completed Burnout
  - Proposed Dozer Line
  - Planned Fire Line
  - Planned Secondary Line
  - Biscuit Dozer Lines
  - Rock/Gravel
  - SOD\_Quarantine\_Area
  - Fire Perimeter
  - Drop Point
  - Helispot
  - Mobile Weather Unit
  - Repeater
  - Spot Fire
  - Water Source

No movement  
of wood from SOD  
quarantine area

Operational Period:  
9/12/2017

IR Perimeter  
9/10/2017 @ 2253 hrs  
184,267 acres

0 0.125 0.25 0.5 Miles





## Division Map Tile

### Div R East

Page 9 -- Div R East



Chetco Bar Fire  
OR-RSF-000326

Division Map Tile  
Div T



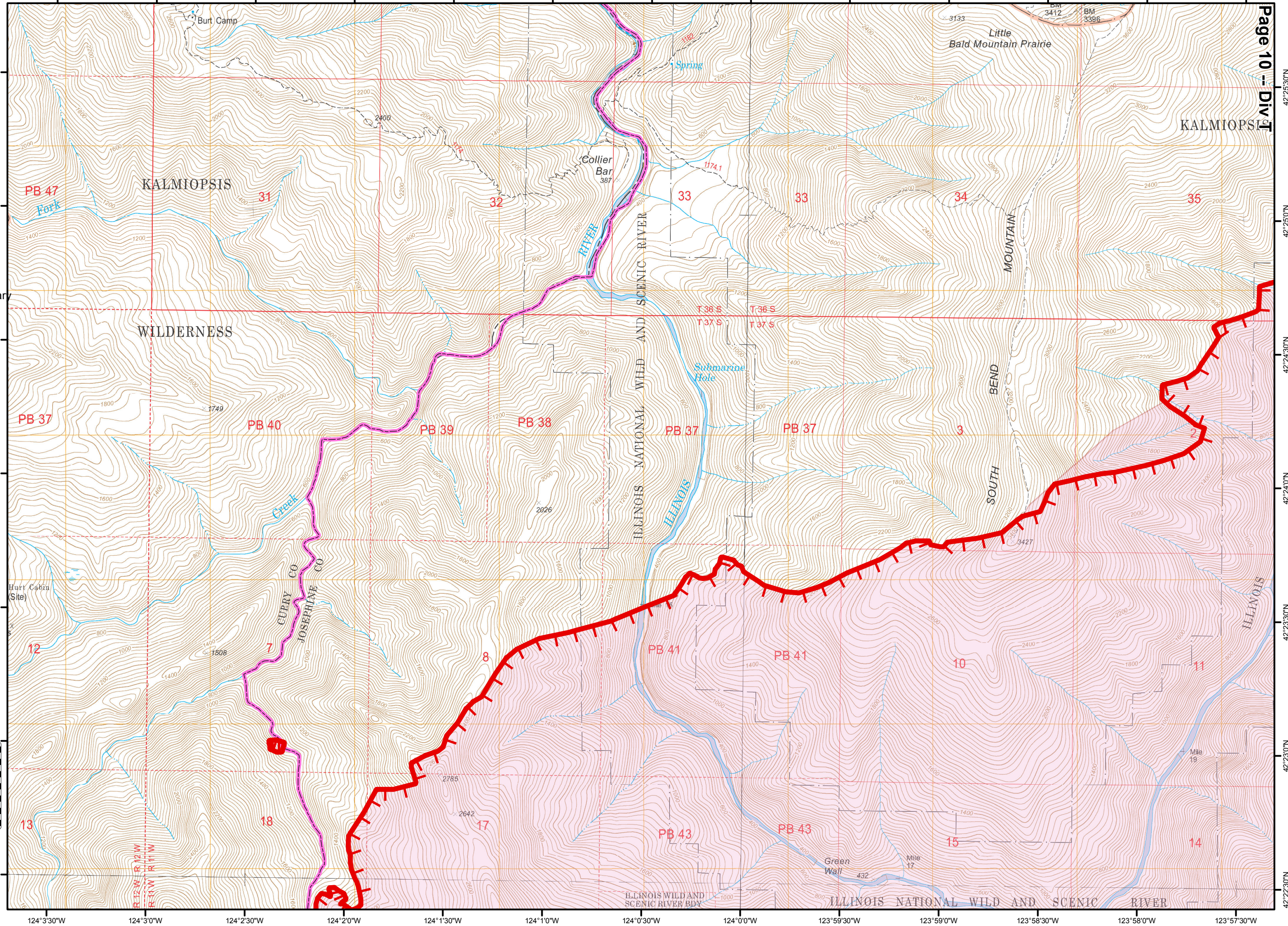
Legend

- Uncontrolled Fire Edge
- County Line / Zone Boundary
- Fire Perimeter

No movement  
of wood from SOD  
quarantine area

Operational Period: 9/12/2017  
IR Perimeter 9/10/2017 @ 2253 hrs  
184,267 acres

0 0.125 0.25 0.5 Miles





Chetco Bar Fire  
OR-RSF-000326

Division Map Tile

Div U



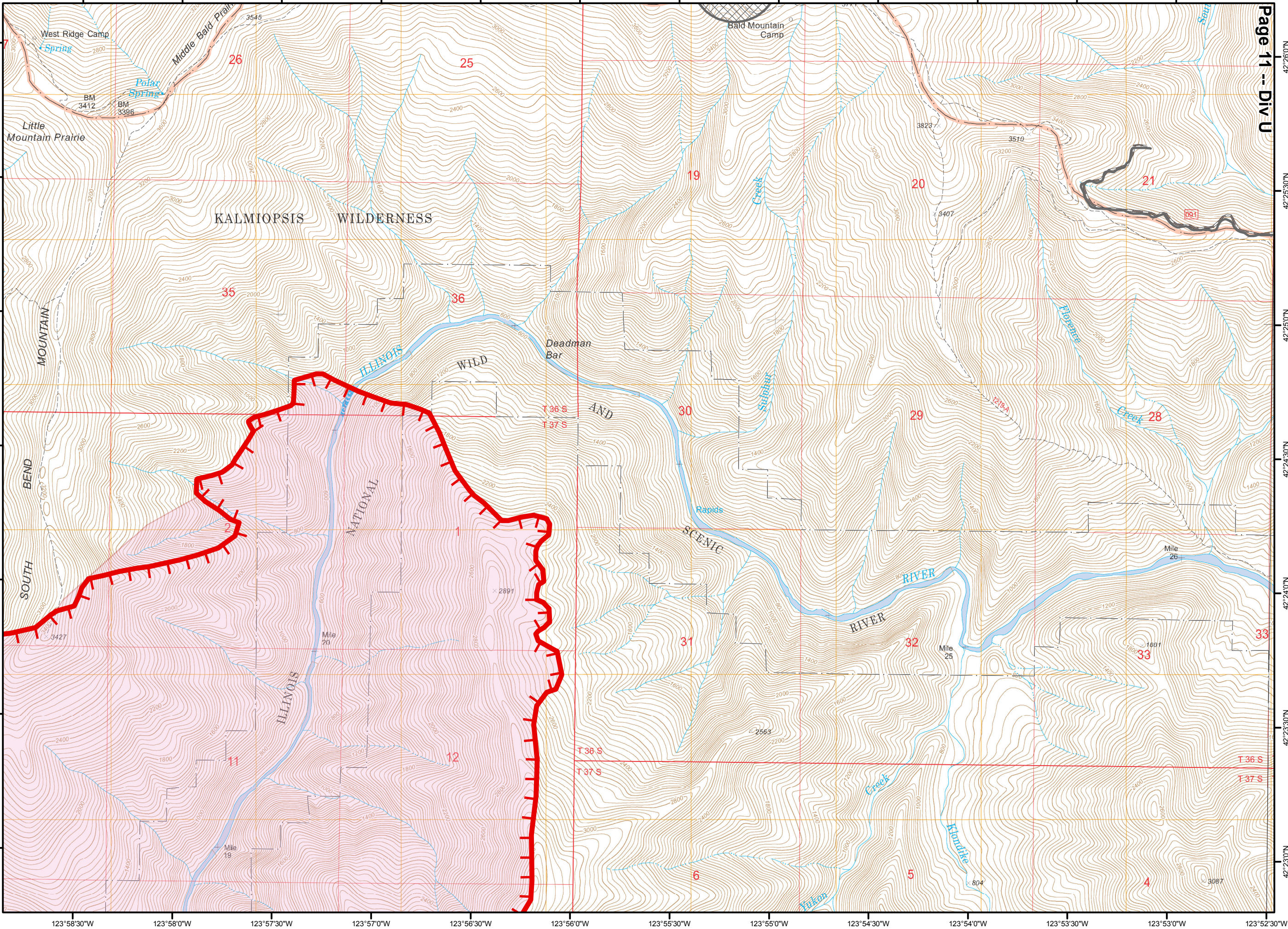
- Legend
- Special\_Protection\_Areas
  - Uncontrolled Fire Edge
  - Fire Perimeter

No movement  
of wood from SOD  
quarantine area

Operational Period:  
9/12/2017

IR Perimeter  
9/10/2017 @ 2253 hrs  
184,267 acres

0 0.125 0.25 0.5 Miles





Chetco Bar Fire  
OR-RSF-000326

Division Map Tile  
Div U North 1



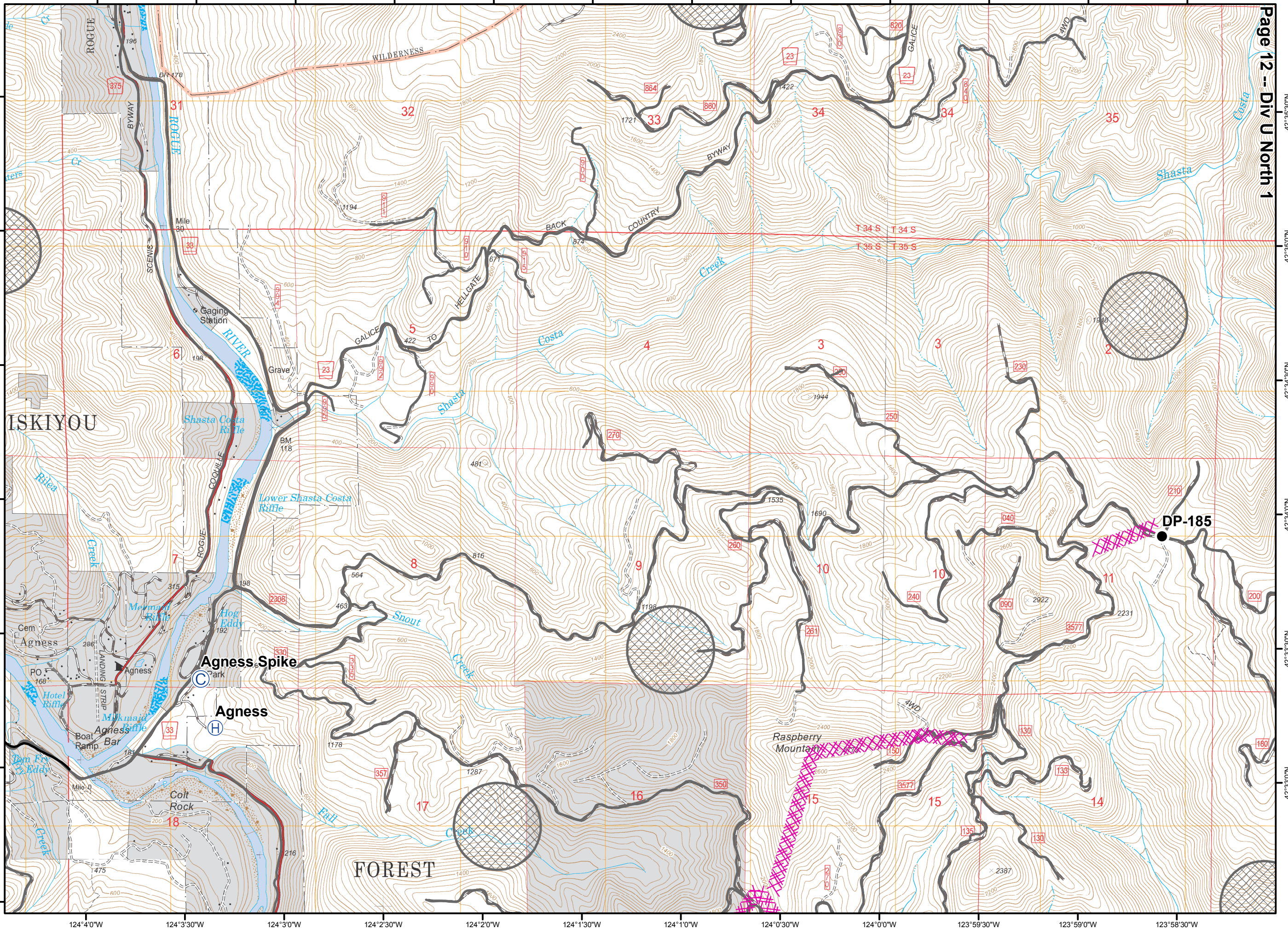
- Legend**
- Special\_Protection\_Areas
  - Biscuit Dozer Lines
  - Paved
  - Single Lane
  - Camp
  - Drop Point
  - Helibase

No movement  
of wood from SOD  
quarantine area

Operational Period:  
9/12/2017

IR Perimeter  
9/10/2017 @ 2253 hrs  
184,267 acres

0 0.125 0.25 0.5 Miles





## Division Map Tile

### Div U North 2



 Special\_Protection\_Areas



Biscuit Dozer Lines

- Drop Point

DP-185

No movement  
of wood from SOD  
quarantine area

Operational Period:	IR Perimeter
9/12/2017	9/10/2017 @ 2253 hrs
	184,267 acres

0      0.125    0.25                      0.5 Miles

Page 14 of 21

