

Chetco Bar Fire
OR-RSF-000326

Division Map Tile
Div J



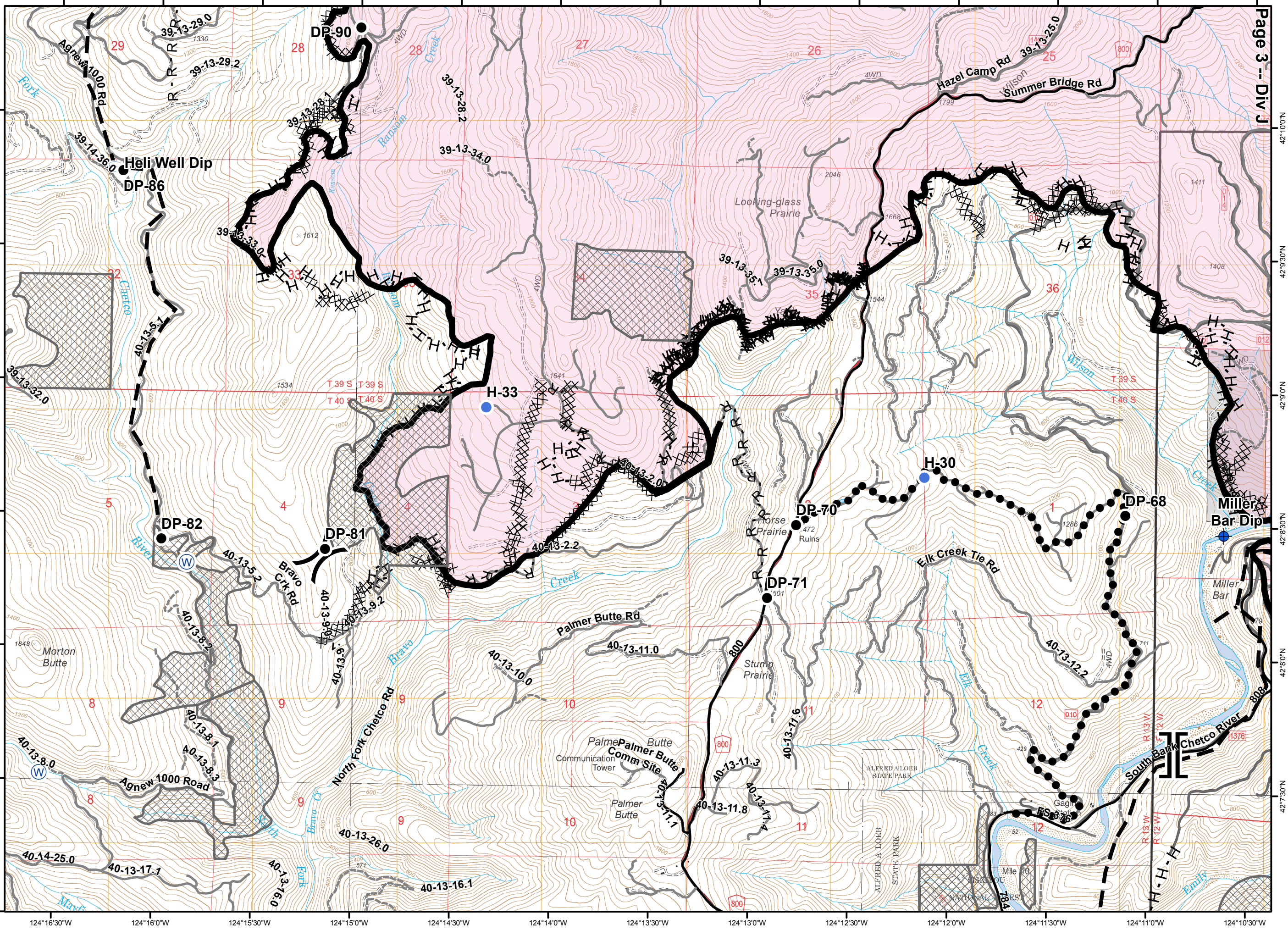
- Legend**
- Special_Protection_Areas
 - Completed Line
 - Completed Dozer Line
 - Completed Hand Line
 - Road as Completed Line
 - Planned Fire Line
 - Planned Secondary Line
 - Paved
 - Rock/Gravel
 - Single Lane
 - SOD_Quarantine_Area
 - Fire Perimeter
 - Dip Site
 - Drop Point
 - Helispot
 - Water Source
 - Water Tank
 - Division Break
 - Branch Break

No movement
of wood from SOD
quarantine area

Operational Period:
9/12/2017

IR Perimeter
9/10/2017 @ 2253 hrs
184,267 acres

0 0.125 0.25 0.5 Miles



Chetco Bar Fire
OR-RSF-000326

Division Map Tile
Div K



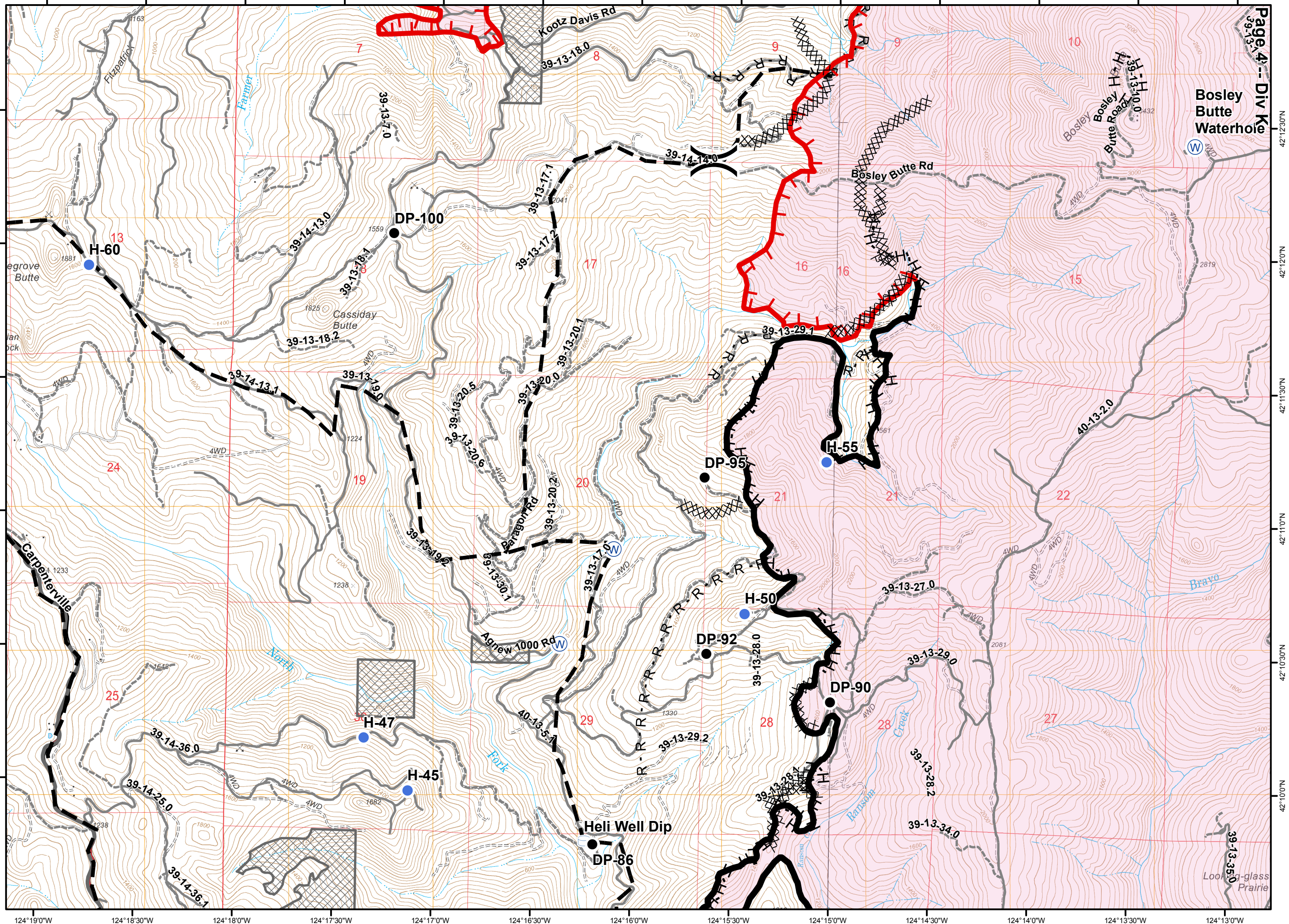
- Legend**
- Special_Protection_Areas
 - Completed Line
 - Completed Dozer Line
 - H - Completed Hand Line
 - Uncontrolled Fire Edge
 - R - Road as Completed Line
 - Planned Fire Line
 - Oregon Coast Hwy
 - Paved
 - Rock/Gravel
 - Single Lane
 - SOD_Quarantine_Area
 - Fire Perimeter
 - Drop Point
 - Helispot
 - Water Source
 - Water Tank
 - Division Break

No movement
of wood from SOD
quarantine area

Operational Period:
9/12/2017

IR Perimeter
9/10/2017 @ 2253 hrs
184,267 acres

0 0.125 0.25 0.5 Miles



) Division Break

Chetco Bar Fire
OR-RSF-000326

Division Map Tile
Div M North



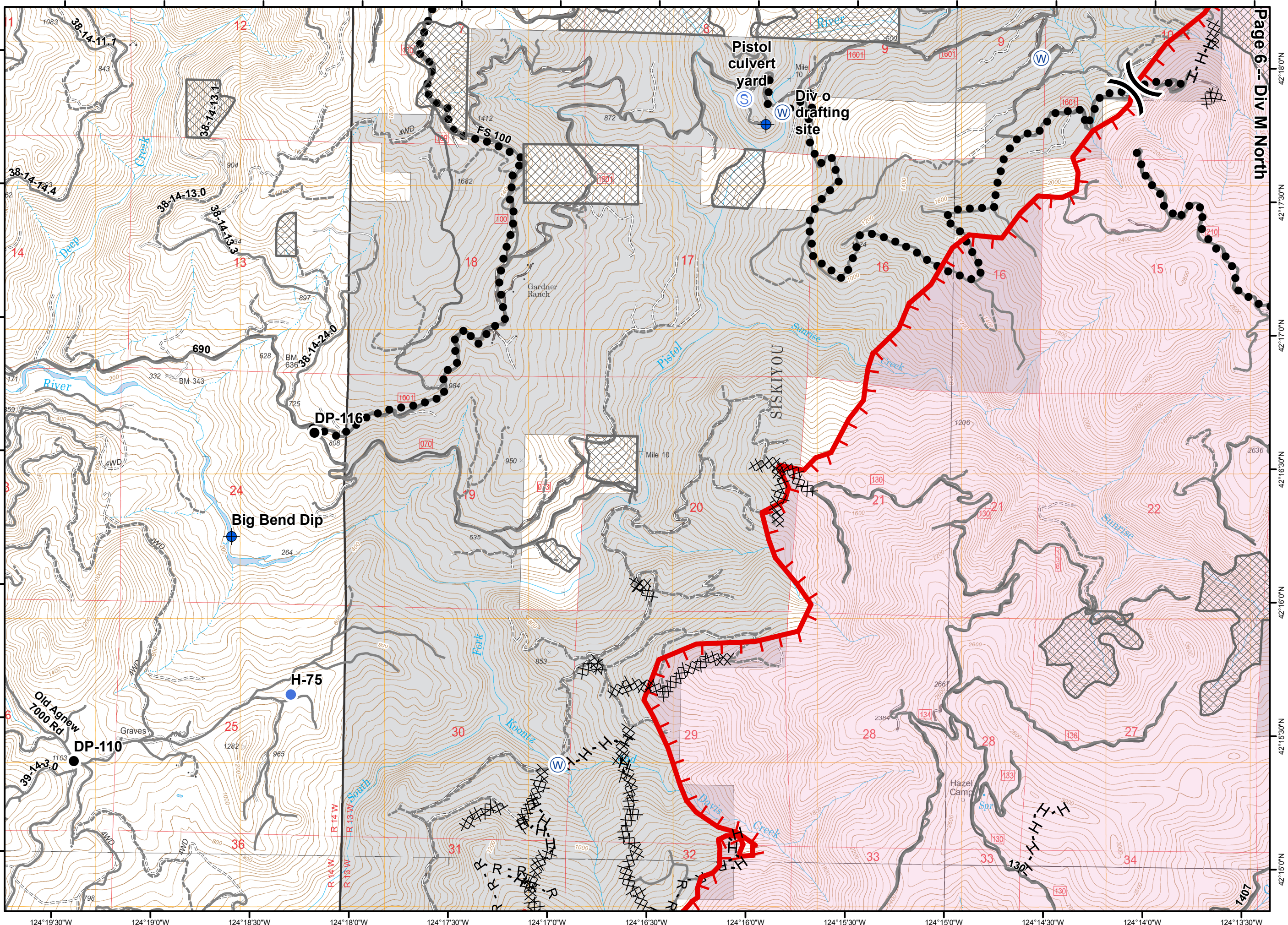
- Legend**
- Special_Protection_Areas
 - Completed Dozer Line
 - H - Completed Hand Line
 - Uncontrolled Fire Edge
 - R - Road as Completed Line
 - Planned Secondary Line
 - Rock/Gravel
 - Single Lane
 - SOD_Quarantine_Area
 - Fire Perimeter
 - Dip Site
 - Drop Point
 - Helispot
 - Staging Area
 - Water Source
 - Division Break

No movement
of wood from SOD
quarantine area

Operational Period:
9/12/2017

IR Perimeter
9/10/2017 @ 2253 hrs
184,267 acres

0 0.125 0.25 0.5 Miles



Chetco Bar Fire
OR-RSF-000326

Division Map Tile
Div O



- Legend**
- Special_Protection_Areas
 - Completed Dozer Line
 - H - Completed Hand Line
 - Uncontrolled Fire Edge
 - Proposed Dozer Line
 - Planned Secondary Line
 - Biscuit Dozer Lines
 - Rock/Gravel
 - Single Lane
 - SOD_Quarantine_Area
 - Fire Perimeter
 - Dip Site
 - Staging Area
 - Water Source
 - Division Break
 - Branch Break

No movement
of wood from SOD
quarantine area

Operational Period: 9/12/2017
IR Perimeter 9/10/2017 @ 2253 hrs
184,267 acres

0 0.125 0.25 0.5 Miles

