







- 


 Camp
- 


 Closure
- 


 Drop Point
- 


 Fire Location
- 


 Fire Origin
- 


 Helibase
- 


 Repeater
- 


 Water Source
- 


 Division Break
- 


 Zone Break
- 


 Uncontrolled Fire Edge
- 


 Completed Dozer Line
- 


 Road as Completed Line
- 


 Proposed Dozer Line
- 


 Planned Fire Line
- 


 Planned Secondary Line
- 


 Biscuit Dozer Lines
- 


 Forest Service Roads
- 

 IA Area
- 


 BLM Roads
- 

 countyBoundaries
- 


 Fire
- 

 Botanical Areas
- 

 Research Natural Areas
- Avoidance Areas**



 avoidance not necessary



 avoid

