

Chetco Bar Fire




OR-RSF-000326

Operations IR Map

9/4/2017

142,857 acres

IR Perimeter 9/1/2017 @ 2340 hrs



 Camp	 Lookout	 Water Tank	 Completed Line	 Proposed Dozer Line	 Botanical Areas	 Highways	 Waterbody
 Dip Site	 Mobile Weather Unit	 Other	 Completed Dozer Line	 Planned Fire Line	 Redwood Forest	 Rivers	
 Drop Point	 Pump		 Planned Secondary Line	 Completed Line	 Research Natural Areas		
 Fire Origin	 Repeater	 Division Break	 Road as Completed Line	 Uncontrolled Fire Edge	 CA Roads		
 Helibase	 Retardant/Mud Pit	 Branch Break	 Completed Line	 Paved	 Gravel/Rock		
 Helispot	 Staging Area		 Single Lane Gravel	 Forest Service Roads			
 Incident Command Post	 Water Source						

IR Data

Legend

- DRTI_20170904_1313
- DRTI_Growth