


Chetco Bar Fire



OR-RSF-000326


PIO Evacuation Map


9/3/2017


142,857 acres
IR Perimeter 9/1/2017 @ 2340 hrs









-  Completed Line


 Uncontrolled Fire Edge



 Forest Closure



 Wildfire Daily Fire Perimeter


 Paved


 Gravel/Rock
-  Forest Service Roads


 BLM Roads

 Highways
-  Rivers

 Waterbody
-  Forest Closure

 Level 1 Evacuation Area

 Level 2 Evacuation Area

 Level 3 Evacuation Area