



Chetco Bar Fire


OR-RSF-000326

Evacuation Map


9/3/2017


142,857 acres
IR Perimeter 9/1/2017 @ 2340 hrs

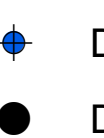




-  Division Break

 Branch Break

 Forest Closure

 Camp
-  Dip Site

 Drop Point

 Fire Origin

 Helibase

 Helispot

 Incident Command Post
-  Mobile Weather Unit

 Repeater

 Staging Area

 Water Source

 Water Tank

 Other
-  Completed Line

 Planned Fire Line

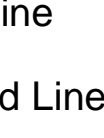
 Completed Dozer Line

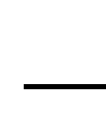
 Planned Secondary Line

 Aerial Retardant Drop

 Escape Route

 Proposed Dozer Line

 Other
-  Completed Line

 Uncontrolled Fire Edge

 Wildfire Daily Fire Perimeter

 Paved

 Gravel/Rock

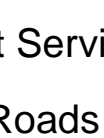
 Forest Service Roads

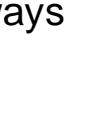
 BLM Roads

 Highways

 Rivers

 Waterbody

 Forest Closure

 Level 1 Evacuation Area

 Level 2 Evacuation Area

 Level 3 Evacuation Area