




Feature	Label	Latitude	Longitude
Airport	Brookings Airport	42° 4.500'	124° 17.400'
Camp	Crew/Overhead Sleeping	42° 2.332'	124° 14.879'
Camp	Fire Marshall	42° 3.449'	124° 16.779'
Camp	Main Camp	42° 2.697'	124° 16.057'
Checkpoint	Mineral Checkpoint	42° 18.603'	124° 7.962'
Checkpoint	Truck Checkpoint	42° 17.890'	123° 56.107'
Checkpoint	Vulcan Checkpoint	42° 11.910'	123° 59.900'
Dip Site	Big Bend Dip	42° 16.190'	124° 18.600'
Dip Site	Hell Well Dip	42° 9.769'	124° 16.232'
Dip Site	Miller Bar Dip	42° 8.470'	124° 10.630'
Drop Point	DP-144	42° 21.876'	124° 10.467'
Drop Point	DP-50	42° 11.176'	124° 7.897'
Drop Point	DP-300	42° 12.060'	124° 17.232'
Drop Point	DP-305	42° 14.559'	124° 12.688'
Drop Point	DP-306	42° 16.075'	124° 12.225'
Drop Point	DP-307	42° 16.852'	124° 12.509'
Drop Point	DP-308	42° 17.470'	124° 9.466'
Drop Point	DP-11	42° 14.697'	124° 5.137'
Drop Point	DP-130	42° 15.139'	124° 19.397'
Drop Point	DP-12	42° 14.987'	124° 2.394'
Drop Point	DP-124	42° 19.176'	124° 17.838'
Drop Point	DP-125	42° 21.982'	124° 16.727'
Drop Point	DP-13	42° 21.470'	124° 2.731'
Drop Point	DP-134	42° 23.472'	124° 15.899'
Drop Point	DP-14	42° 11.077'	124° 2.269'
Drop Point	DP-140	42° 24.192'	124° 12.289'
Drop Point	DP-141	42° 23.813'	124° 11.555'
Drop Point	DP-15	42° 10.913'	124° 0.586'
Drop Point	DP-16	42° 15.937'	124° 4.503'
Drop Point	DP-17	42° 13.363'	124° 6.723'
Drop Point	DP-18	42° 5.277'	124° 11.590'
Drop Point	DP-2	42° 0.861'	124° 12.032'
Drop Point	DP-3	42° 2.206'	124° 1.321'
Drop Point	DP-30	42° 1.635'	124° 6.888'
Drop Point	DP-31	42° 2.079'	124° 4.023'
Drop Point	DP-37	42° 4.875'	124° 9.543'
Drop Point	DP-38	42° 4.395'	124° 9.584'
Drop Point	DP-39	42° 3.885'	124° 10.012'
Drop Point	DP-4	42° 3.858'	124° 1.522'
Drop Point	DP-40	42° 2.093'	124° 9.933'
Drop Point	DP-46	42° 6.256'	124° 1.172'
Drop Point	DP-50	42° 5.999'	124° 10.942'
Drop Point	DP-6	42° 6.307'	124° 4.157'
Drop Point	DP-68	42° 8.441'	124° 11.127'
Drop Point	DP-7	42° 6.991'	124° 2.280'
Drop Point	DP-70	42° 8.497'	124° 12.781'
Drop Point	DP-71	42° 8.215'	124° 13.822'
Drop Point	DP-72	42° 5.330'	124° 17.934'
Drop Point	DP-8	42° 8.525'	124° 4.531'
Drop Point	DP-8	42° 7.085'	124° 17.709'
Drop Point	DP-81	42° 8.375'	124° 15.147'
Drop Point	DP-82	42° 8.404'	124° 15.971'
Drop Point	DP-86	42° 9.787'	124° 16.186'
Drop Point	DP-90	42° 10.326'	124° 15.082'
Drop Point	DP-92	42° 10.507'	124° 15.629'
Drop Point	DP-95	42° 11.162'	124° 15.657'
Fire Origin	7-12-17, 1421	42° 17.792'	123° 57.211'
Helibase	Agness	42° 32.000'	124° 4.000'
Helibase	Gold Beach	42° 25.100'	124° 25.140'
Helibase	Illinois Valley Helibase	42° 6.200'	123° 40.900'
Helispot	H-10	42° 16.603'	124° 5.071'
Helispot	H-11	42° 17.160'	124° 6.311'
Helispot	H-12	42° 17.830'	124° 7.831'
Helispot	H-13	42° 18.600'	124° 7.951'
Helispot	H-14	42° 14.631'	124° 6.561'
Helispot	H-2	42° 19.080'	123° 56.883'
Helispot	H-3	42° 19.010'	123° 55.351'
Helispot	H-30	42° 9.181'	124° 11.947'
Helispot	H-4	42° 13.890'	124° 5.847'
Helispot	H-40	42° 8.843'	124° 18.122'
Helispot	H-45	42° 9.971'	124° 17.124'
Helispot	H-47	42° 10.169'	124° 17.350'
Helispot	H-5	42° 11.545'	124° 2.738'
Helispot	H-50	42° 10.053'	124° 15.439'
Helispot	H-55	42° 11.226'	124° 15.038'
Helispot	H-6	42° 11.041'	124° 18.768'
Helispot	H-67	42° 13.487'	124° 16.567'
Helispot	H-7	42° 20.307'	124° 15.094'
Helispot	H-70	42° 14.246'	124° 15.594'
Helispot	H-75	42° 15.402'	124° 18.308'
Helispot	H-8	42° 14.570'	124° 5.531'
Helispot	H-9	42° 16.170'	124° 4.971'
Helispot	H-9	42° 24.063'	124° 11.828'
Incident Command Post	IOC	42° 3.298'	124° 17.239'
Incident Command Post	ICP	42° 3.017'	124° 15.724'
Repeater	CMD 10	42° 13.918'	124° 20.738'
Repeater	CMD 7	42° 20.735'	124° 9.865'
Repeater	CMD 8	42° 6.177'	124° 9.105'
Repeater	CMD 9	42° 7.349'	124° 17.998'
Retardant/Mud Pit		42° 21.169'	124° 22.402'
Spot Fire		42° 19.130'	124° 8.792'
Spot Fire		42° 18.959'	124° 8.820'
Water Source	Boley Butte Waterhole	42° 12.427'	124° 13.203'
Water Source		42° 10.899'	124° 16.103'
Water Source		42° 20.679'	124° 10.457'
Water Source		42° 20.842'	124° 10.313'
Water Source		42° 13.711'	124° 15.034'
Water Source		42° 7.526'	124° 16.569'
Water Source		42° 13.176'	124° 16.003'
Water Source		42° 8.307'	124° 15.842'
Water Source		42° 10.531'	124° 16.369'



Chetco Bar Fire

OR-RSF-000326

Transportation Map

8/29/2017

117,669 acres
IR Perimeter 8/27/2017 @ 2333 hrs

0

1.25

2.5

5 Miles

