


High Cascades Cmplx


Blanket Creek

IAP Index

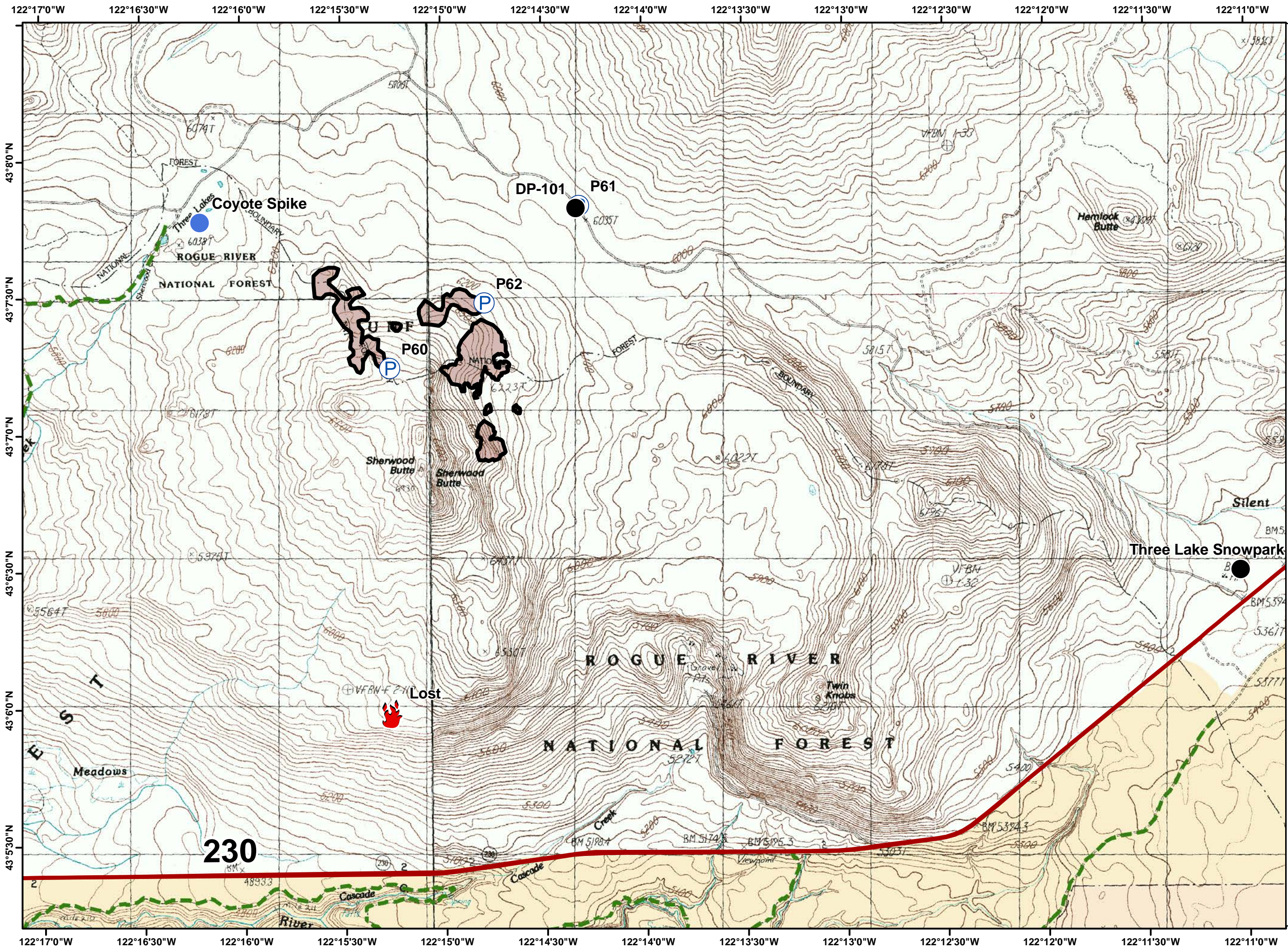
September 1, 2017



N



Index

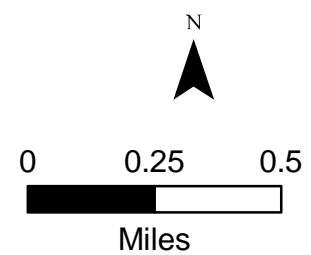


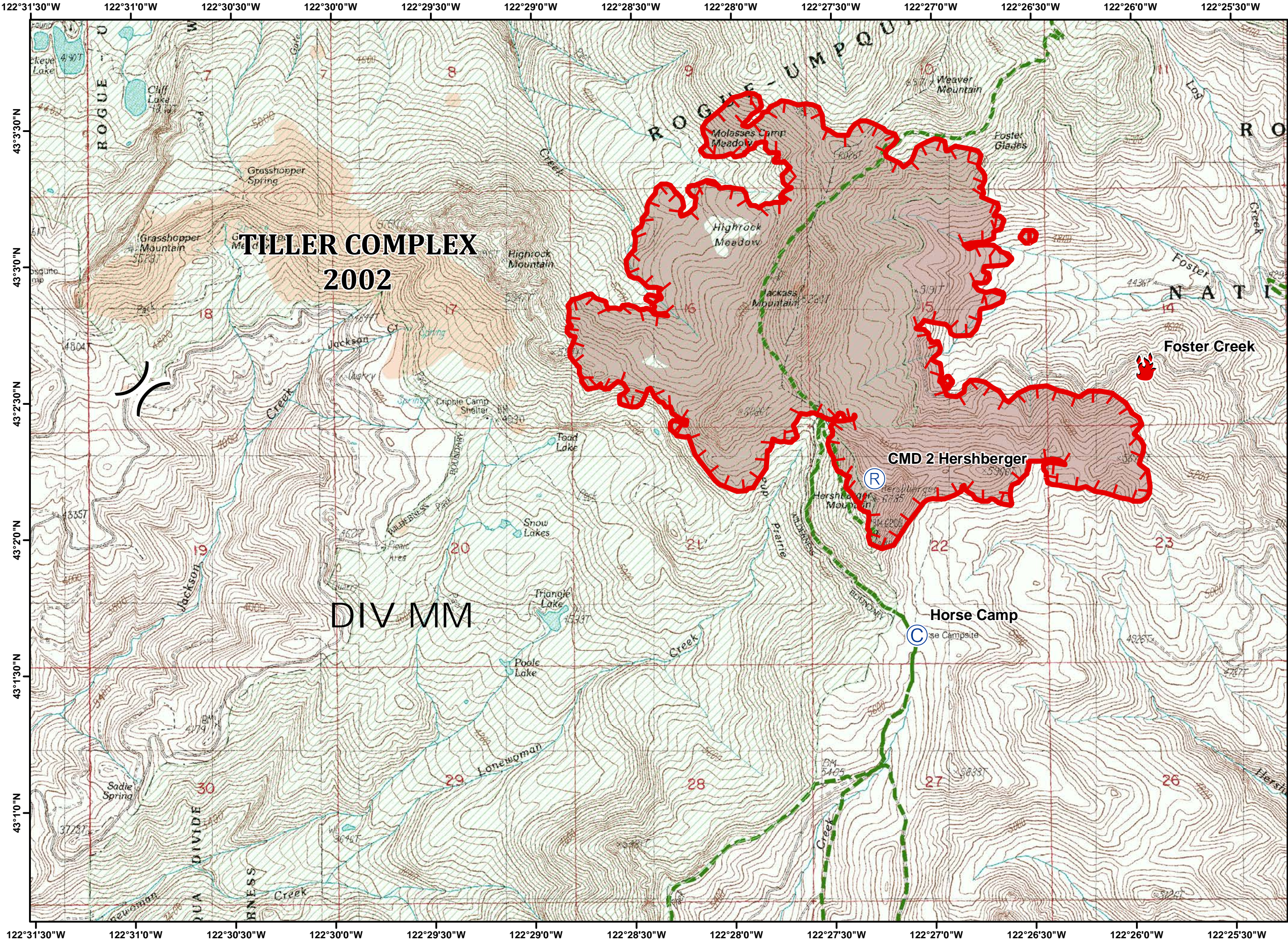
Sherwood
High Cascades Cplx
IAP

September 1, 2017



- highways
- Drop Point
- Fire Location
- Helispot
- Pump
- Completed Line
- Crater Lake National Park
- USFS
- Trails
- Fire Area
- Historic Fire Perimeters



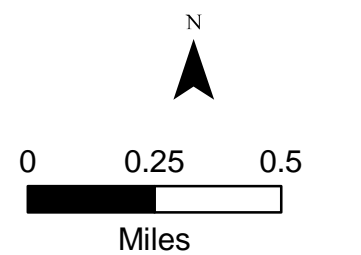


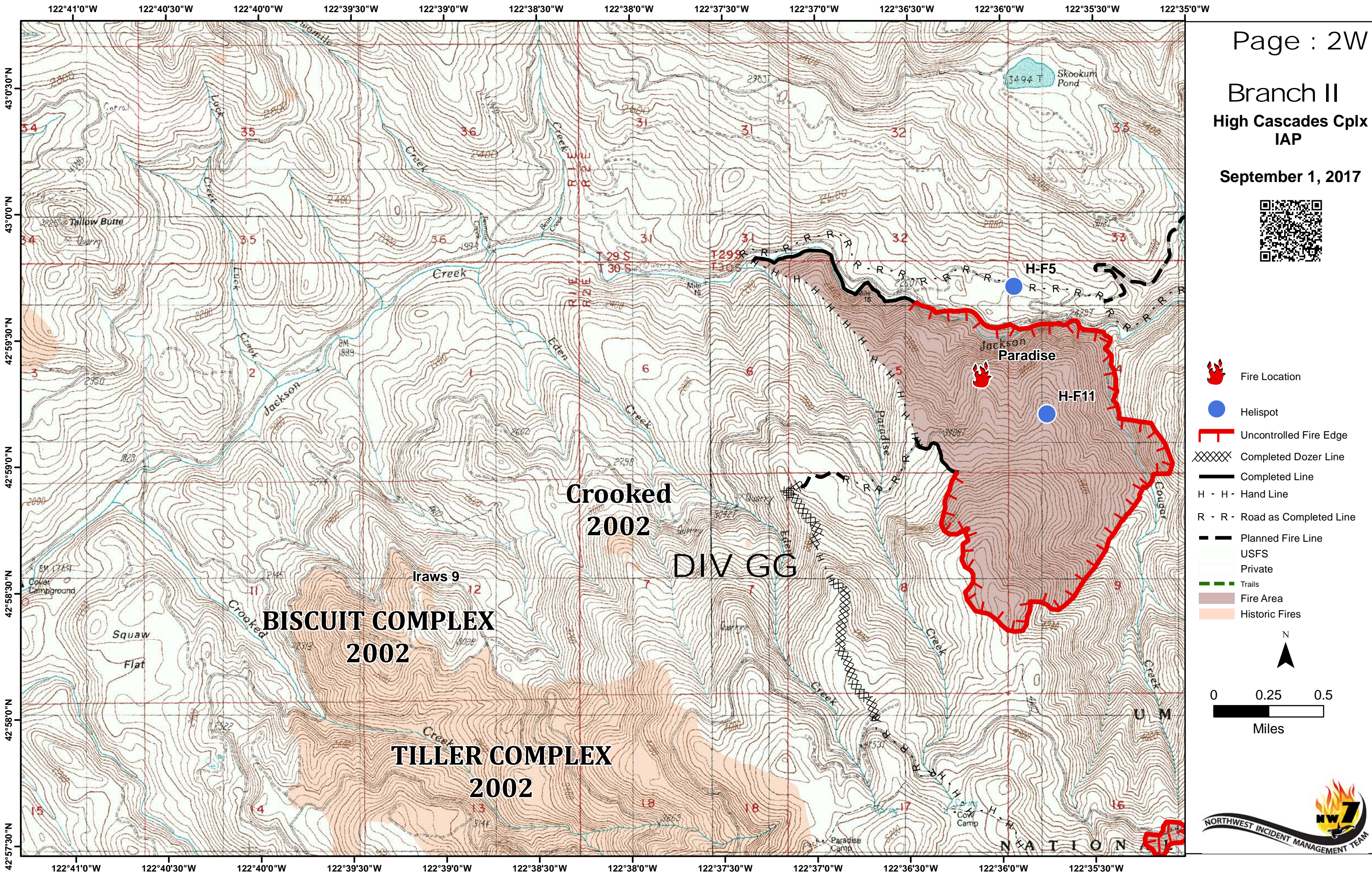
Branch II
High Cascades Cplx
IAP

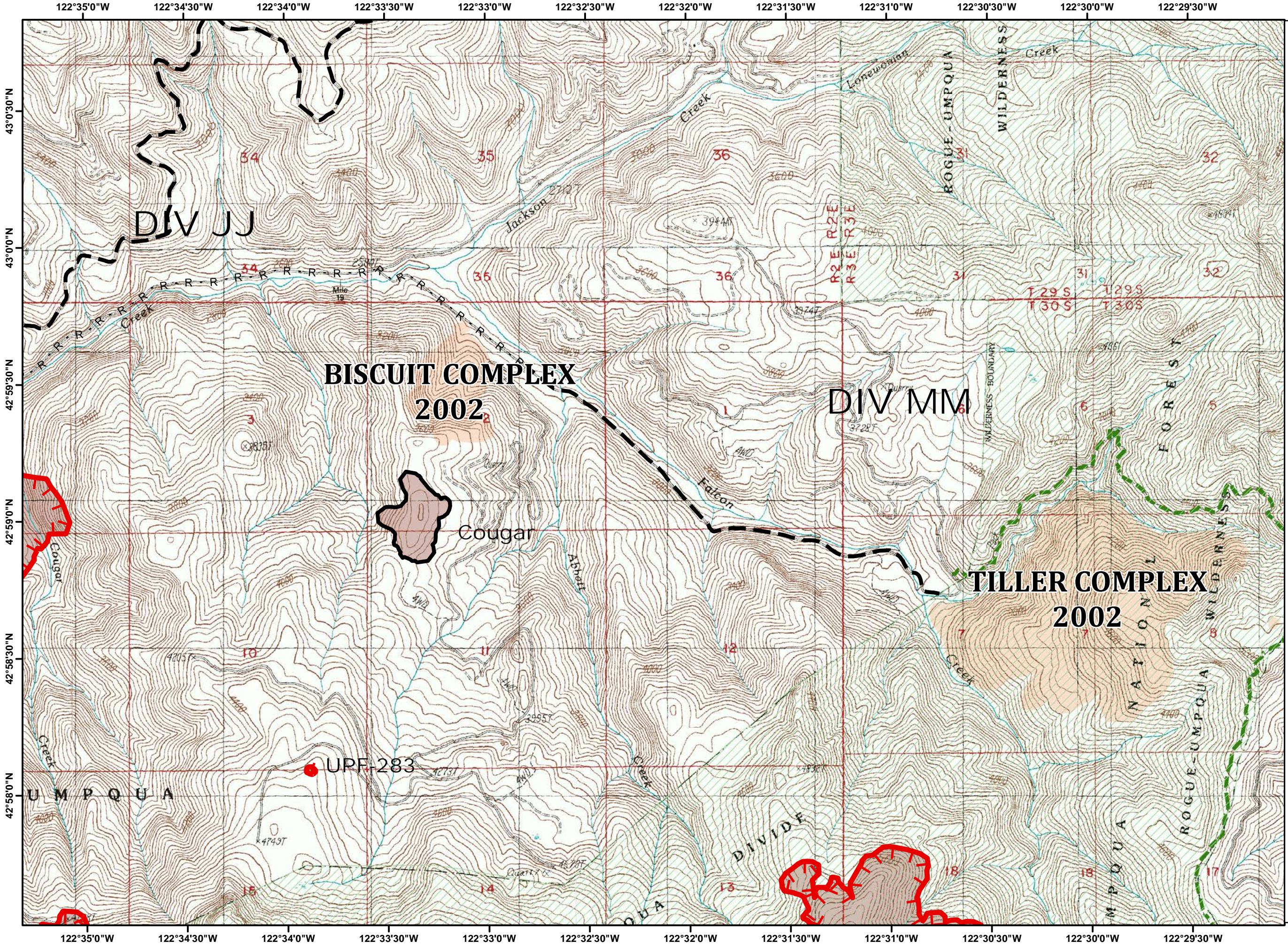
September 1, 2017



- Camp
- Fire Location
- Repeater
- Uncontrolled Fire Edge
- USFS
- Wilderness
- Trails
- Fire Area
- Historic Fires





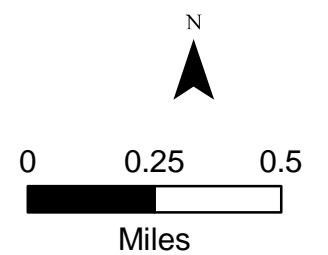


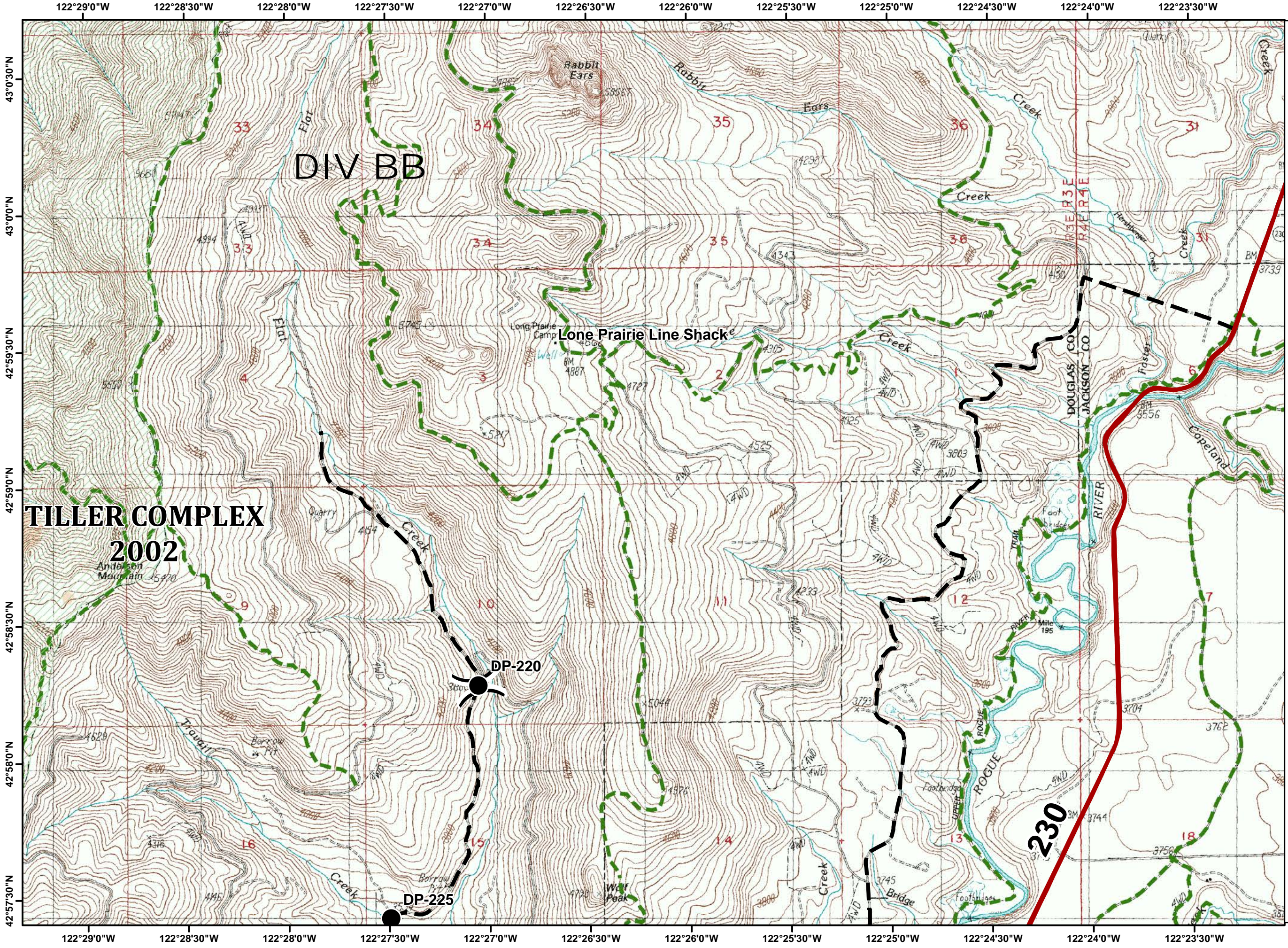
Branch II
High Cascades Cplx
IAP

September 1, 2017



- Uncontrolled Fire Edge
- Completed Line
- R - R - Road as Completed Line
- Planned Fire Line
- USFS
- Wilderness
- Trails
- Fire Area
- Historic Fires



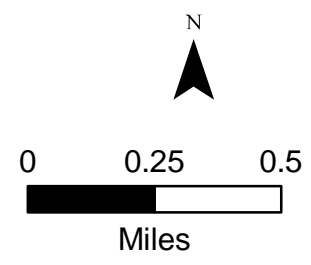


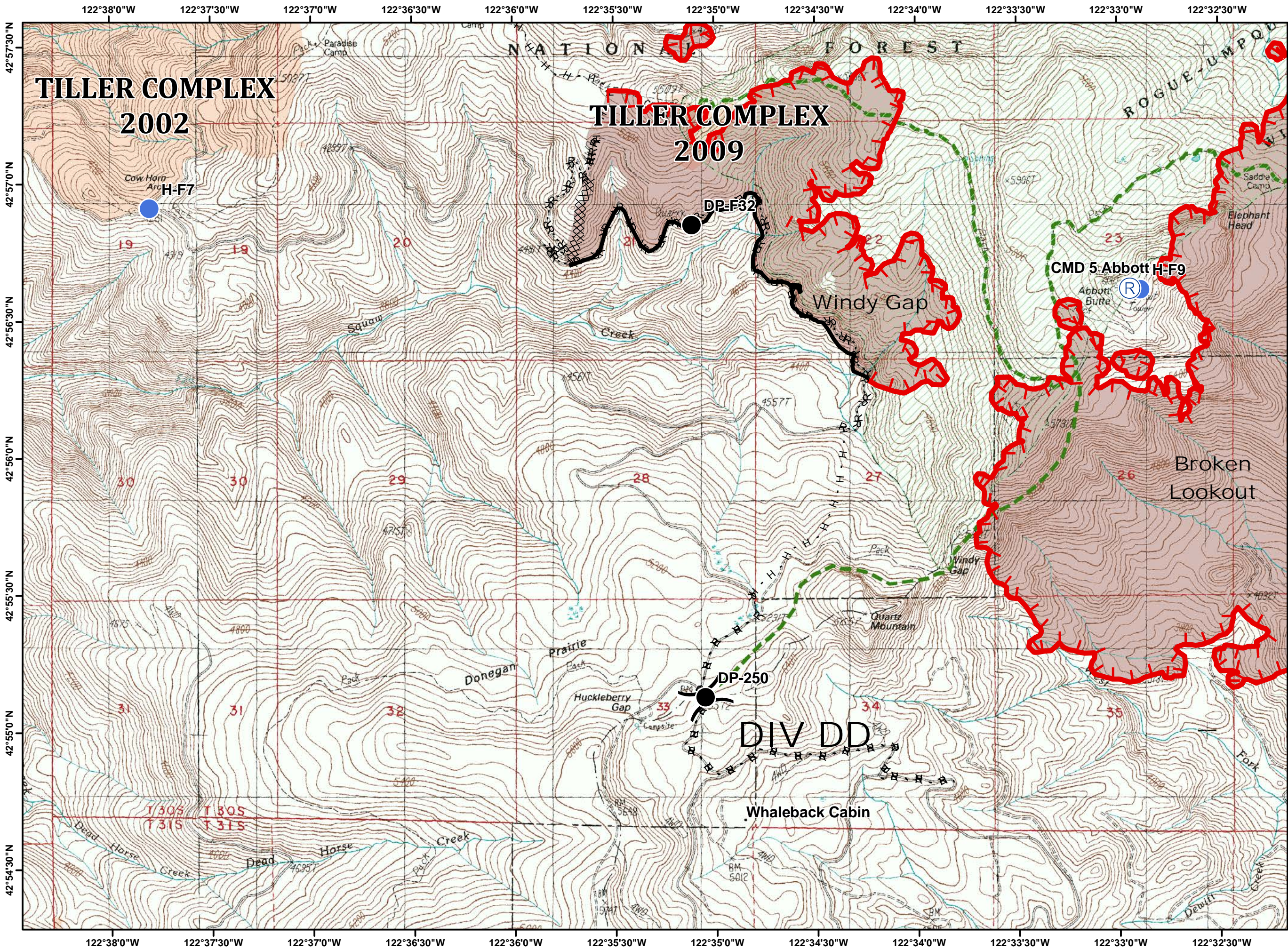
Branch II
High Cascades Cplx
IAP

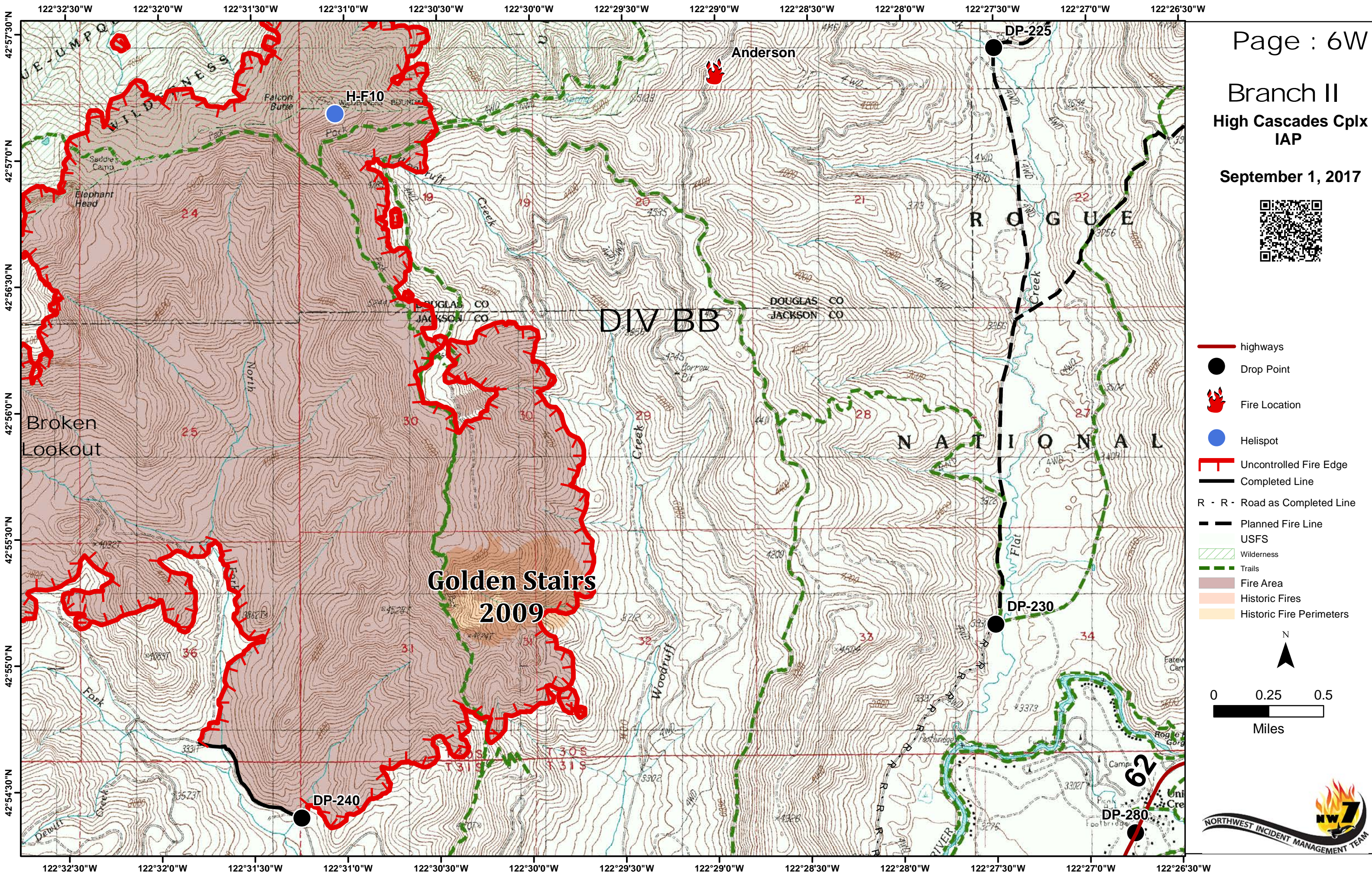
September 1, 2017

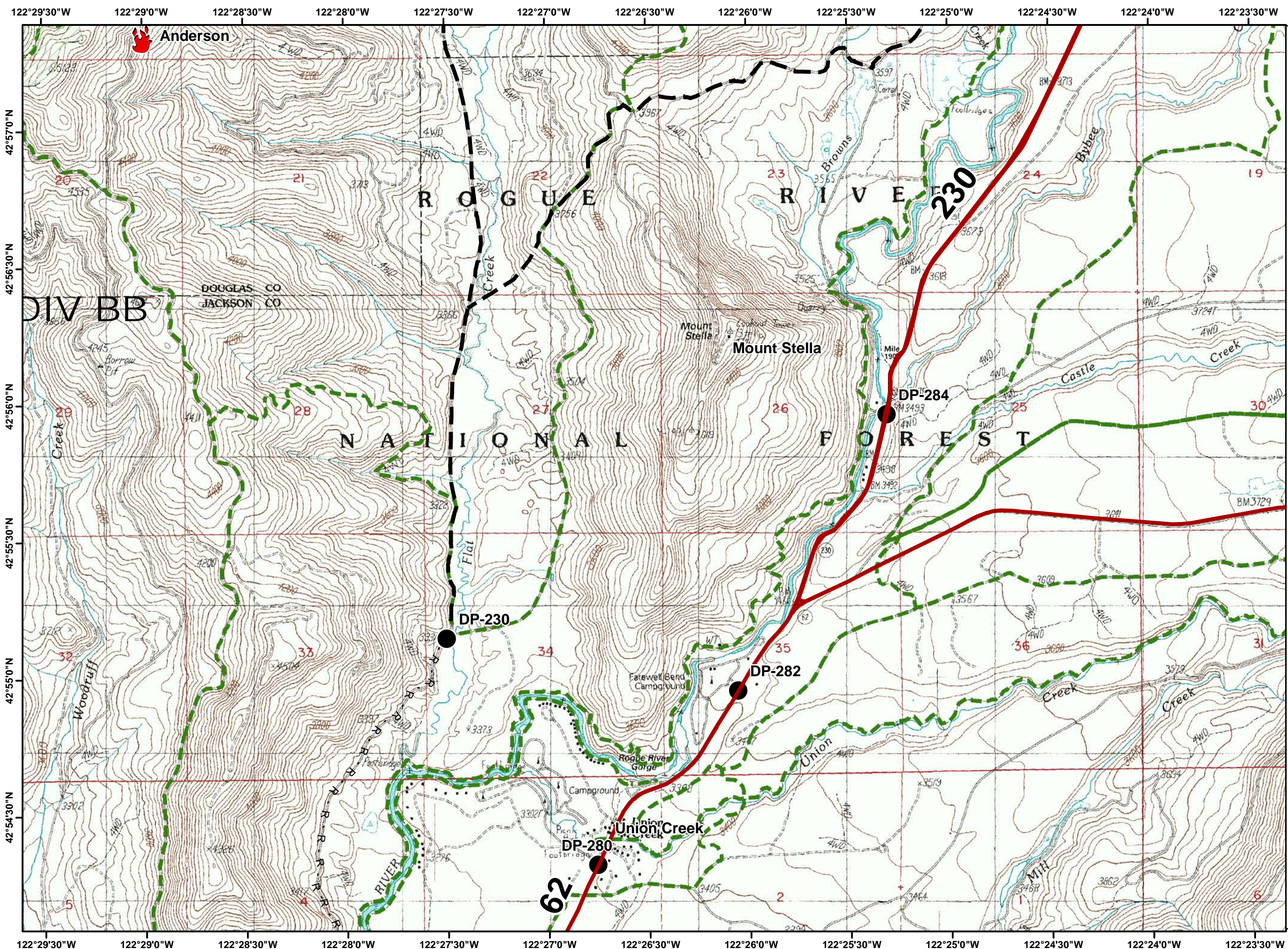


- highways
- Drop Point
- Planned Fire Line
- USFS
- Wilderness
- Trails
- Historic Fires










Branch II
High Cascades Cplx
IAP

September 1, 2017



- highways
- Drop Point
- Fire Location
- R - R - Road as Completed Line
- Planned Fire Line
- USFS
- Wilderness
- Trails



122°34'0"W 122°33'30"W 122°33'0"W 122°32'30"W 122°32'0"W 122°31'30"W 122°31'0"W 122°30'30"W 122°30'0"W 122°29'30"W 122°29'0"W 122°28'30"W 122°28'0"W

42°54'0"N

42°53'30"N

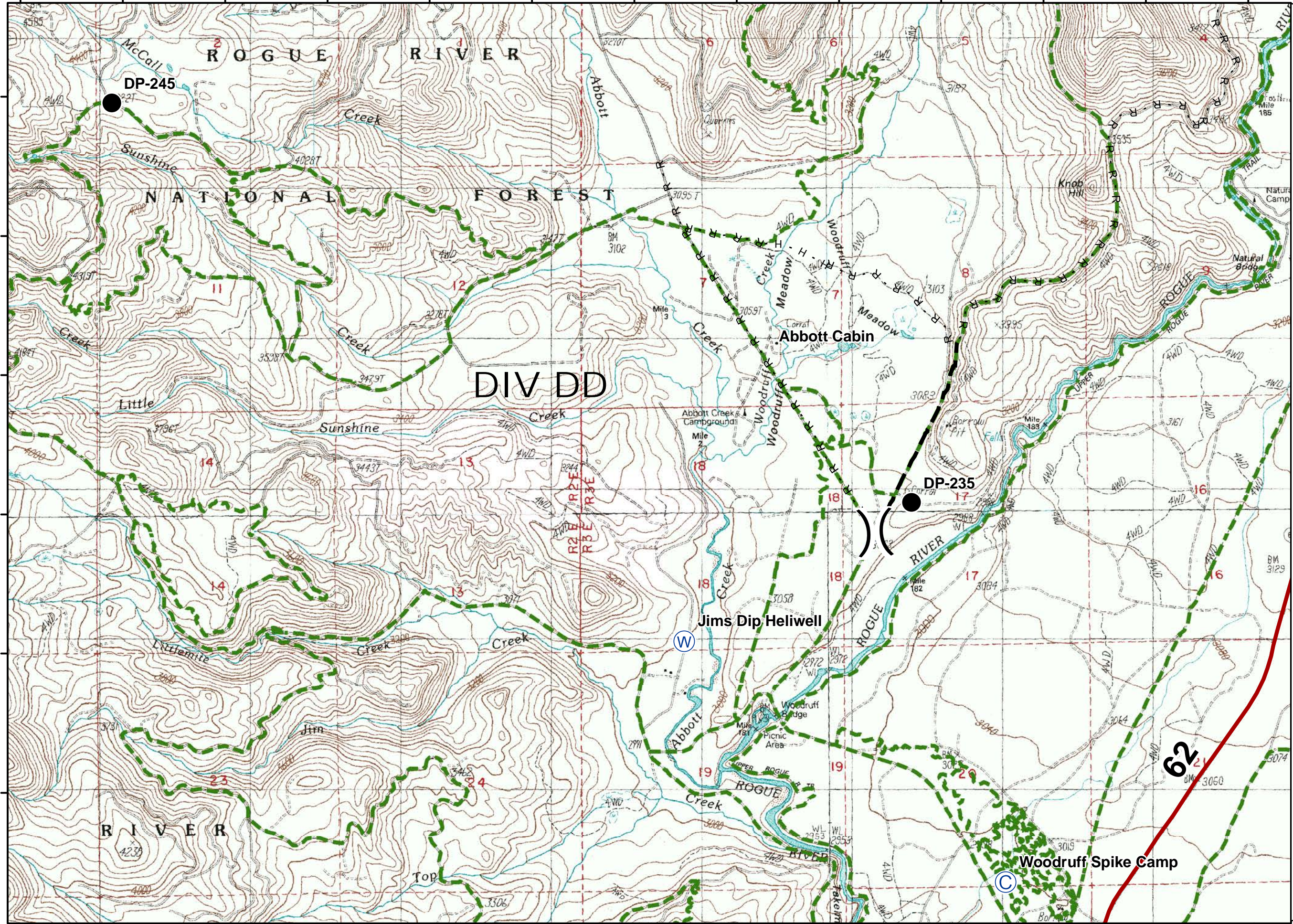
42°53'0"N

42°52'30"N

42°52'0"N

42°51'30"N

122°34'0"W 122°33'30"W 122°33'0"W 122°32'30"W 122°32'0"W 122°31'30"W 122°31'0"W 122°30'30"W 122°30'0"W 122°29'30"W 122°29'0"W 122°28'30"W 122°28'0"W



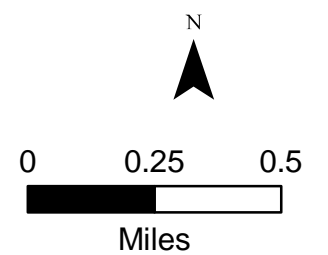
Page : 8W

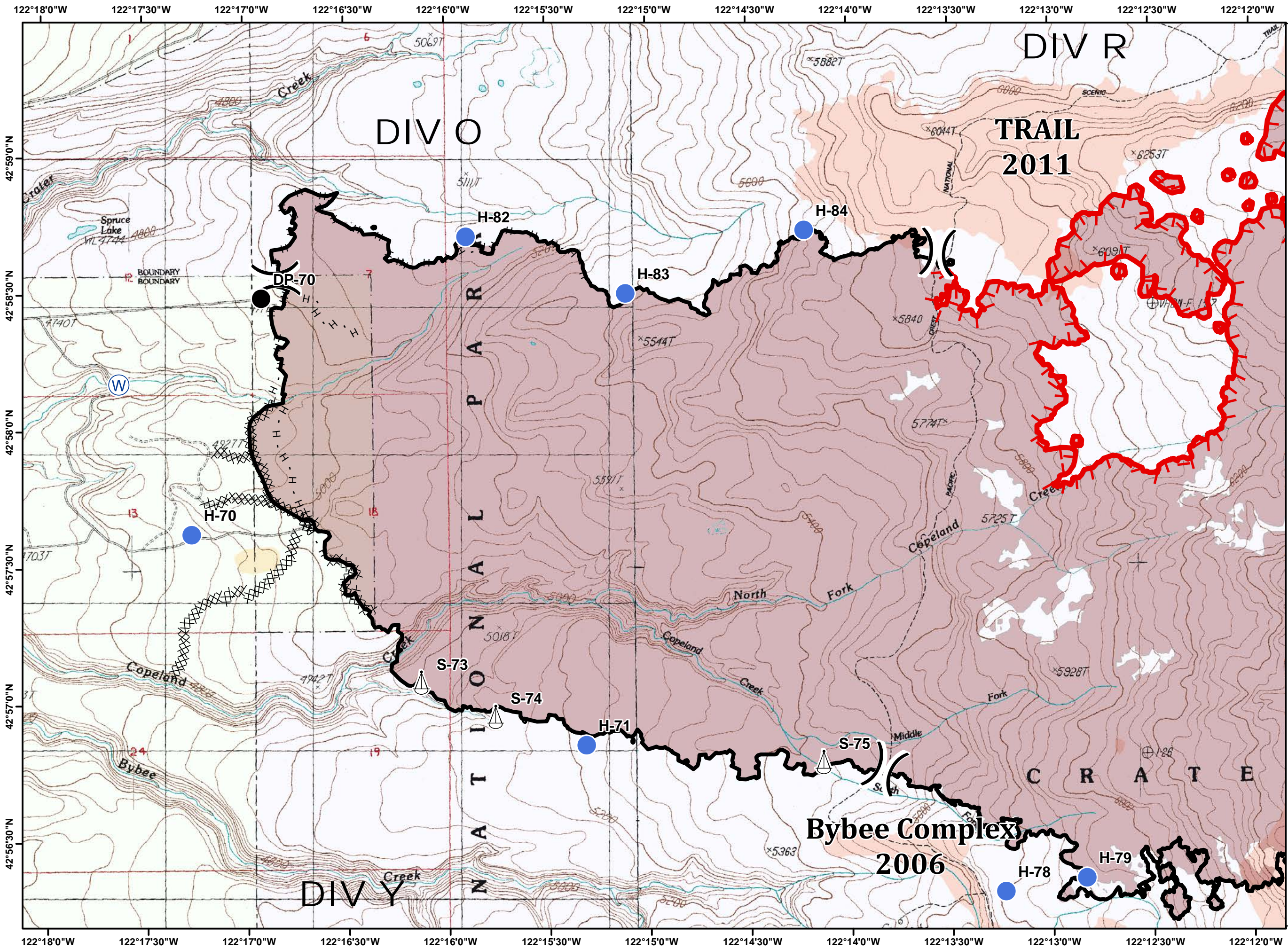
Branch II
High Cascades Cplx
IAP

September 1, 2017



- highways
- Camp
- Drop Point
- Water Source
- H - H - Hand Line
- R - R - Road as Completed Line
- Planned Fire Line
- USFS
- Private
- Trails



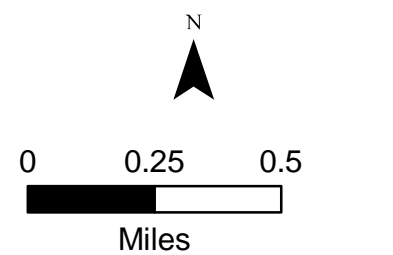


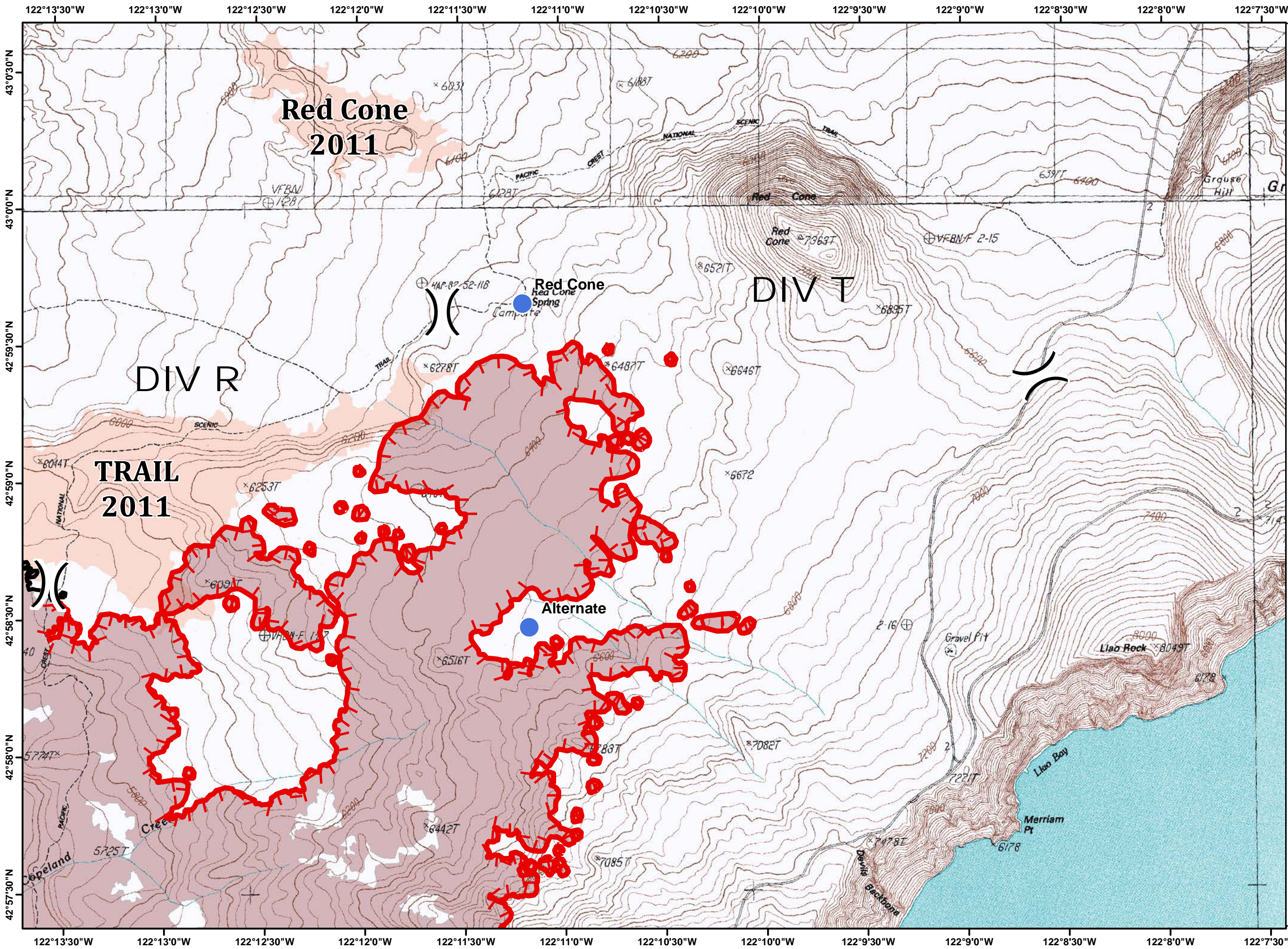
Spruce Lake
High Cascades Cplx
IAP

September 1, 2017



- Drop Point
- Helispot
- △ Sling Site
- Ⓜ Water Source
- └─┘ Uncontrolled Fire Edge
- XXXXX Completed Dozer Line
- Completed Line
- H - H - Hand Line
- Crater Lake National Park
- USFS
- Trails
- Fire Area
- Historic Fires
- Historic Fire Perimeters





Spruce Lake
High Cascades Cplx
IAP

September 1, 2017



- HeliSpot
- Uncontrolled Fire Edge
- Completed Line
- Crater Lake National Park
- Trails
- Fire Area
- Historic Fires

N

0 0.25 0.5
Miles



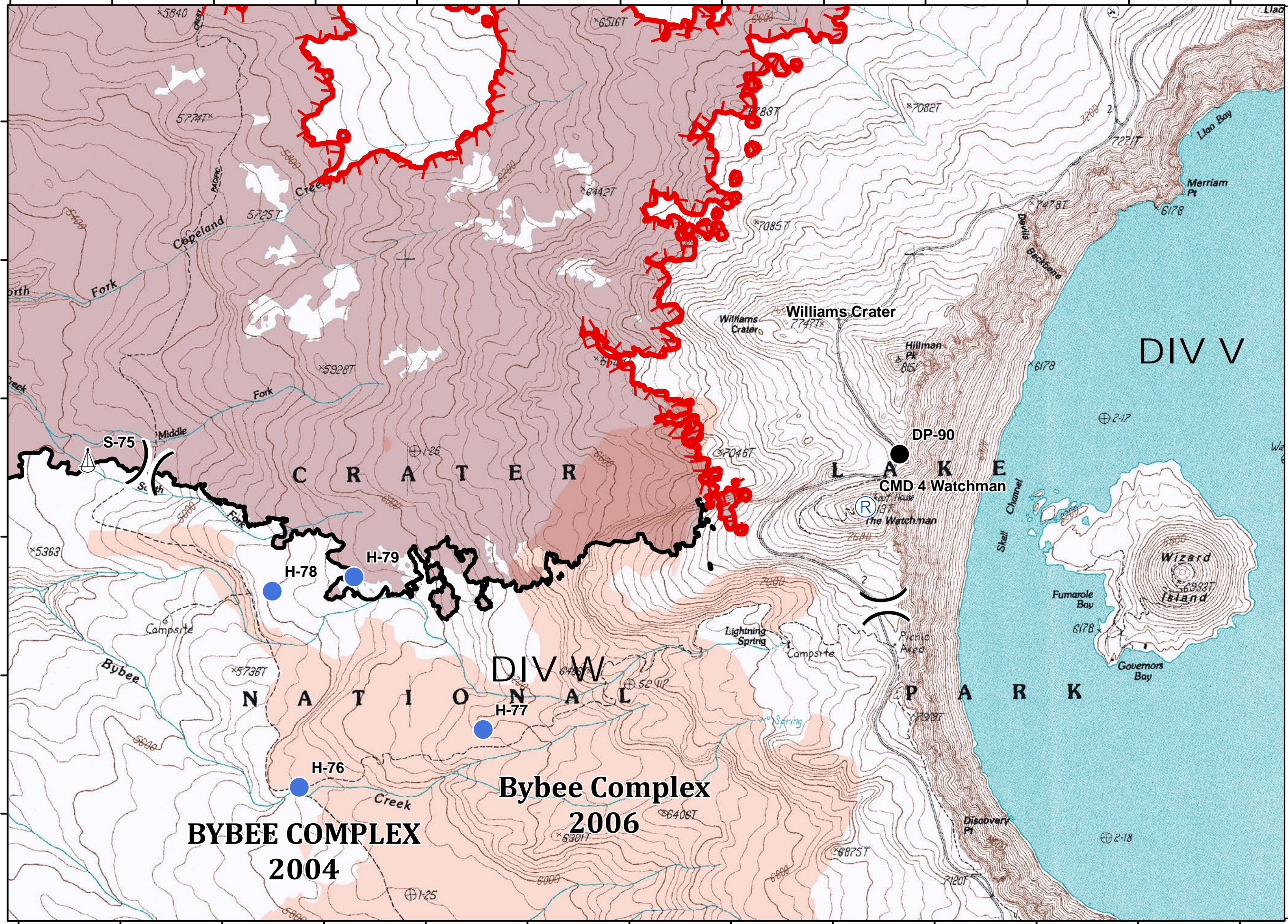
122°14'30"W 122°14'0"W 122°13'30"W 122°13'0"W 122°12'30"W 122°12'0"W 122°11'30"W 122°11'0"W 122°10'30"W 122°10'0"W 122°9'30"W 122°9'0"W 122°8'30"W

42°58'0"N
42°57'30"N
42°57'0"N
42°56'30"N
42°56'0"N
42°55'30"N

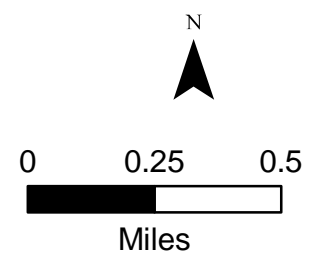
122°14'30"W 122°14'0"W 122°13'30"W 122°13'0"W 122°12'30"W 122°12'0"W 122°11'30"W 122°11'0"W 122°10'30"W 122°10'0"W 122°9'30"W 122°9'0"W 122°8'30"W

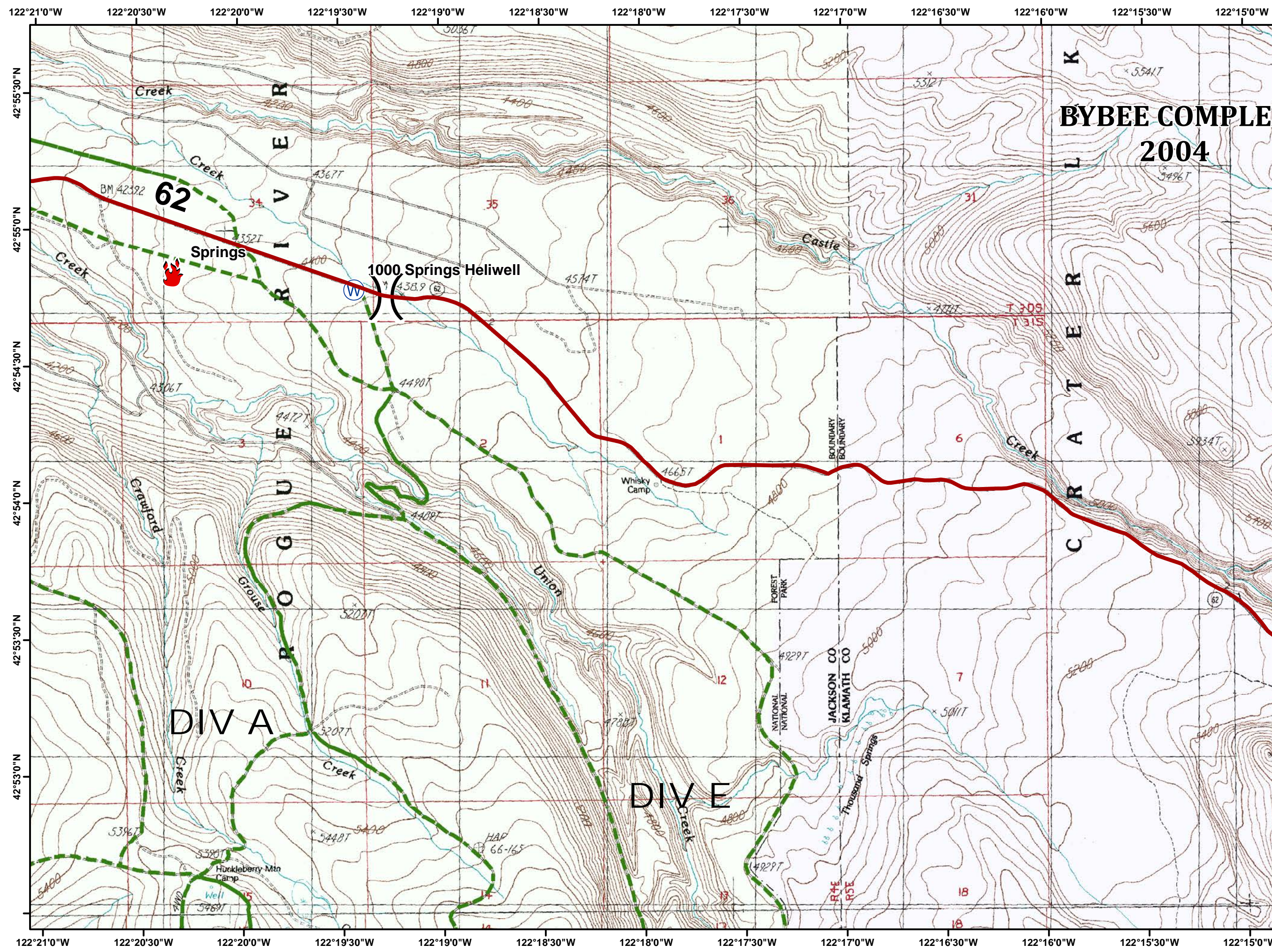
Spruce Lake
High Cascades Cplx
IAP

September 1, 2017



- Drop Point
- Helispot
- Ⓡ Repeater
- ⚓ Sling Site
- └─┘ Uncontrolled Fire Edge
- Completed Line
- Crater Lake National Park
- Trails
- Fire Area
- Historic Fires



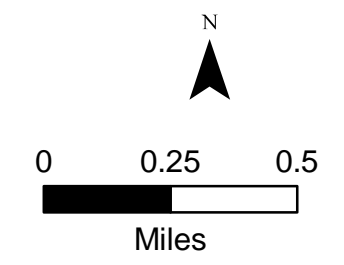


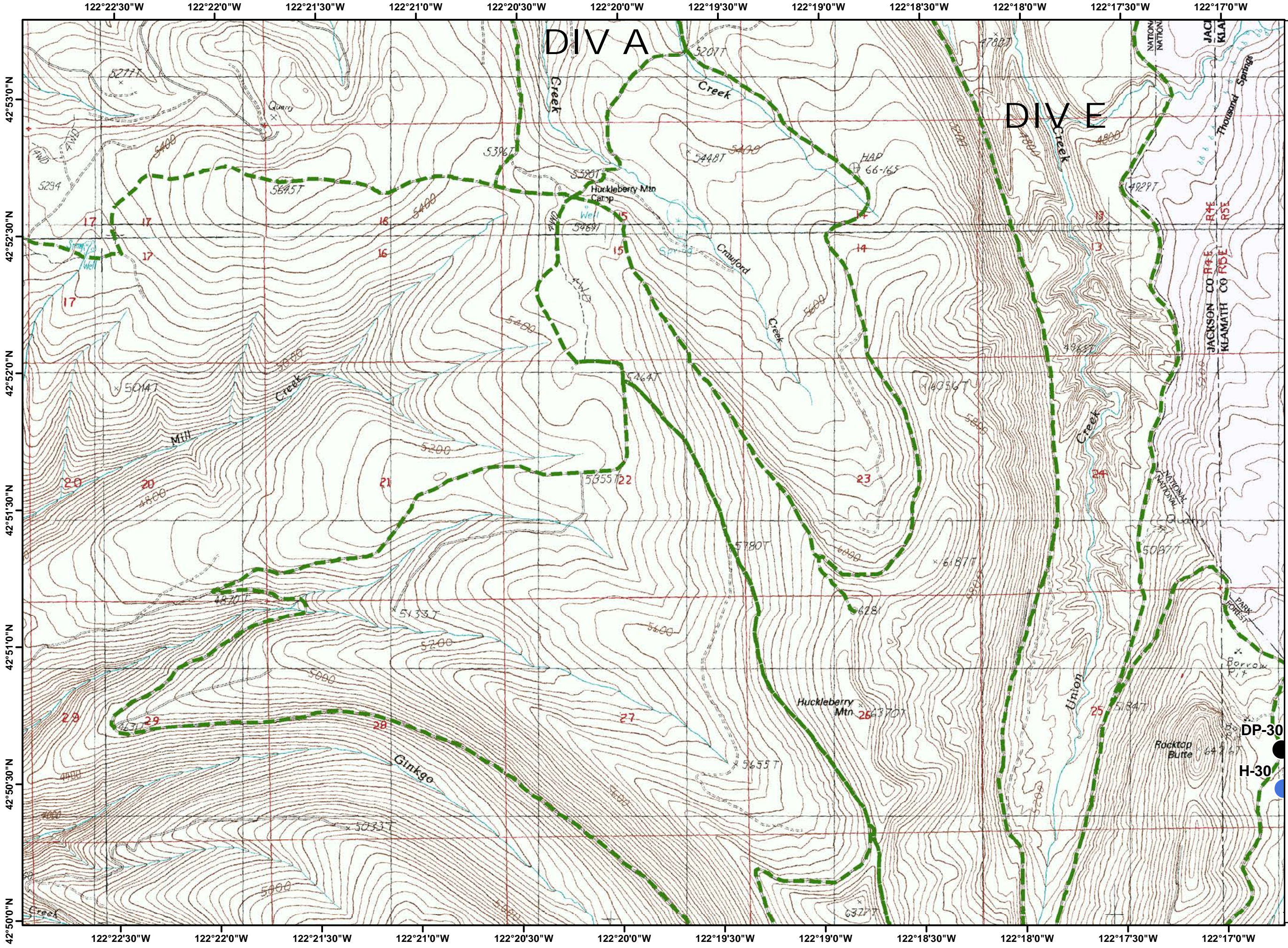
Blanket Creek High Cascades Cplx IAP

September 1, 2017



- highways
- Fire Location
- Water Source
- Crater Lake National Park
- USFS
- Trails
- Historic Fires





Page : 2B

Blanket Creek

High Cascades Cplx

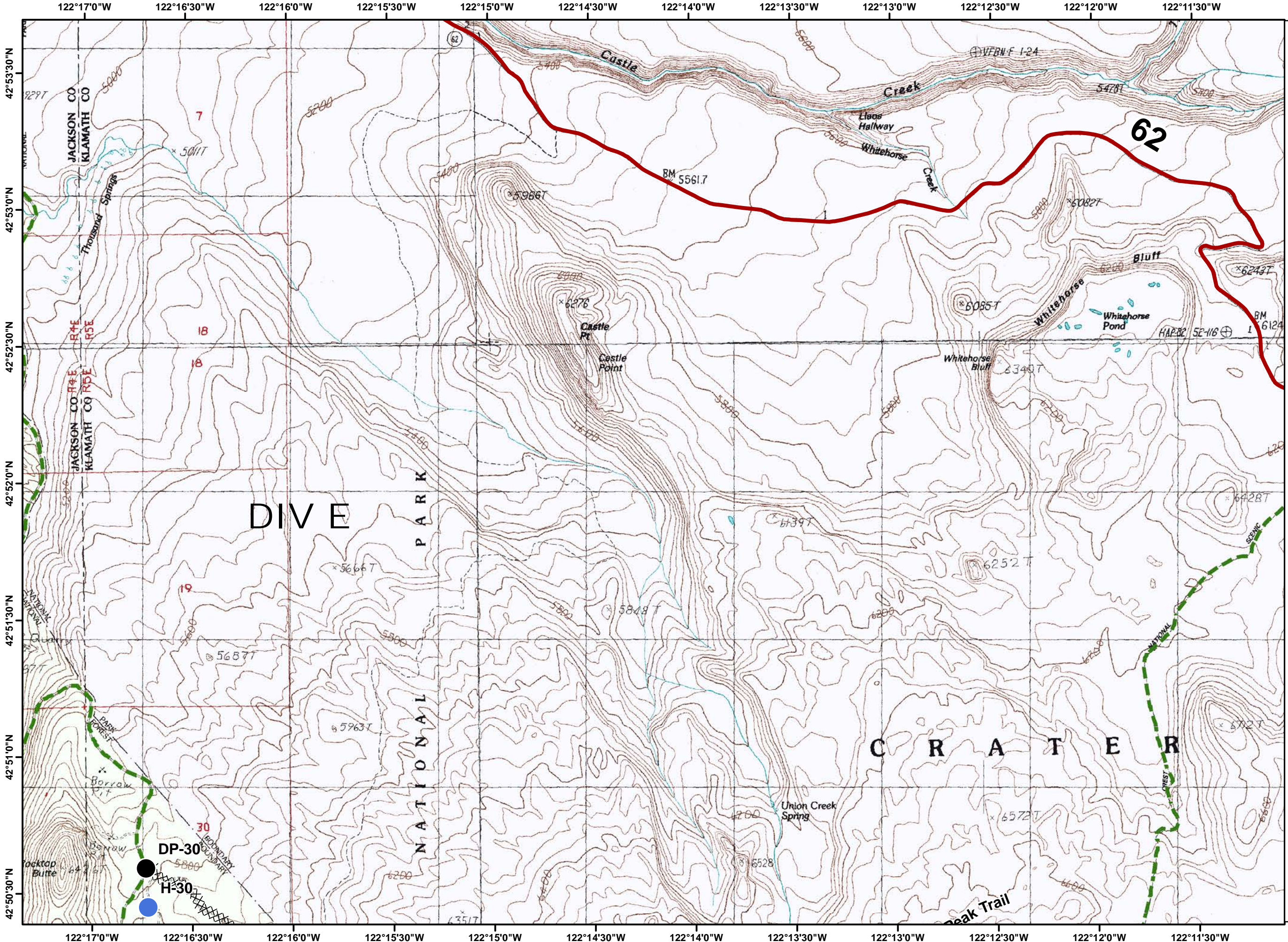
IAP

September 1, 2017



- Drop Point
 - Helispot
 - XXXXX Completed Dozer Line
 - Crater Lake National Park
 - USFS
 - Trails
- N
- 0 0.25 0.5
- Miles





Page : 3B

Blanket Creek

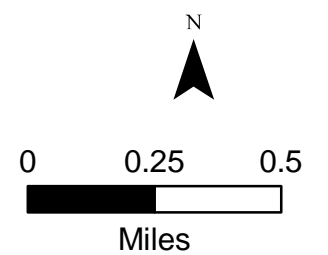
High Cascades Cplx

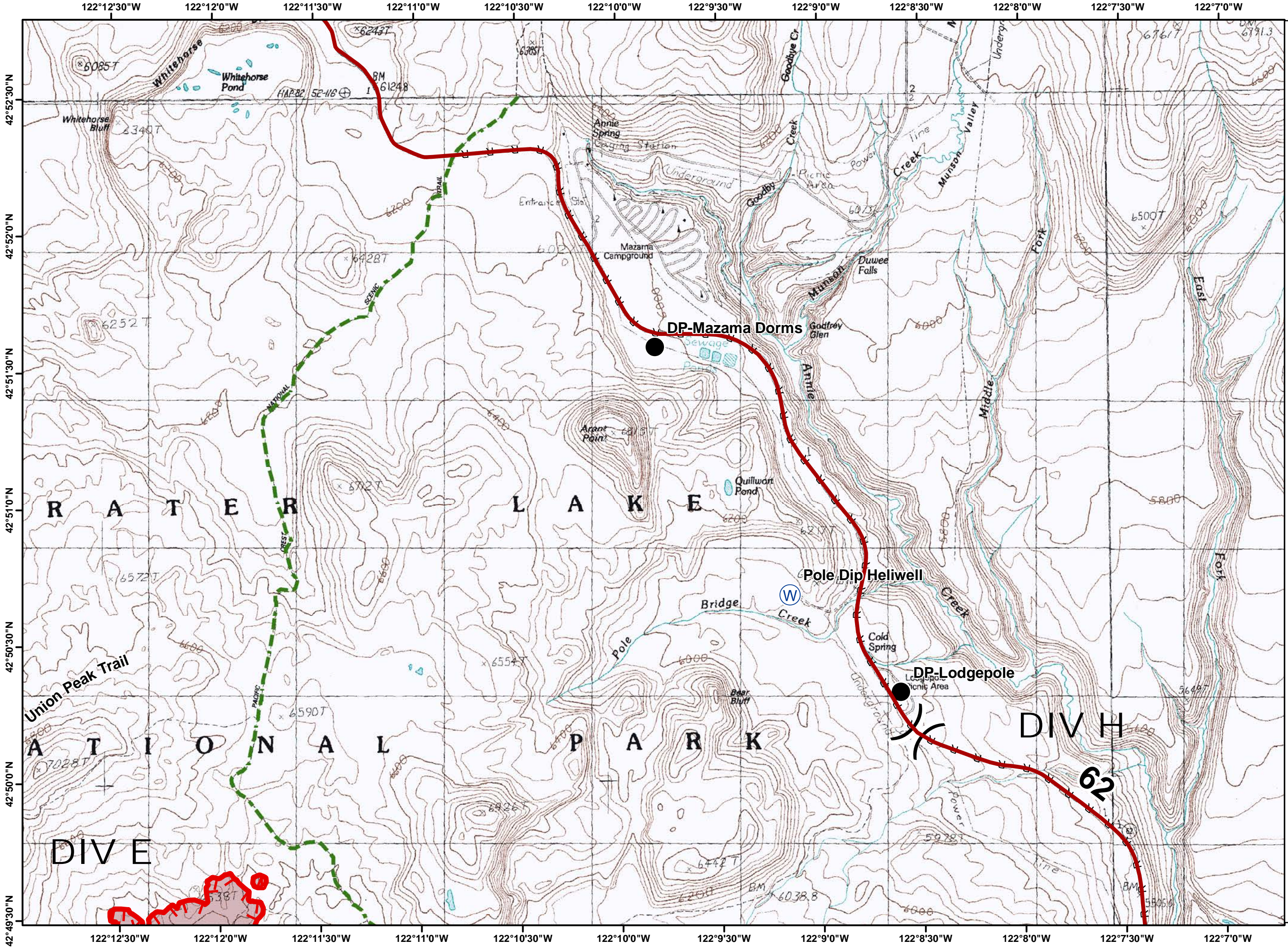
IAP

September 1, 2017



- highways
- Drop Point
- Helispot
- Completed Dozer Line
- Crater Lake National Park
- USFS
- Trails





Page : 4B

Blanket Creek


High Cascades Cplx

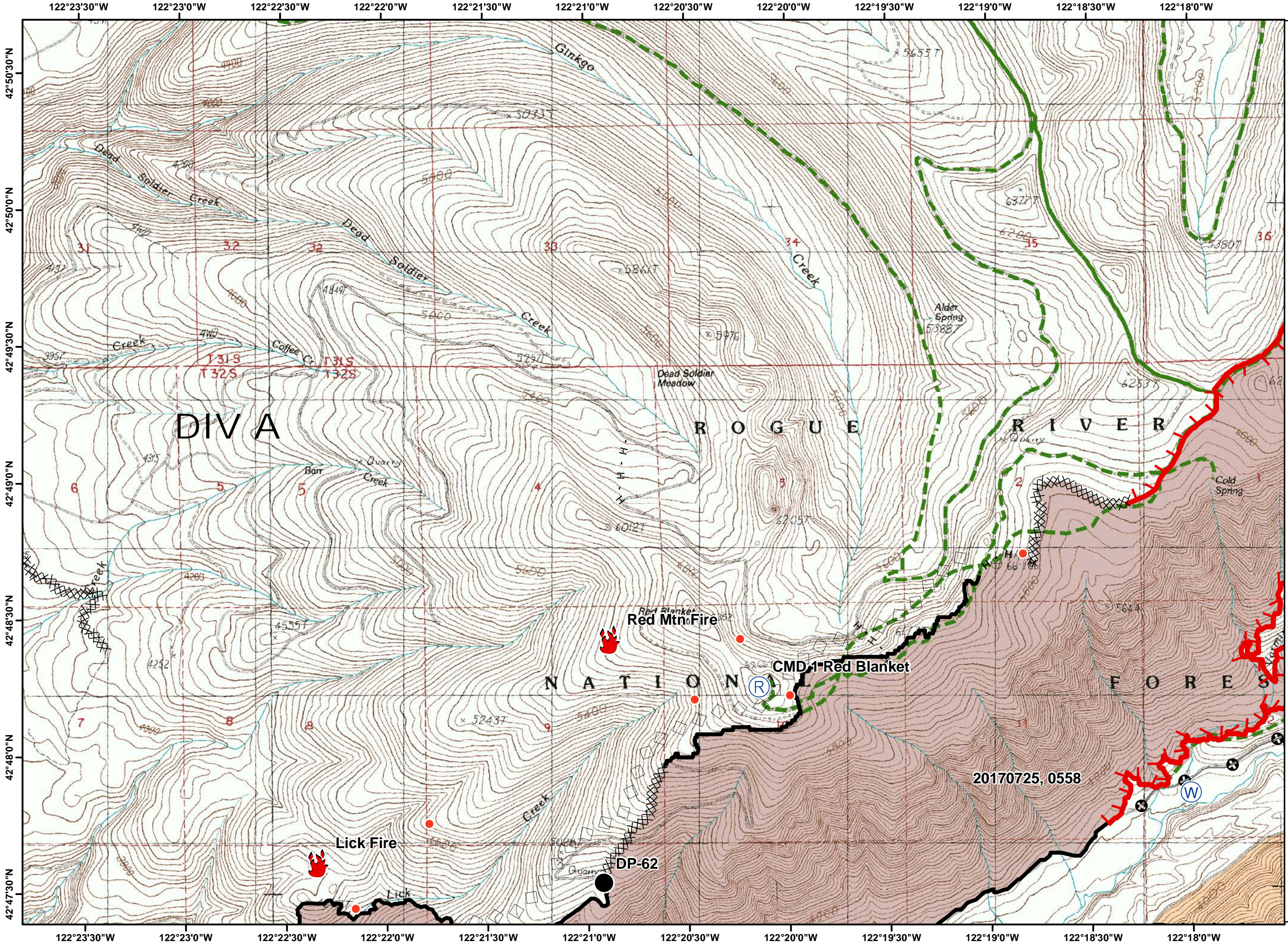
IAP

September 1, 2017



- highways
- Drop Point
- Water Source
- Uncontrolled Fire Edge
- R - R - Road as Completed Line
- Crater Lake National Park
- Trails
- Fire Area






Page : 5B


Blanket Creek
High Cascades Cplx
IAP

September 1, 2017




●


Drop Point




Fire Location




Helispot




Hot Spot




Repeater




Water Source




Uncontrolled Fire Edge




Completed Dozer Line




Completed Line




Hand Line




Aerial Retardant Drop




Other




USFS




Trails



Fire Area




Historic Fires




Historic Fire Perimeters


N



00.250.5



Miles


NORTHWEST INCIDENT MANAGEMENT TEAM

Blanket Creek
High Cascades Cplx
IAP

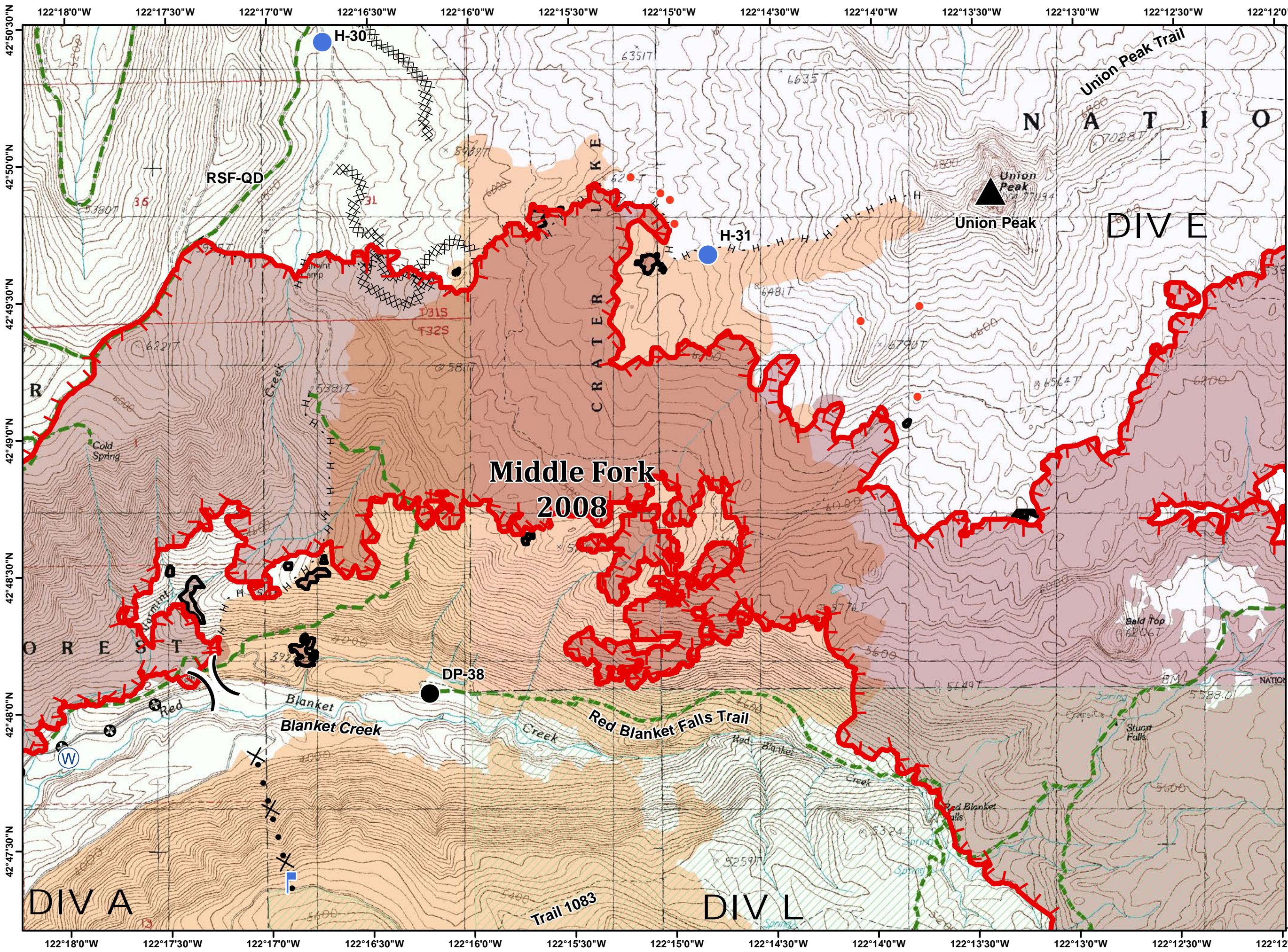
September 1, 2017

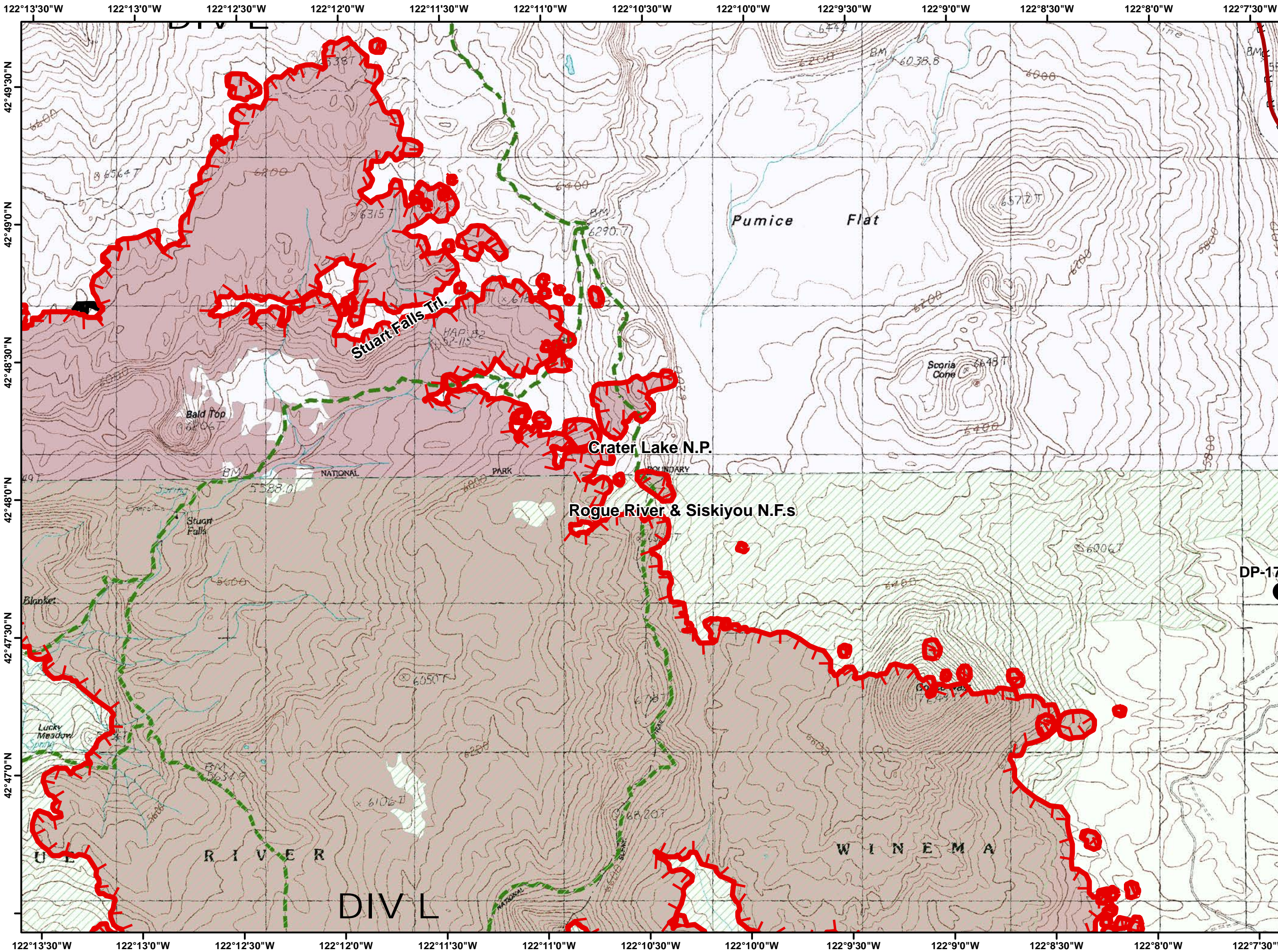


- Drop Point
- Helispot
- Hot Spot
- └ Lookout
- Ⓜ Water Source
- └ Uncontrolled Fire Edge
- XXXXX Completed Dozer Line
- Completed Line
- H · H · Hand Line
- ✕ · Proposed Dozer Line
- ⊕ Other
- Crater Lake National Park
- USFS
- Wilderness
- Trails
- Fire Area
- Historic Fires
- Historic Fire Perimeters

N

0 0.25 0.5
Miles





Page : 7B

Blanket Creek

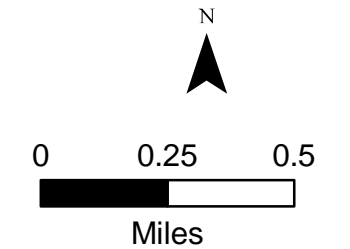
High Cascades Cplx

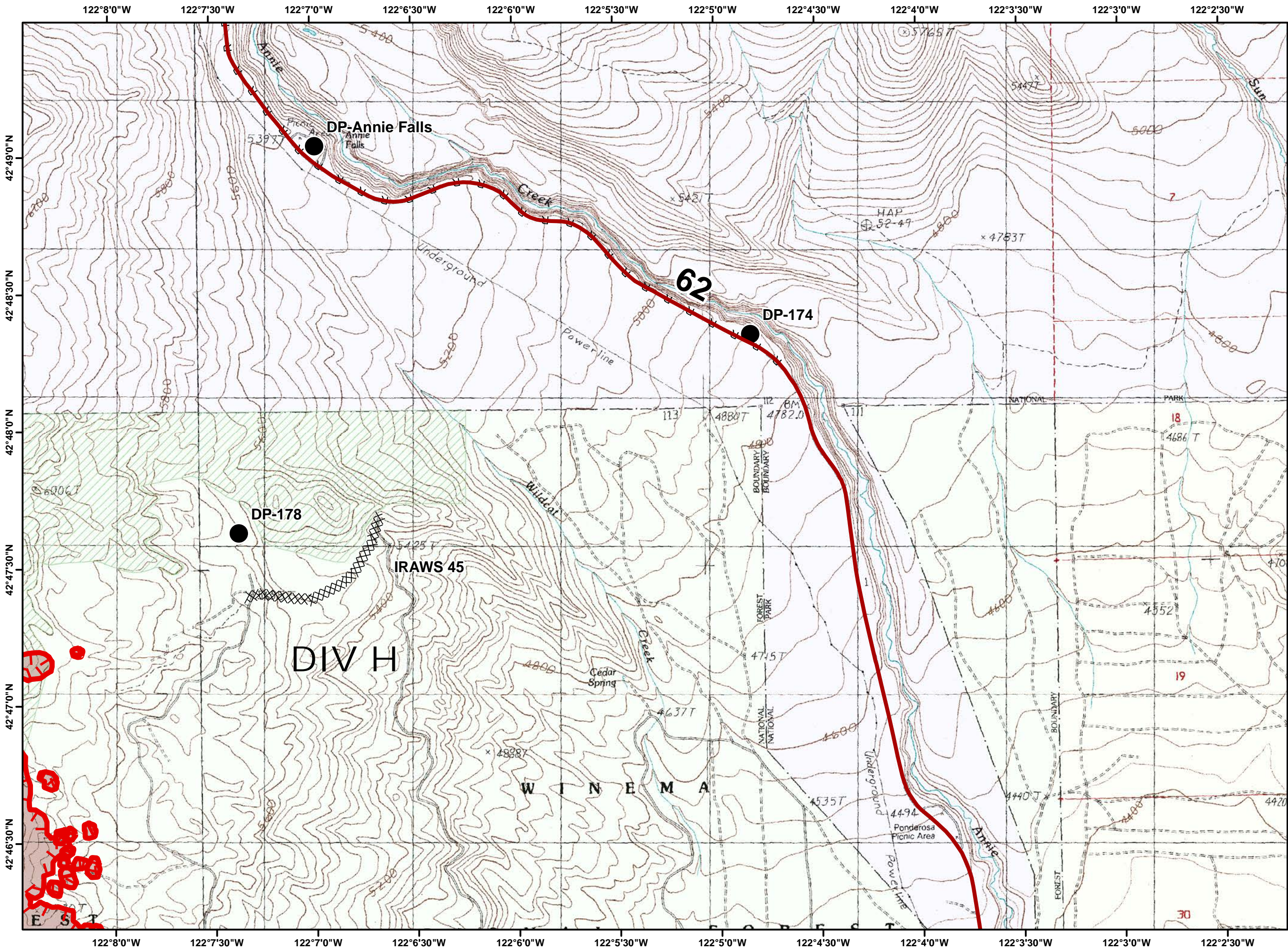
IAP

September 1, 2017



- highways
- Drop Point
- Uncontrolled Fire Edge
- Completed Line
- R - R - Road as Completed Line
- Crater Lake National Park
- USFS
- Wilderness
- Trails
- Fire Area





Page : 8B


Blanket Creek

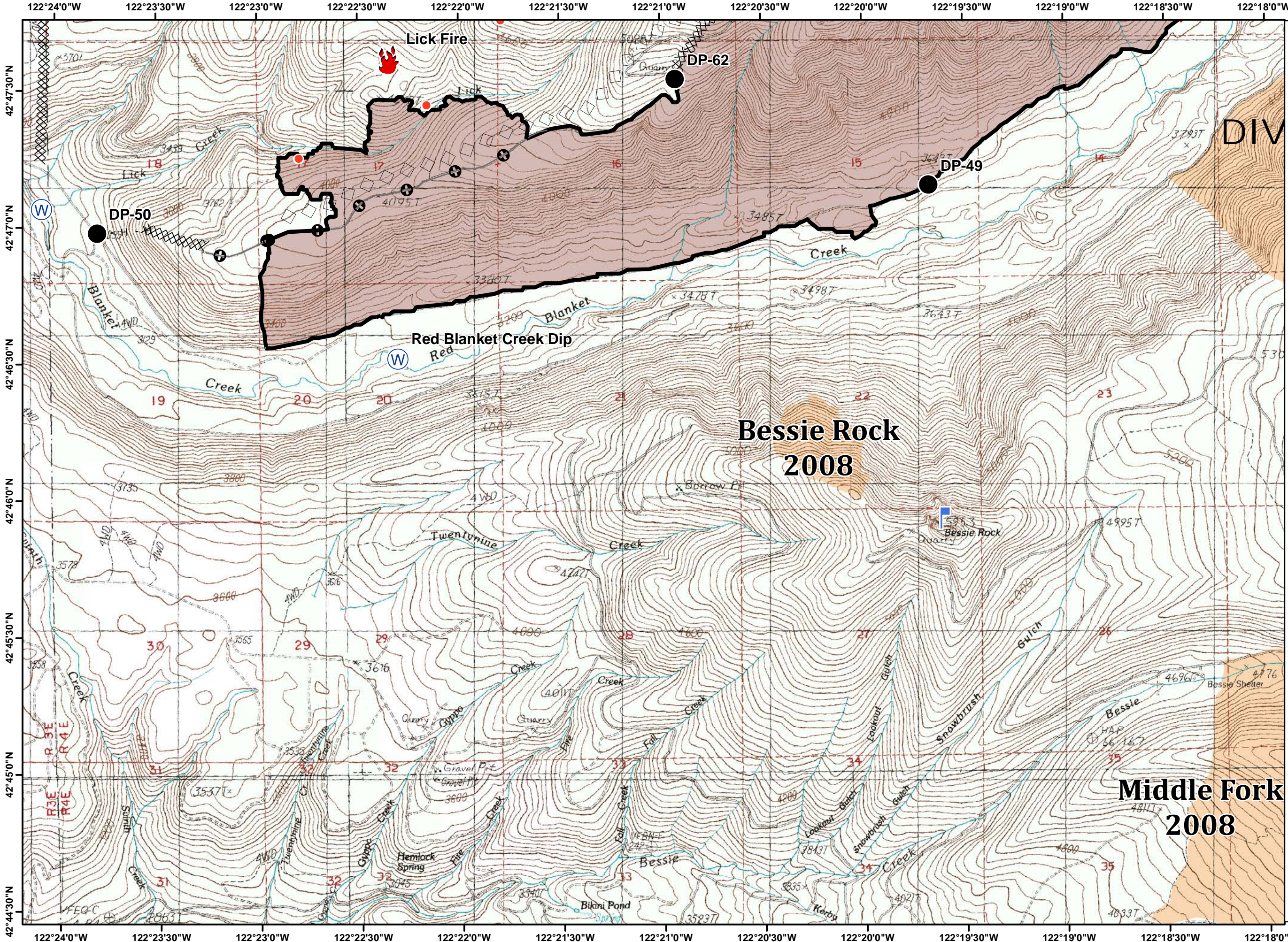
High Cascades Cplx
IAP

September 1, 2017



- highways
- Drop Point
- Uncontrolled Fire Edge
- Completed Dozer Line
- R - R - Road as Completed Line
- Crater Lake National Park
- State Forests
- USFS
- Wilderness
- Trails
- Fire Area






















Page : 9B


Blanket Creek
High Cascades Cplx
IAP

September 1, 2017




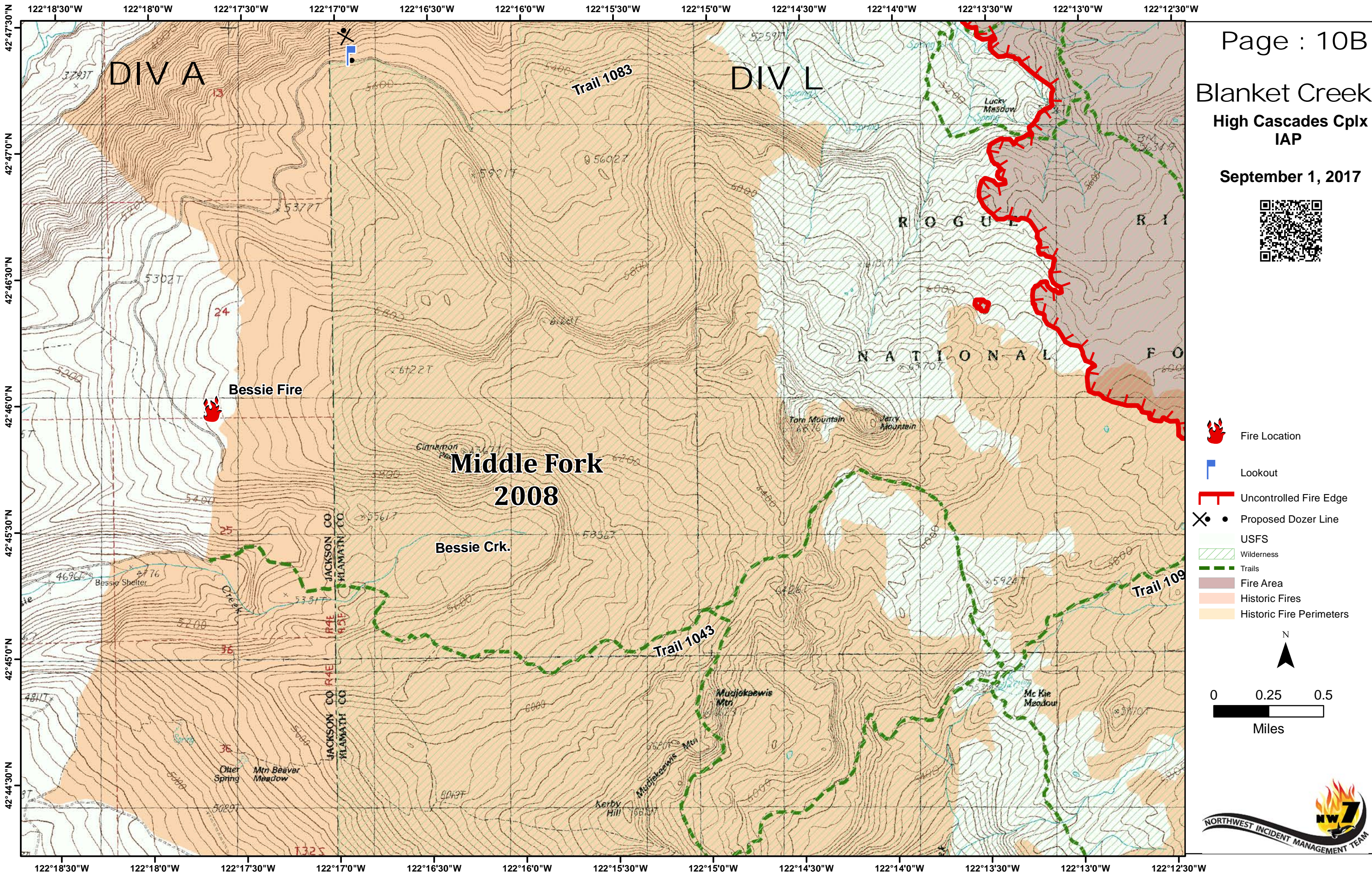
-  Drop Point
-  Fire Location
-  Hot Spot
-  Lookout
-  Water Source
-  Completed Dozer Line
-  Completed Line
-  Hand Line
-  Aerial Retardant Drop
-  Other
-  USFS
-  Private
-  Trails
-  Fire Area
-  Historic Fires
-  Historic Fire Perimeters

N



0 0.25 0.5
Miles



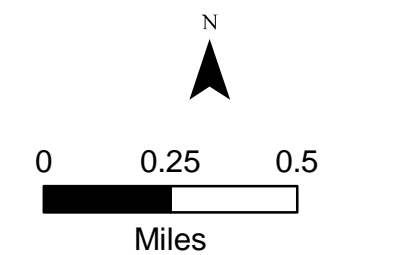


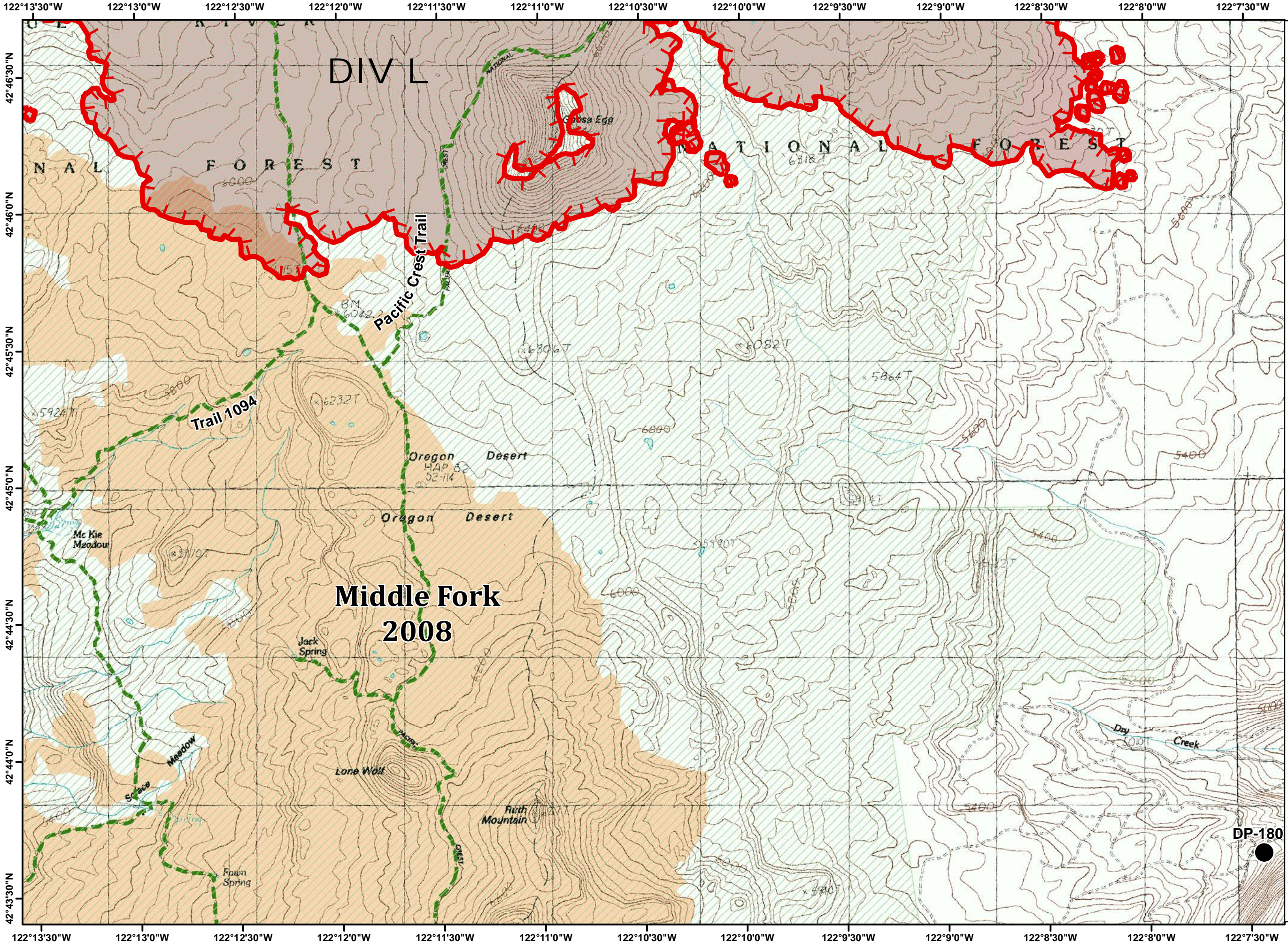
Blanket Creek
High Cascades Cplx
IAP

September 1, 2017



- Fire Location
- Lookout
- Uncontrolled Fire Edge
- Proposed Dozer Line
- USFS
- Wilderness
- Trails
- Fire Area
- Historic Fires
- Historic Fire Perimeters





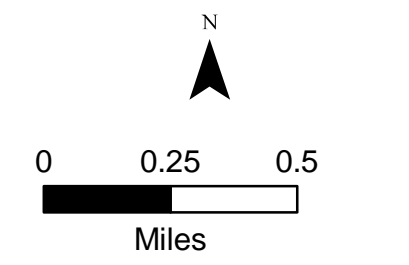
Page : 11B

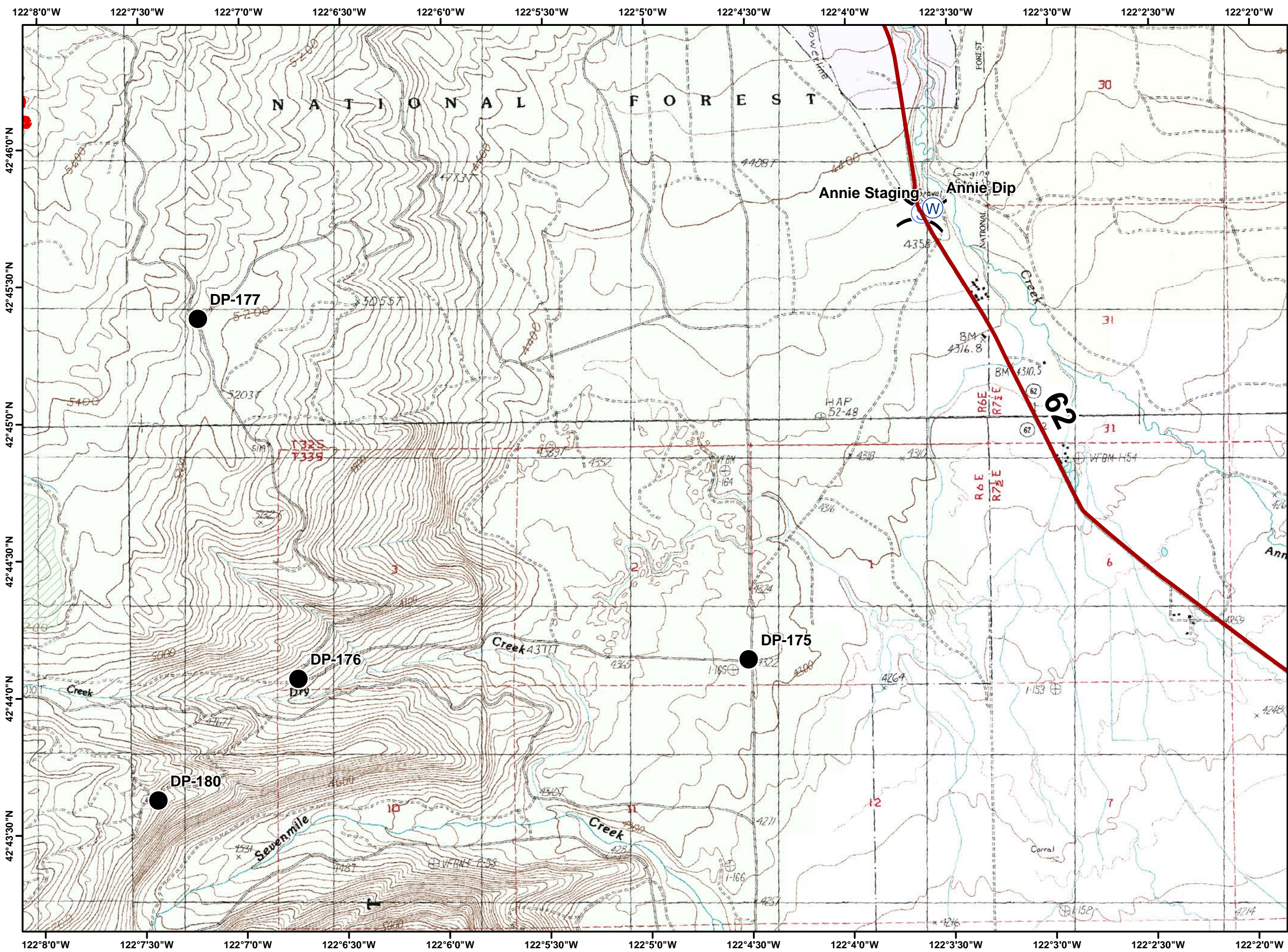
Blanket Creek
High Cascades Cplx
IAP

September 1, 2017



- Drop Point
- └ Uncontrolled Fire Edge
- USFS
- Wilderness
- Trails
- Fire Area
- Historic Fires
- Historic Fire Perimeters





Page : 12B

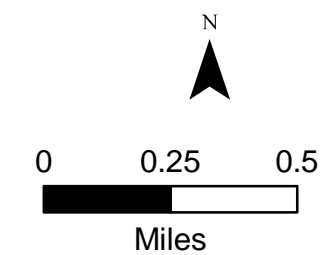
Blanket Creek

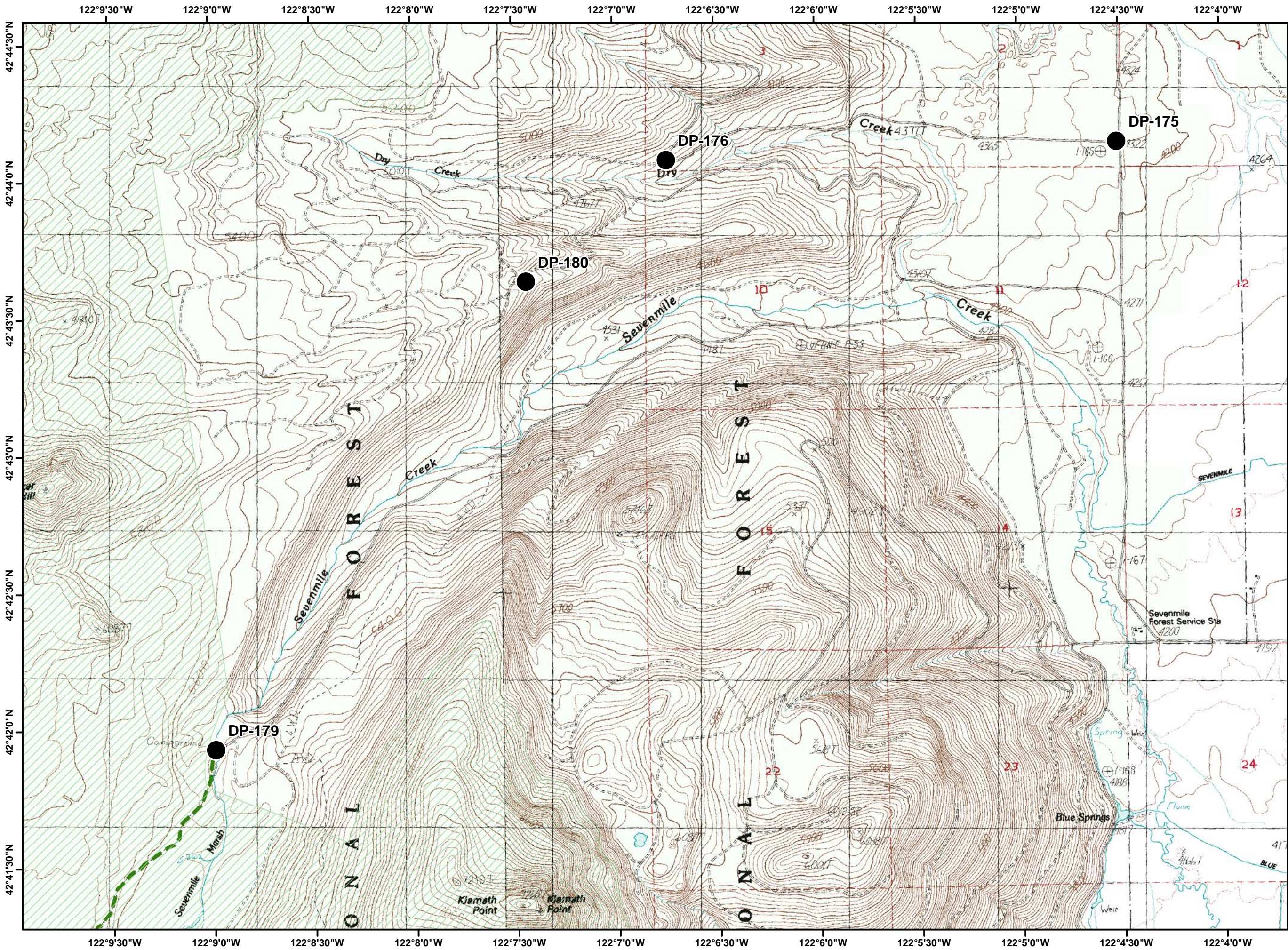
High Cascades Cplx
IAP

September 1, 2017



- highways
- Drop Point
- Staging Area
- Water Source
- Uncontrolled Fire Edge
- Crater Lake National Park
- State Forests
- USFS
- Private
- Wilderness
- Trails
- Fire Area



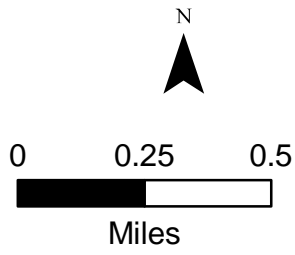


Blanket Creek
High Cascades Cplx
IAP

September 1, 2017




- Drop Point
- USFS
- Private
- Wilderness
- Trails



High Cascades
OR-RSF-000636

Transportation Map

09/01/2017



Legend

- Towns
- Helispot
- Drop Point
- Helibase
- Incident Command Post
- Camp
- Lookout
- Pump
- Repeater
- Safety Zone
- Staging Area
- Water Source
- FirePolygon

