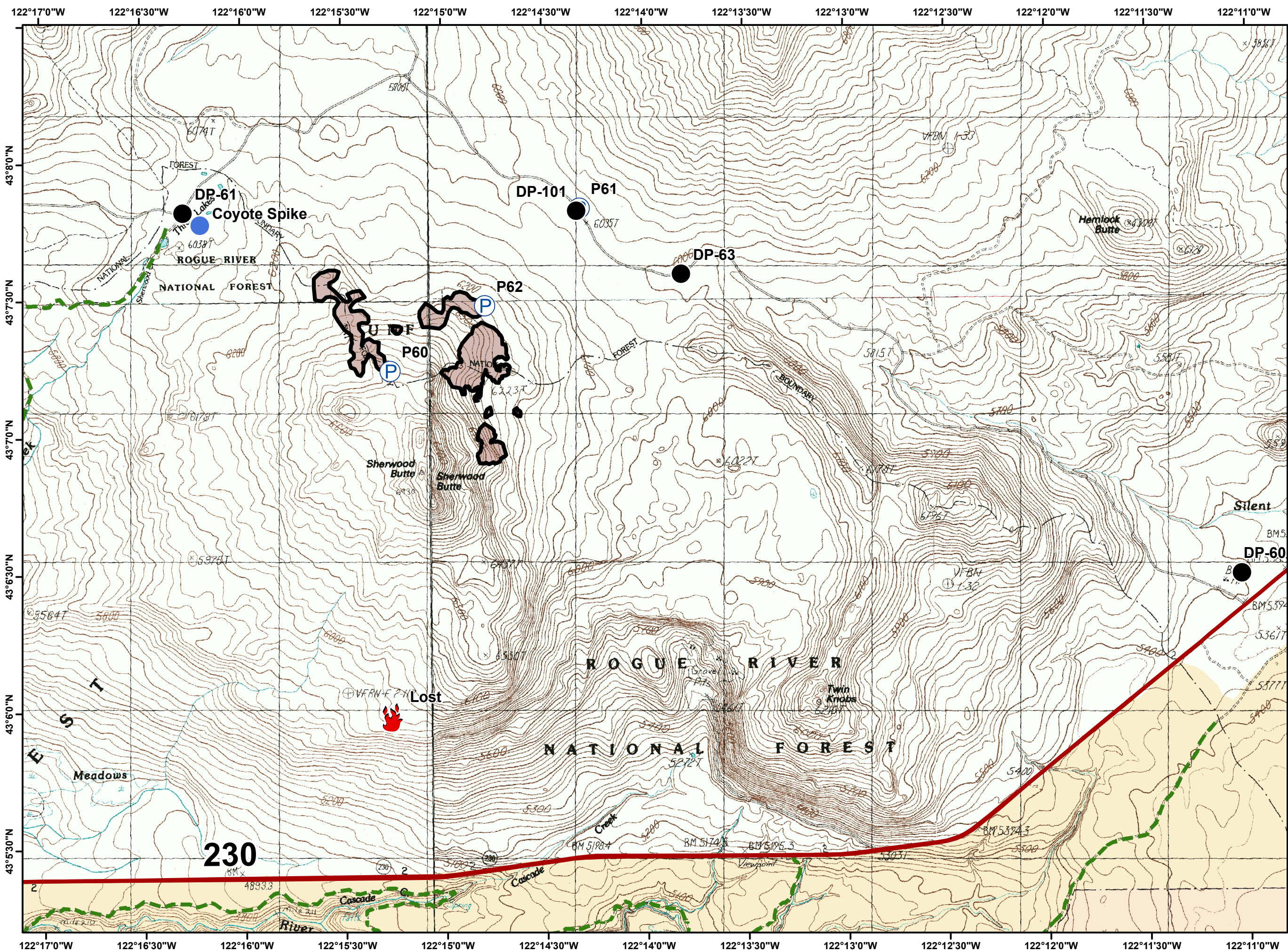


High Cascades Cmplx
Blanket Creek
IAP Index

August 31, 2017



Index

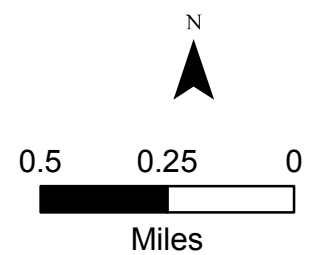


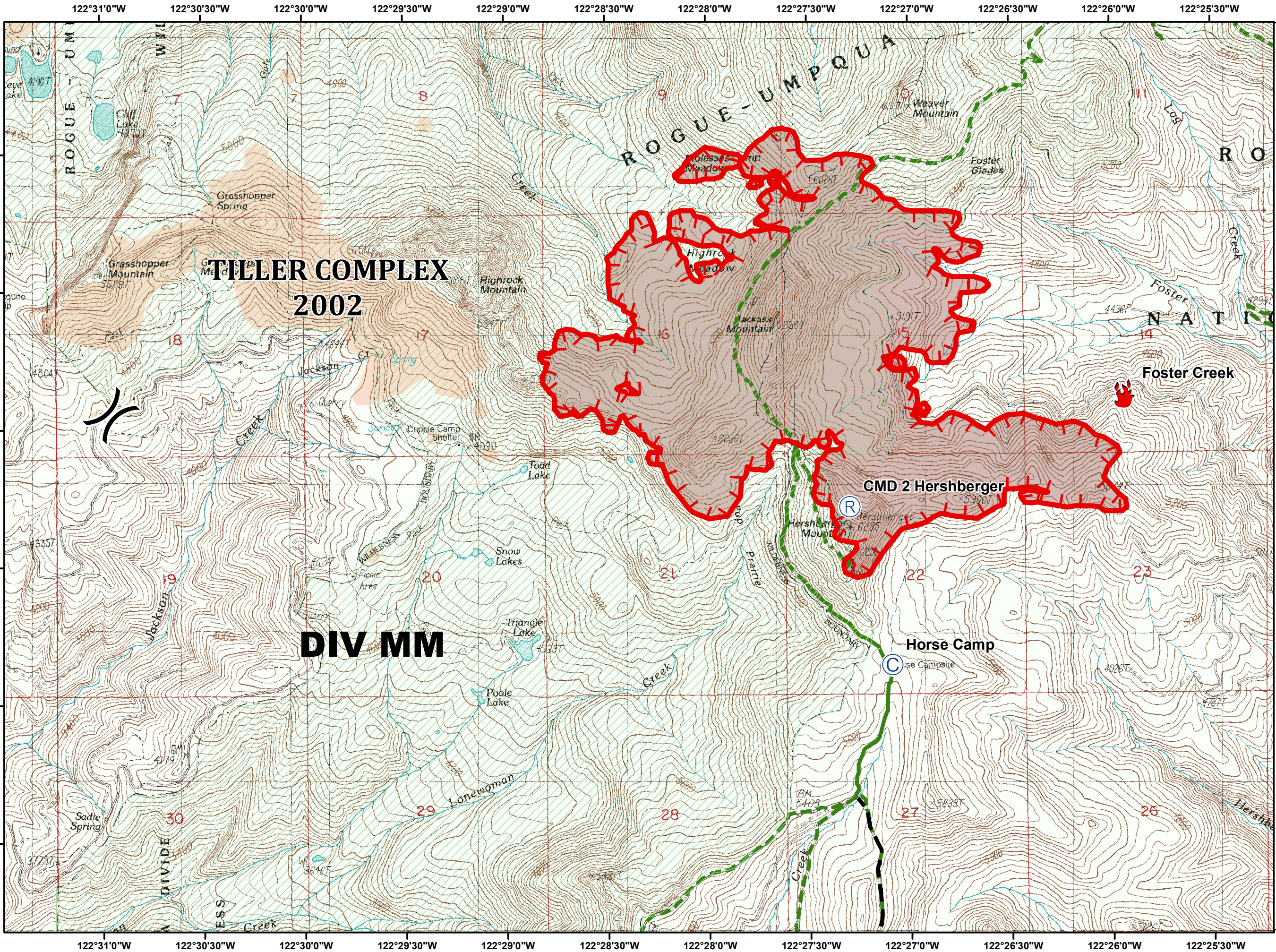
Sherwood
High Cascades Cplx
IAP

August 31, 2017



- highways
- Drop Point
- Fire Location
- Helispot
- Pump
- Completed Line
- Crater Lake National Park
- USFS
- Trails
- Fire Area
- Historic Fire Perimeters



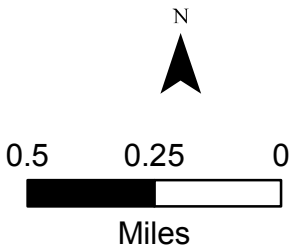


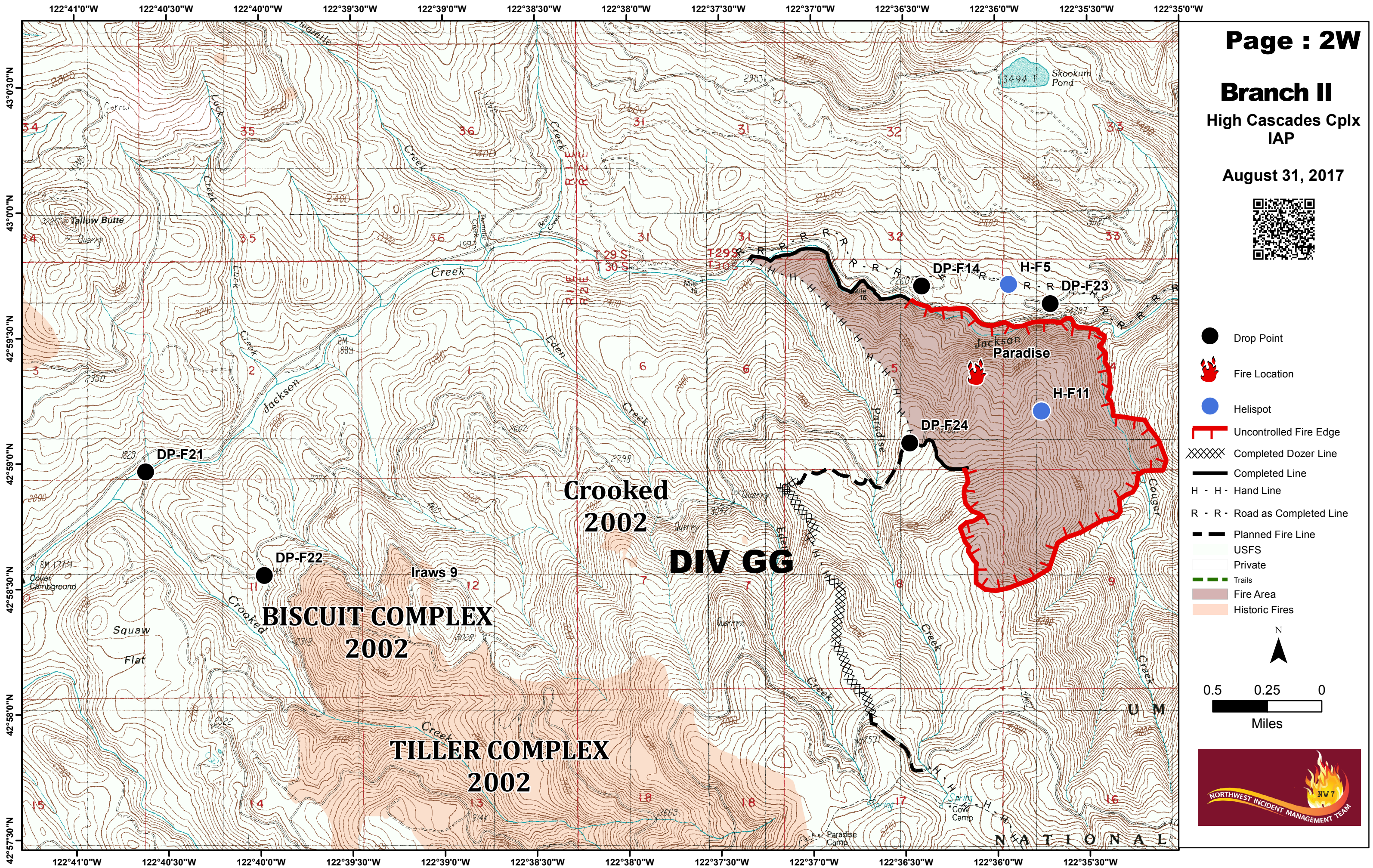
Branch II
High Cascades Cplx
IAP

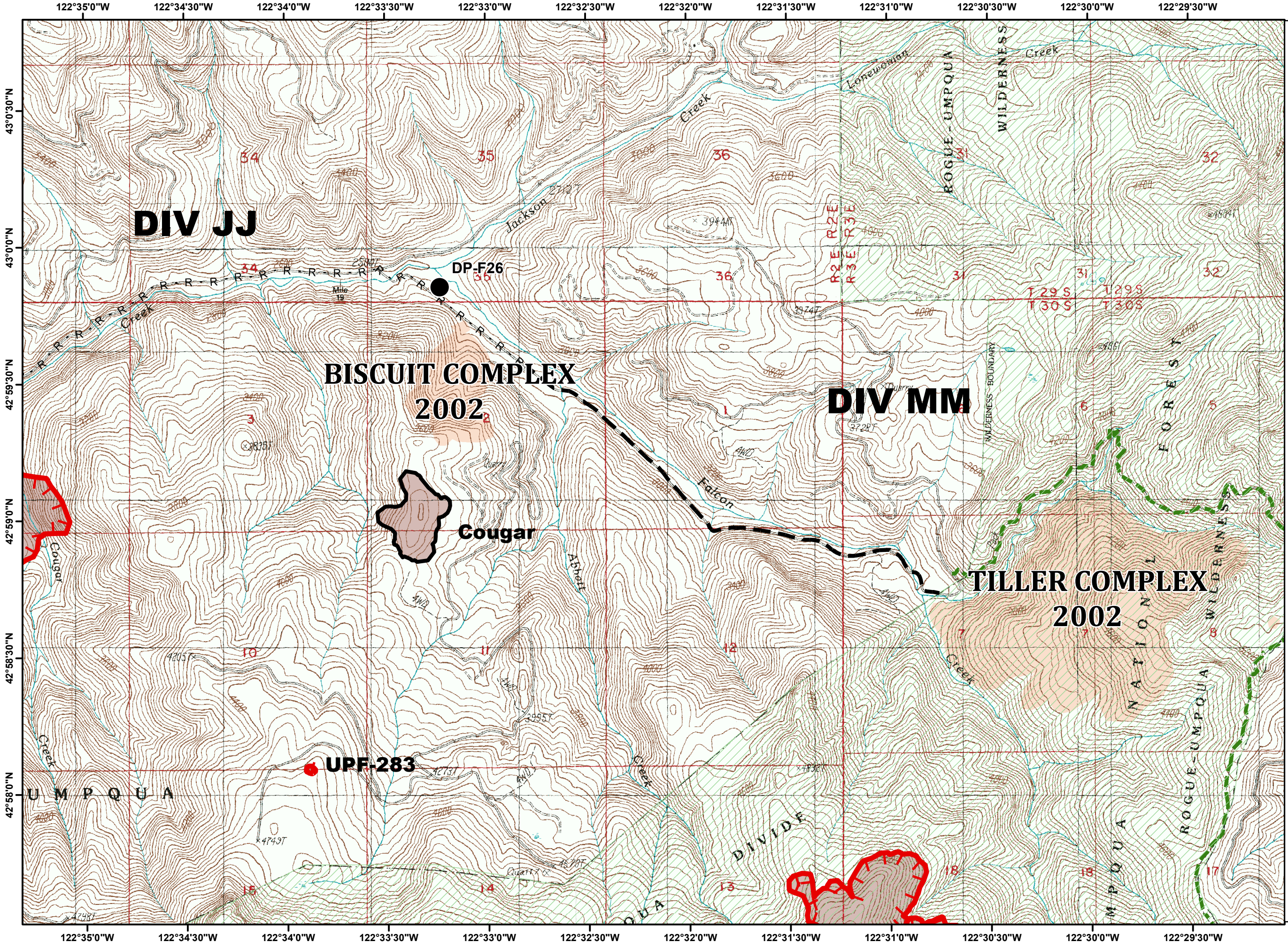
August 31, 2017



- Camp
- Fire Location
- Repeater
- Uncontrolled Fire Edge
- Planned Fire Line
- USFS
- Wilderness
- Trails
- Fire Area
- Historic Fires





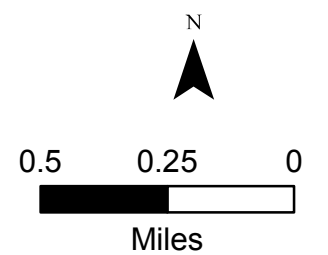


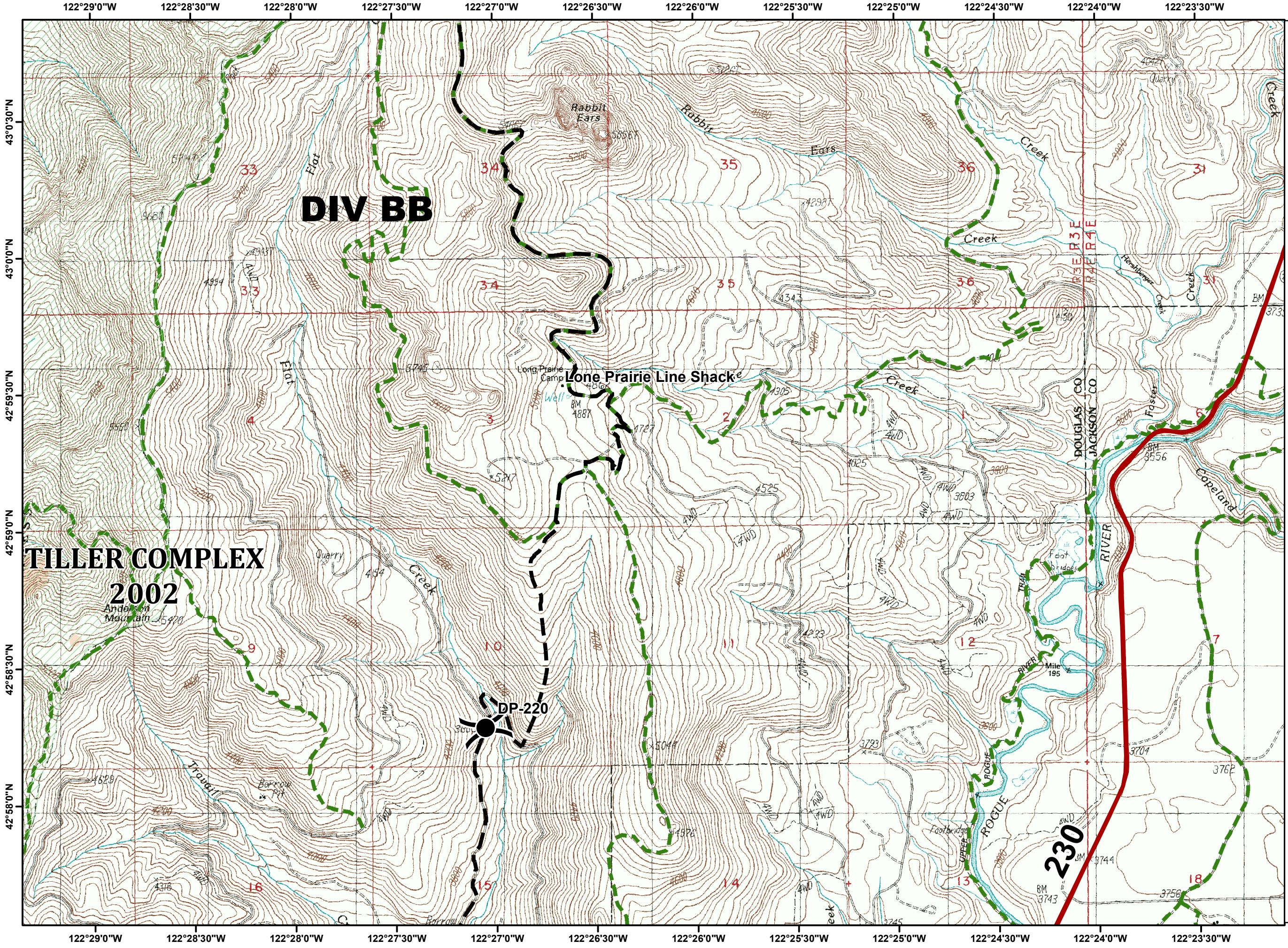
Branch II
High Cascades Cplx
IAP

August 31, 2017



- Drop Point
- ┐ Uncontrolled Fire Edge
- Completed Line
- R - R - Road as Completed Line
- Planned Fire Line
- USFS
- Wilderness
- Trails
- Fire Area
- Historic Fires






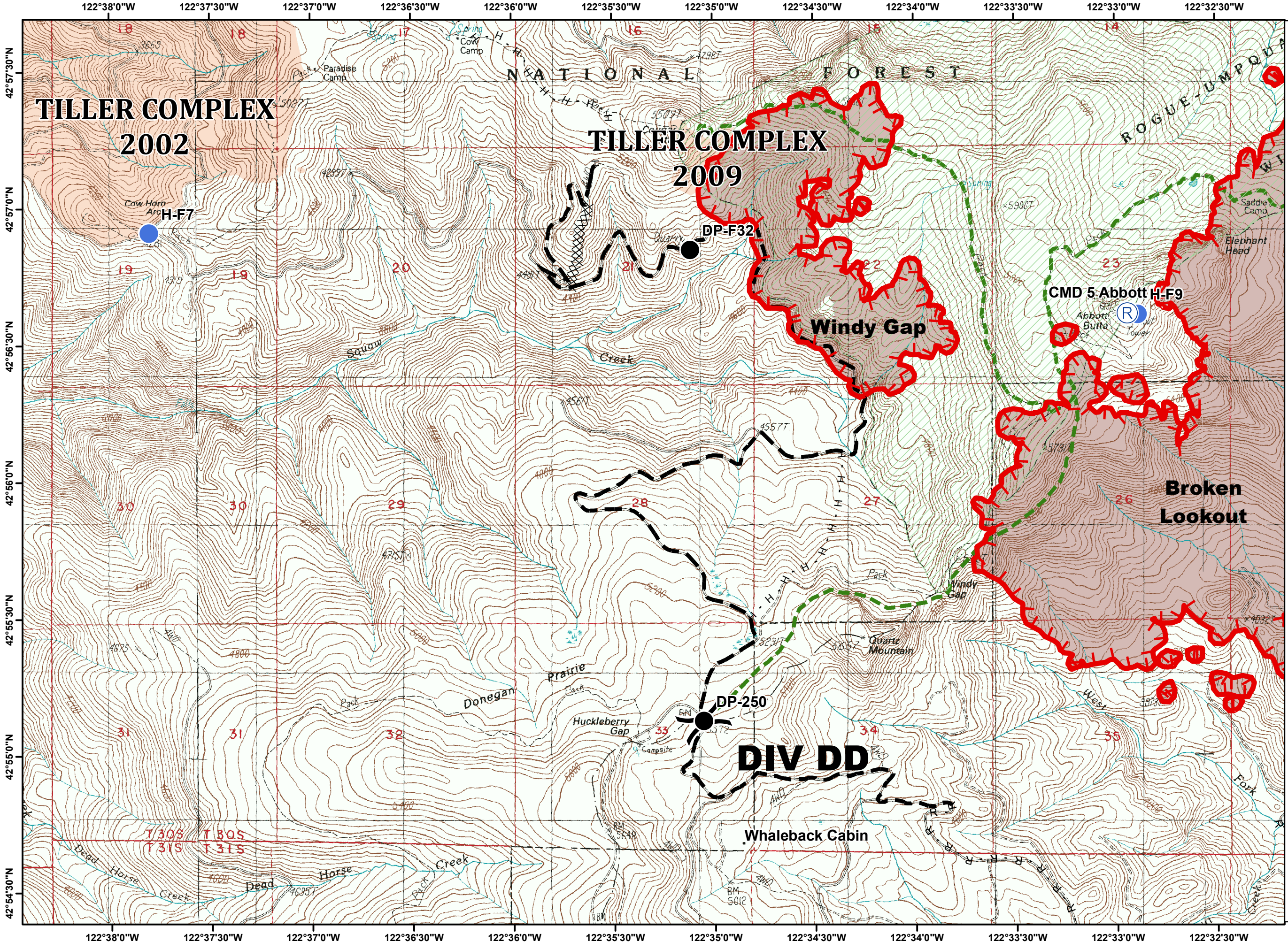
Branch II
High Cascades Cplx
IAP

August 31, 2017



- highways
- Drop Point
- Planned Fire Line
- USFS
- Wilderness
- Trails
- Historic Fires



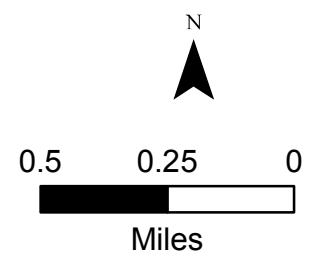


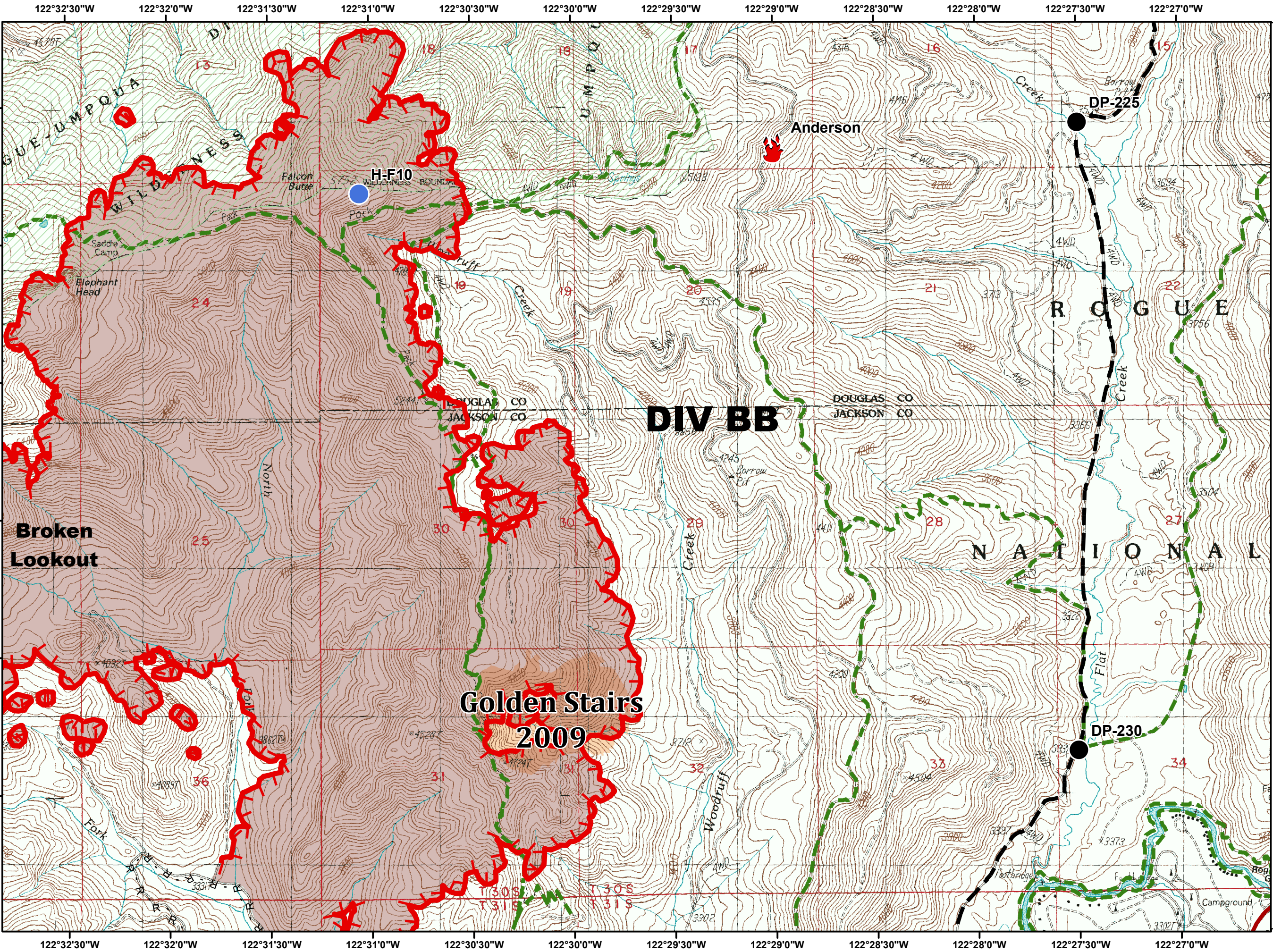
Branch II
High Cascades Cplx
IAP

August 31, 2017



- Drop Point
- Helispot
- Ⓡ Repeater
- └ Uncontrolled Fire Edge
- XXXXX Completed Dozer Line
- H - H - Hand Line
- R - R - Road as Completed Line
- Planned Fire Line
- USFS
- Wilderness
- Trails
- Fire Area
- Historic Fires



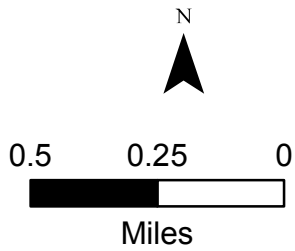


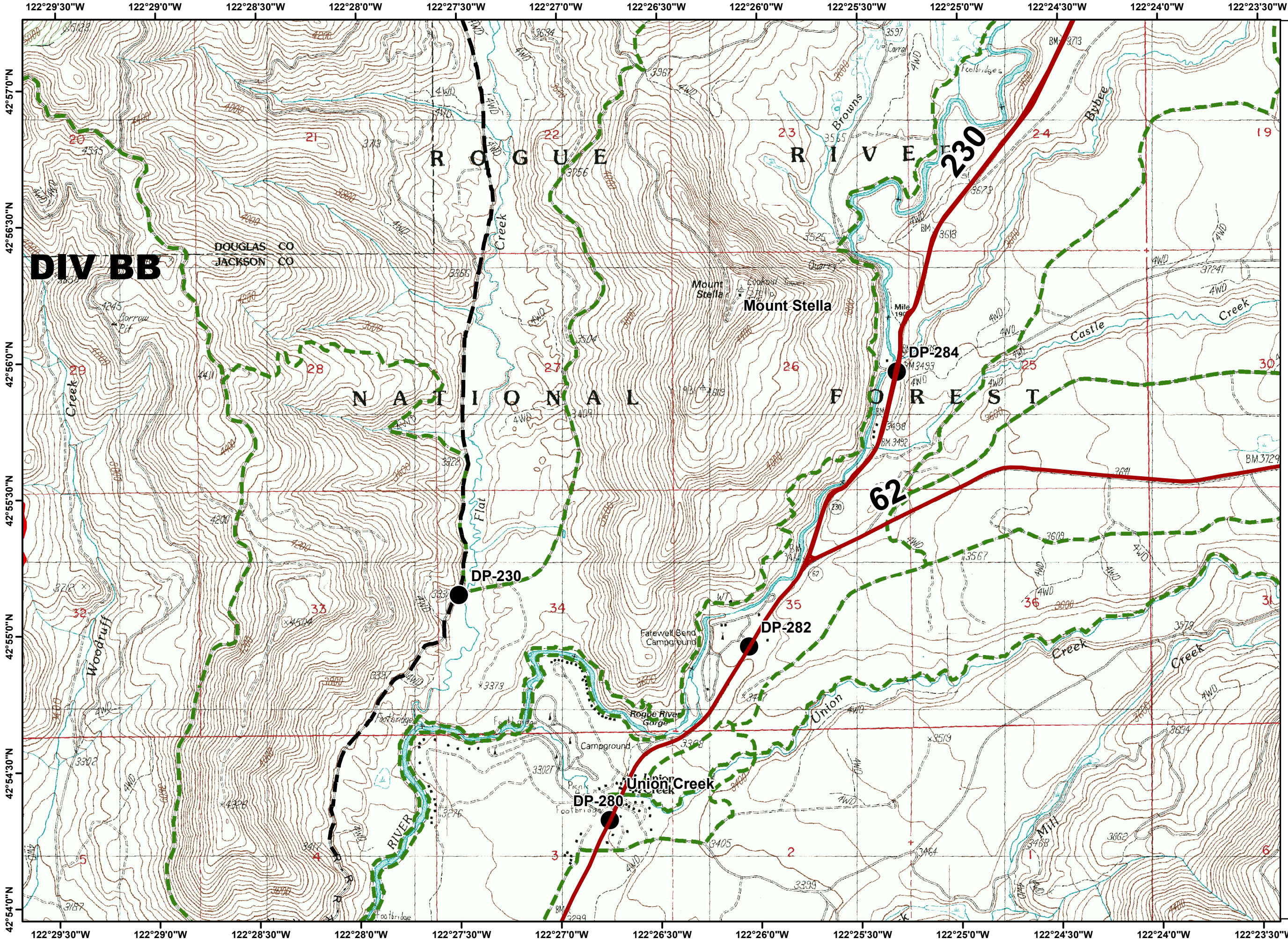
Branch II
High Cascades Cplx
IAP

August 31, 2017



- highways
- Drop Point
- Fire Location
- Helispot
- Uncontrolled Fire Edge
- R - R - Road as Completed Line
- Planned Fire Line
- USFS
- Wilderness
- Trails
- Fire Area
- Historic Fires
- Historic Fire Perimeters



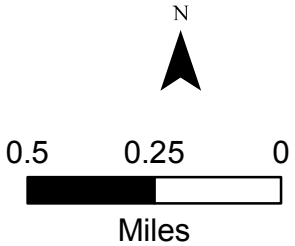


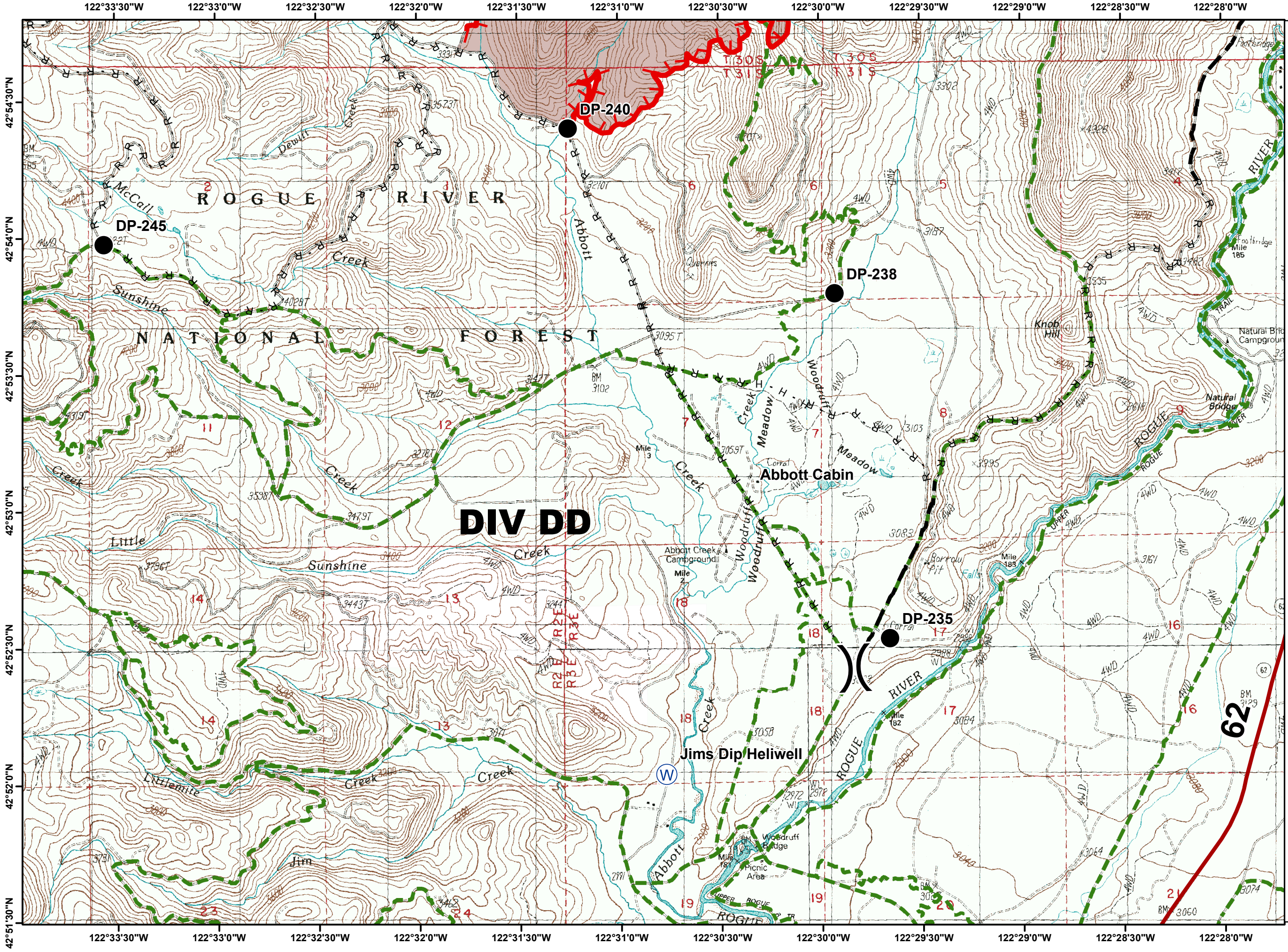
Branch II
High Cascades Cplx
IAP

August 31, 2017



- highways
- Drop Point
- Uncontrolled Fire Edge
- R - R - Road as Completed Line
- Planned Fire Line
- USFS
- Wilderness
- Trails
- Fire Area






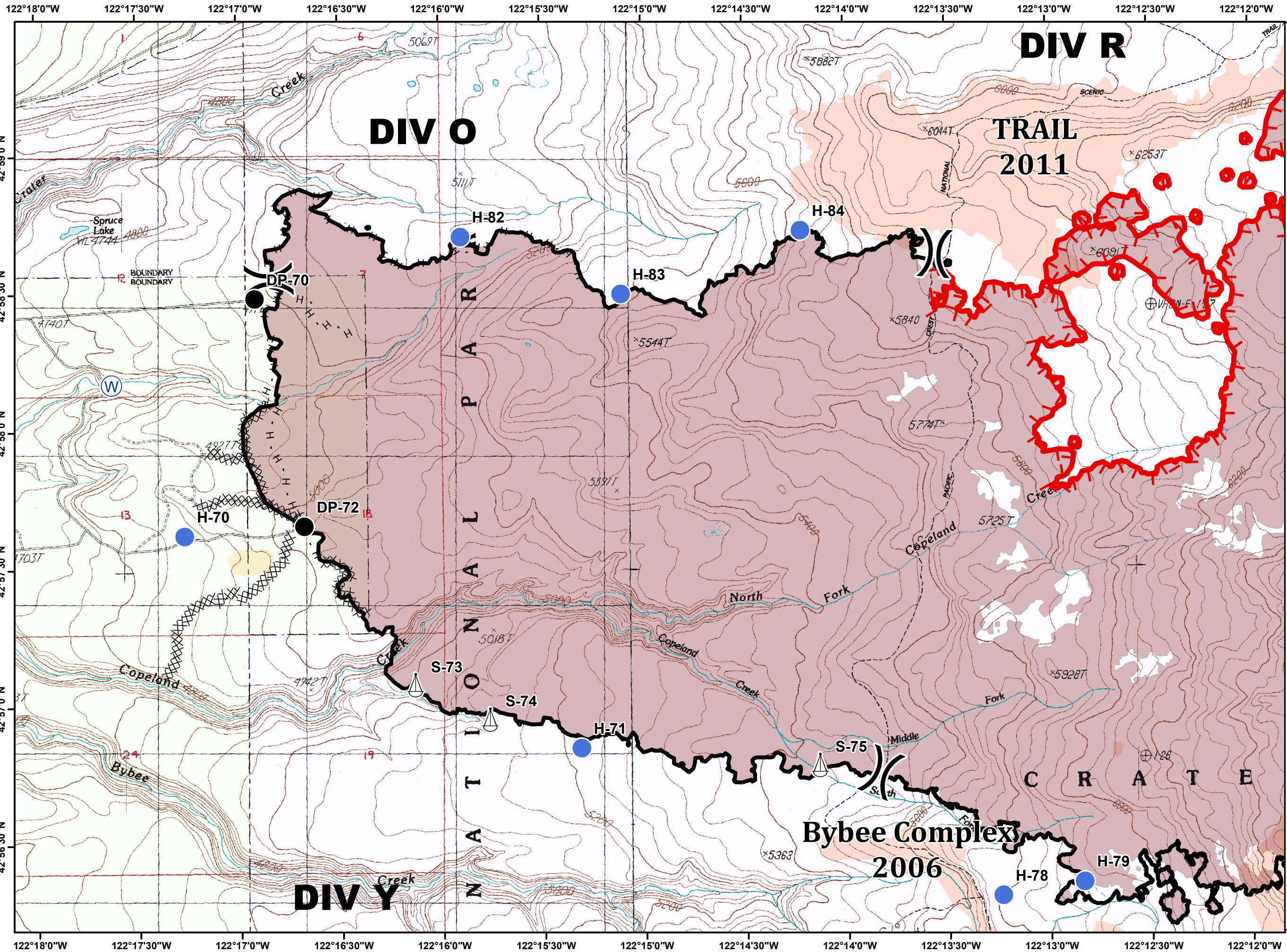
Branch II
High Cascades Cplx
IAP

August 31, 2017



- highways
- Drop Point
- Water Source
- Uncontrolled Fire Edge
- H - H - Hand Line
- R - R - Road as Completed Line
- Planned Fire Line
- USFS
- Private
- Trails
- Fire Area



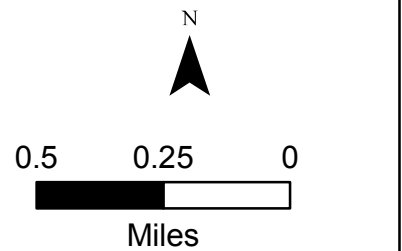


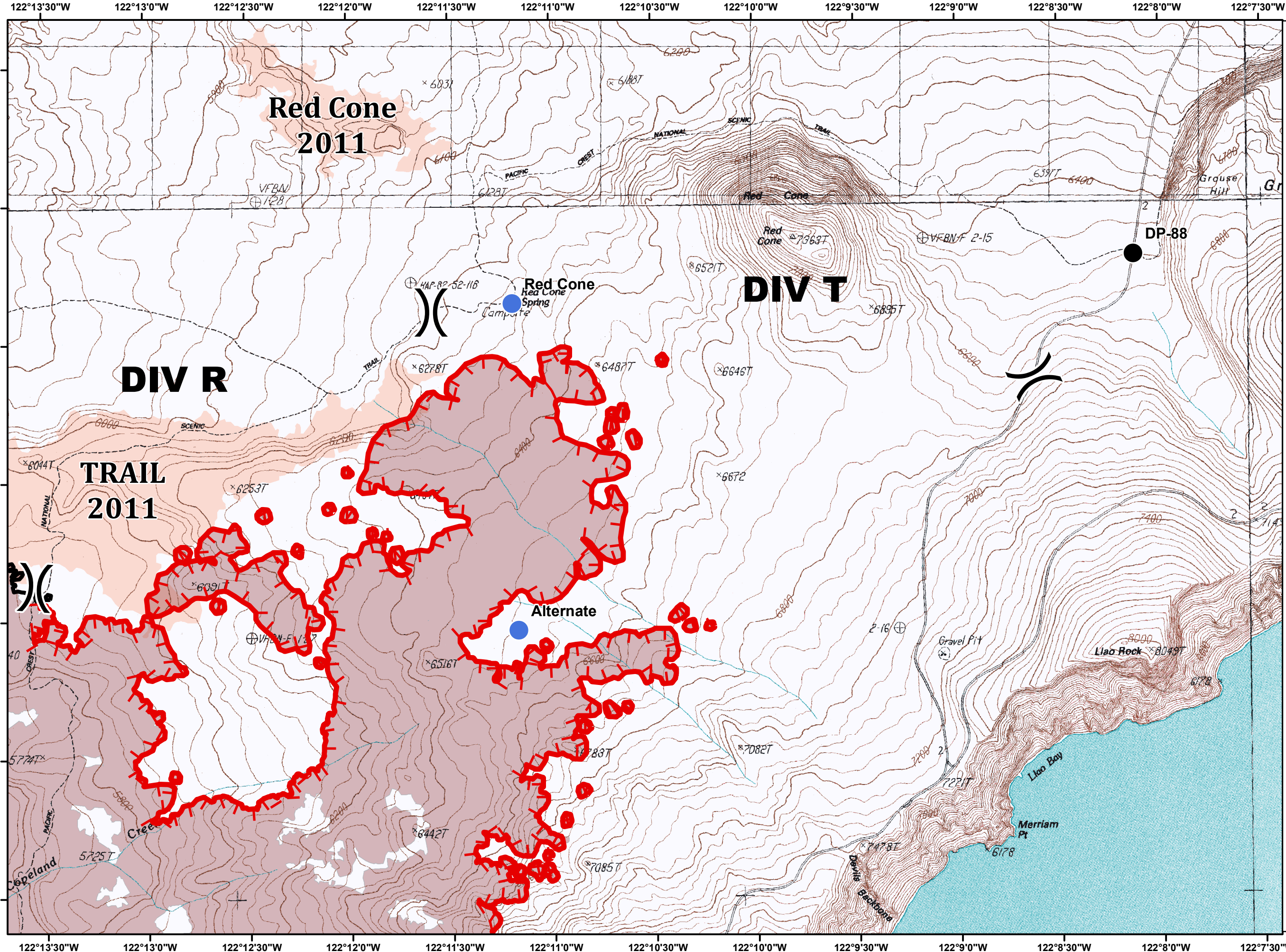
Spruce Lake
High Cascades Cplx
IAP

August 31, 2017



- Drop Point
- Helispot
- ⚓ Sling Site
- Ⓜ Water Source
- └─┘ Uncontrolled Fire Edge
- XXXXX Completed Dozer Line
- Completed Line
- H - H - Hand Line
- Crater Lake National Park
- USFS
- Trails
- Fire Area
- Historic Fires
- Historic Fire Perimeters



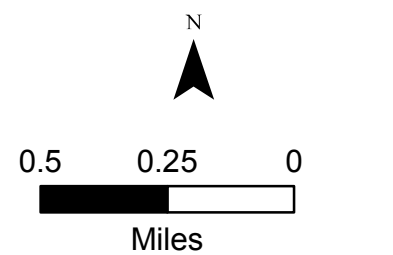


Spruce Lake
High Cascades Cplx
IAP

August 31, 2017



- Drop Point
- Helispot
- └─ Uncontrolled Fire Edge
- Completed Line
- Crater Lake National Park
- Trails
- Fire Area
- Historic Fires



122°14'30"W 122°14'0"W 122°13'30"W 122°13'0"W 122°12'30"W 122°12'0"W 122°11'30"W 122°11'0"W 122°10'30"W 122°10'0"W 122°9'30"W 122°9'0"W 122°8'30"W

42°58'0"N
42°57'30"N
42°57'0"N
42°56'30"N
42°56'0"N
42°55'30"N

122°14'30"W 122°14'0"W 122°13'30"W 122°13'0"W 122°12'30"W 122°12'0"W 122°11'30"W 122°11'0"W 122°10'30"W 122°10'0"W 122°9'30"W 122°9'0"W 122°8'30"W

Spruce Lake
High Cascades Cplx
IAP

August 31, 2017



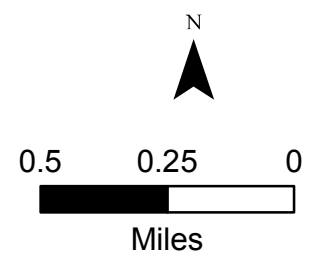
DIV V

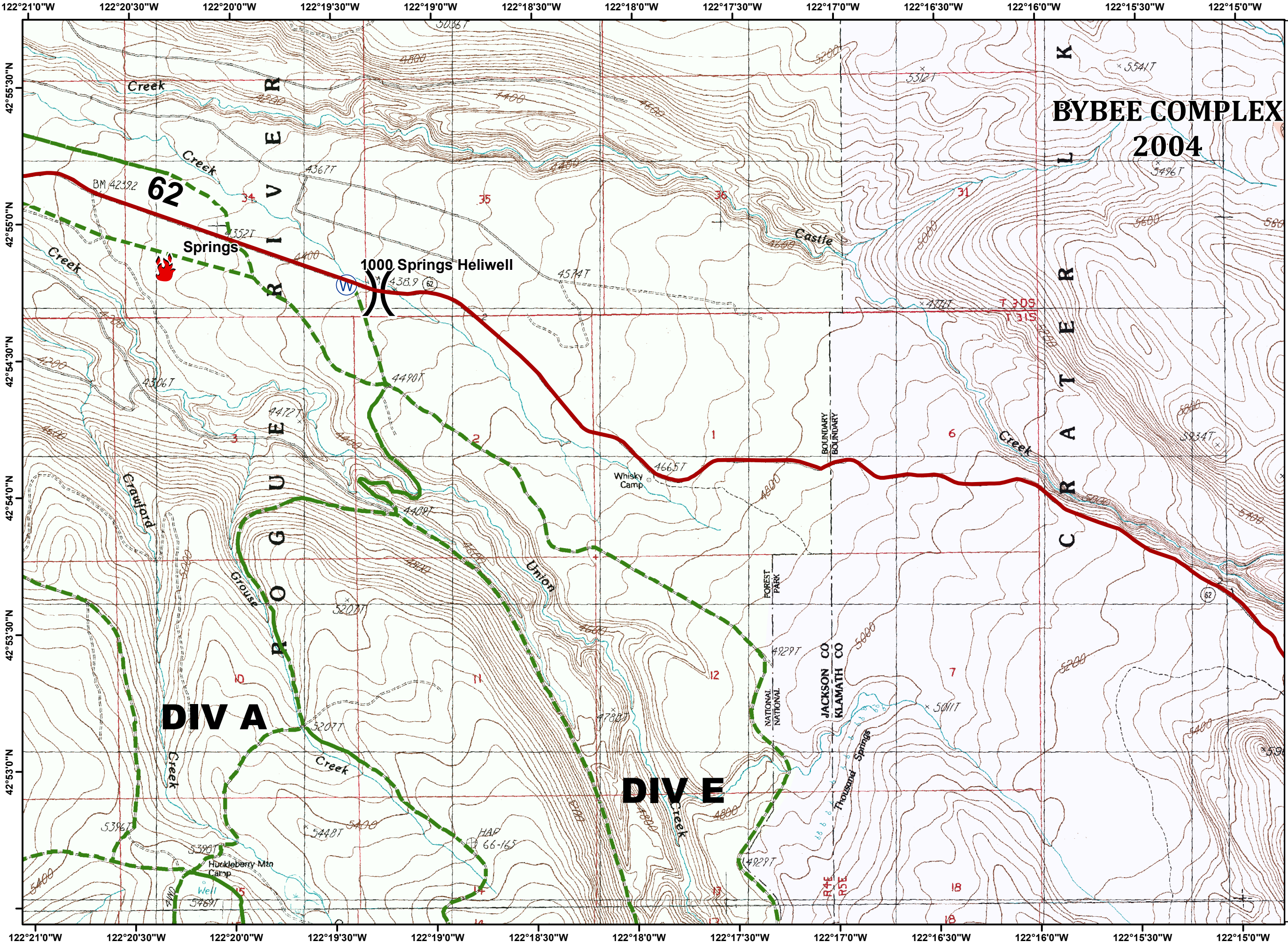
DIV W

BYBEE COMPLEX
2004

Bybee Complex
2006

- Drop Point
- Helispot
- Ⓡ Repeater
- ⚓ Sling Site
- Uncontrolled Fire Edge
- Completed Line
- Crater Lake National Park
- Trails
- Fire Area
- Historic Fires





Page : 1B

Blanket Creek
High Cascades Cplx
IAP

2004

August 31, 2017



- highways
- Fire Location
- Water Source
- Crater Lake National Park
- USFS
- Trails
- Historic Fires

N

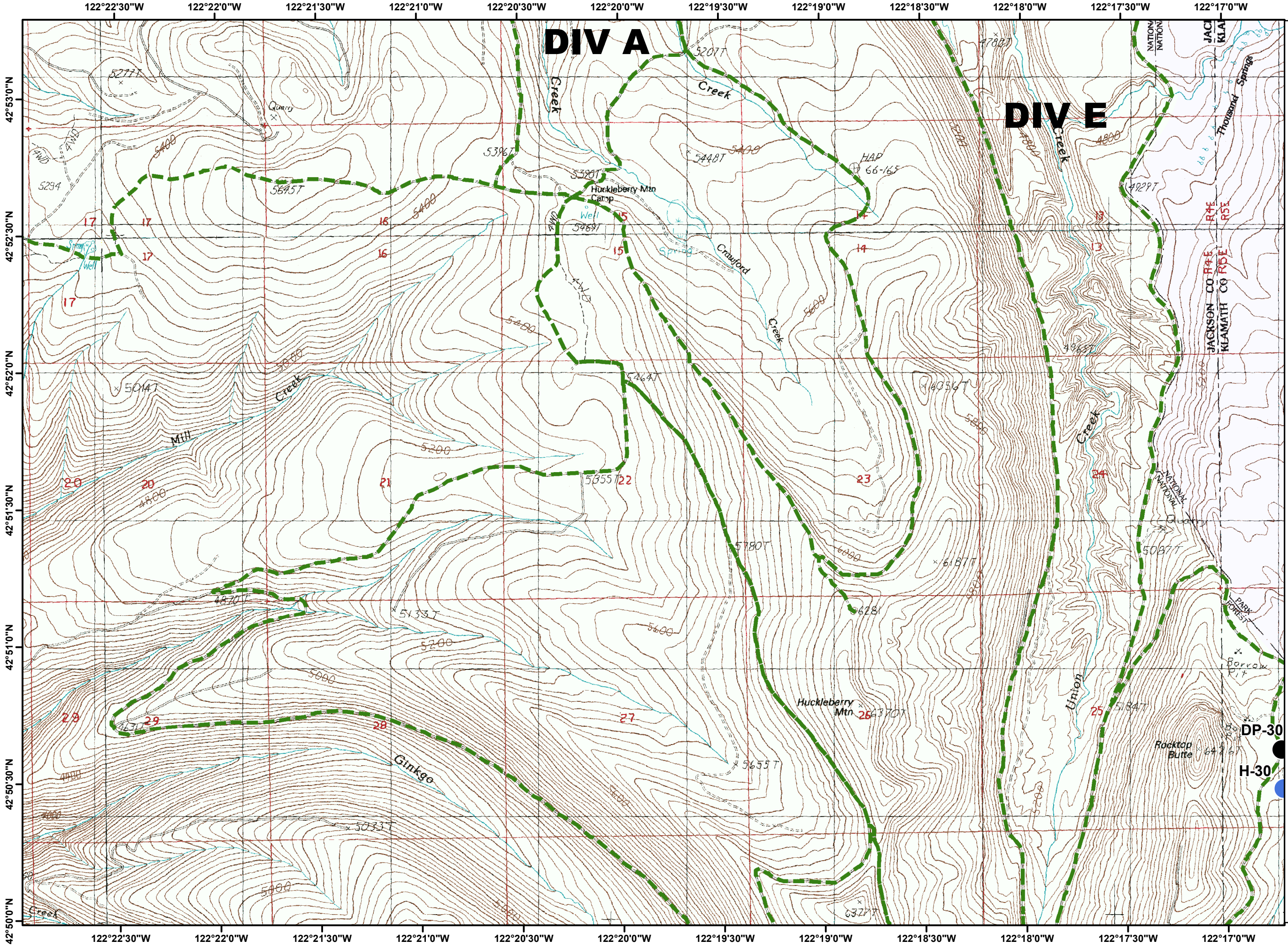


0.5 0.25 0

Miles




NORTHWEST INCIDENT MANAGEMENT TEAM



Page : 2B

Blanket Creek
High Cascades Cplx
IAP

August 31, 2017




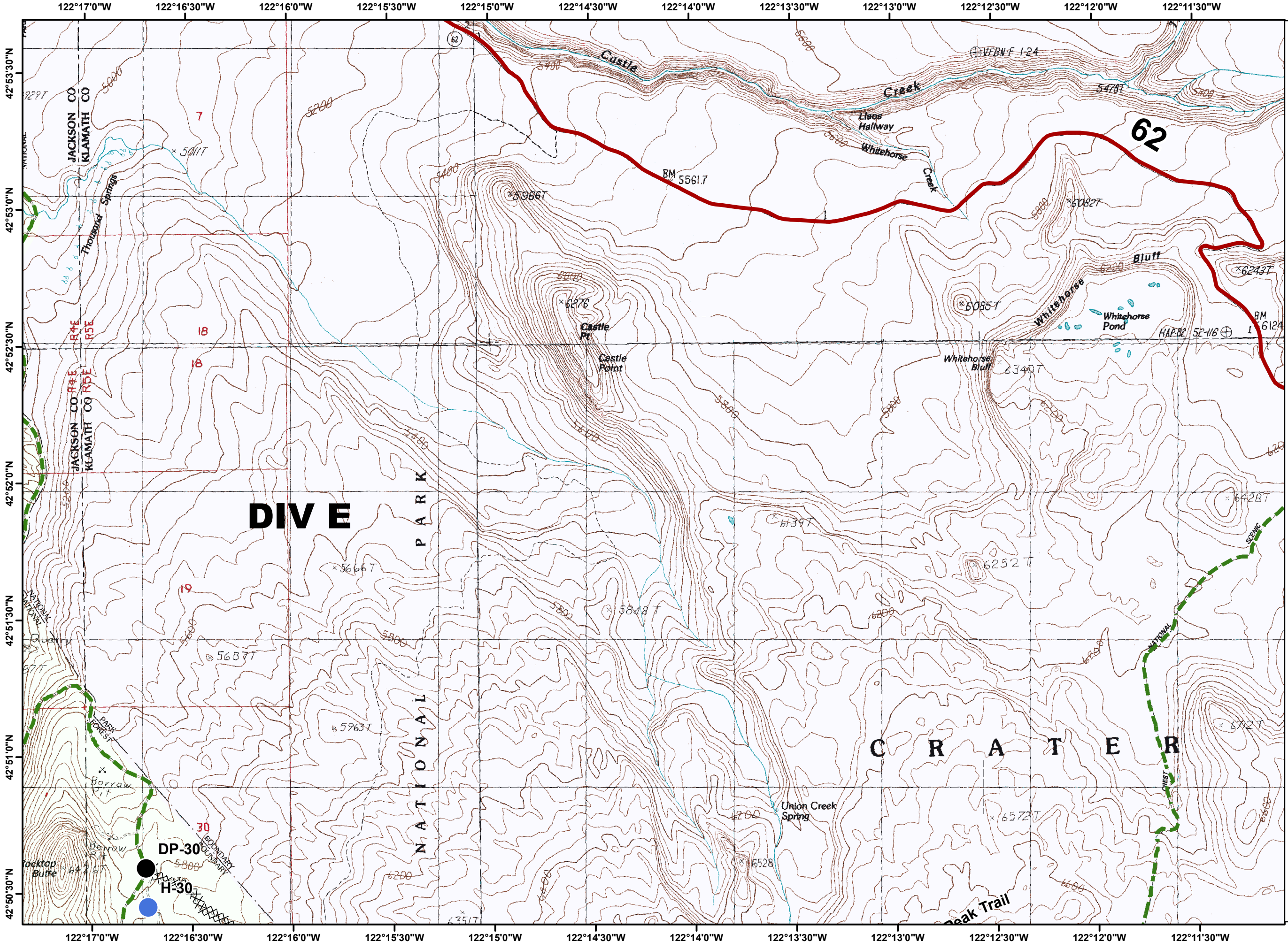
Legend:

- Drop Point
- Helispot
- Completed Dozer Line
- Crater Lake National Park
- USFS
- Trails

Scale: 0.5 0.25 0 Miles

North Arrow






Page : 3B

Blanket Creek
High Cascades Cplx
IAP

August 31, 2017



highways

Drop Point

Helispot

Completed Dozer Line


Crater Lake National Park
USFS

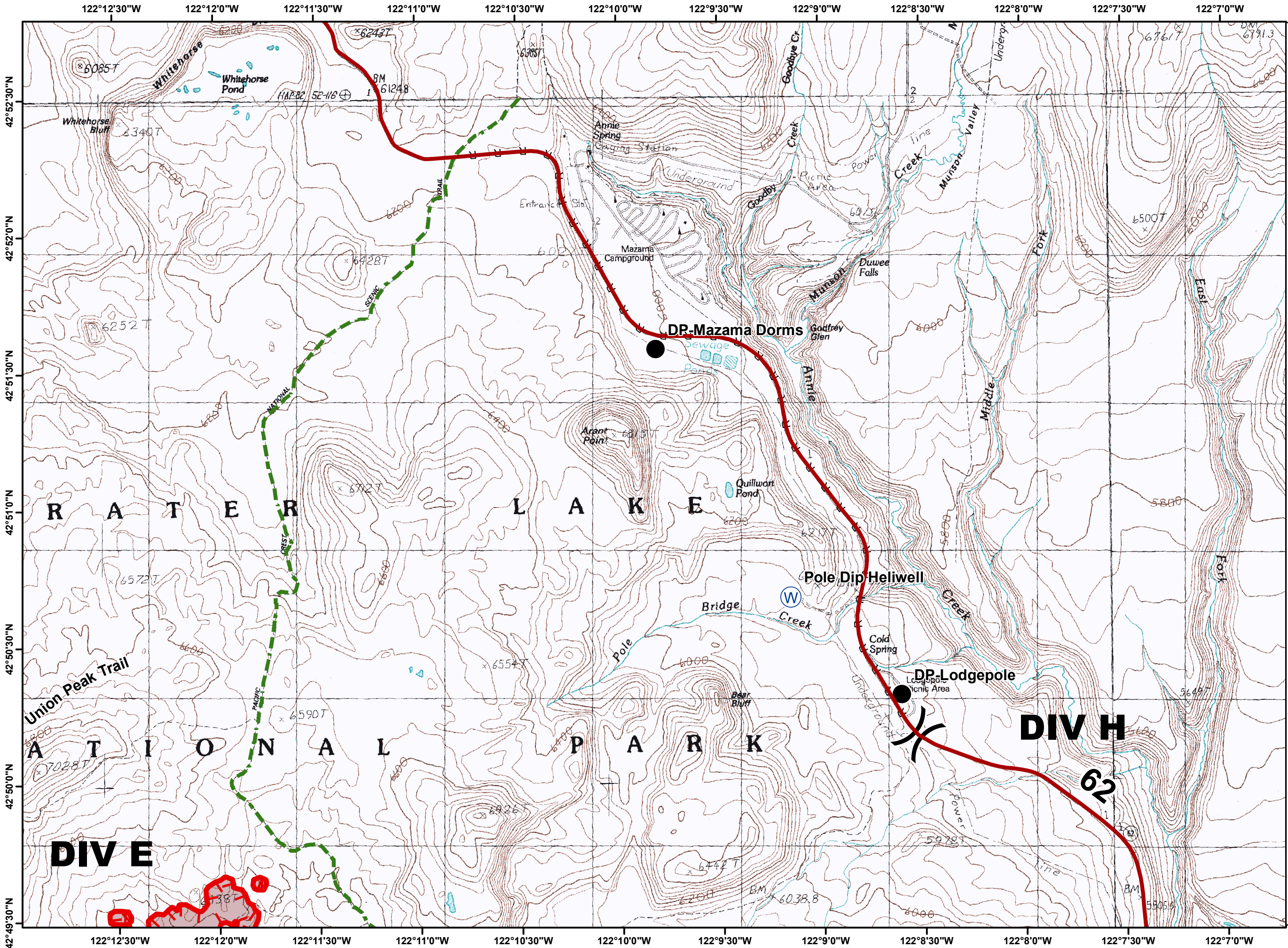
Trails

N

0.5 0.25 0

Miles





Page : 4B

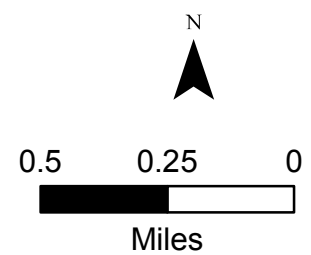
Blanket Creek

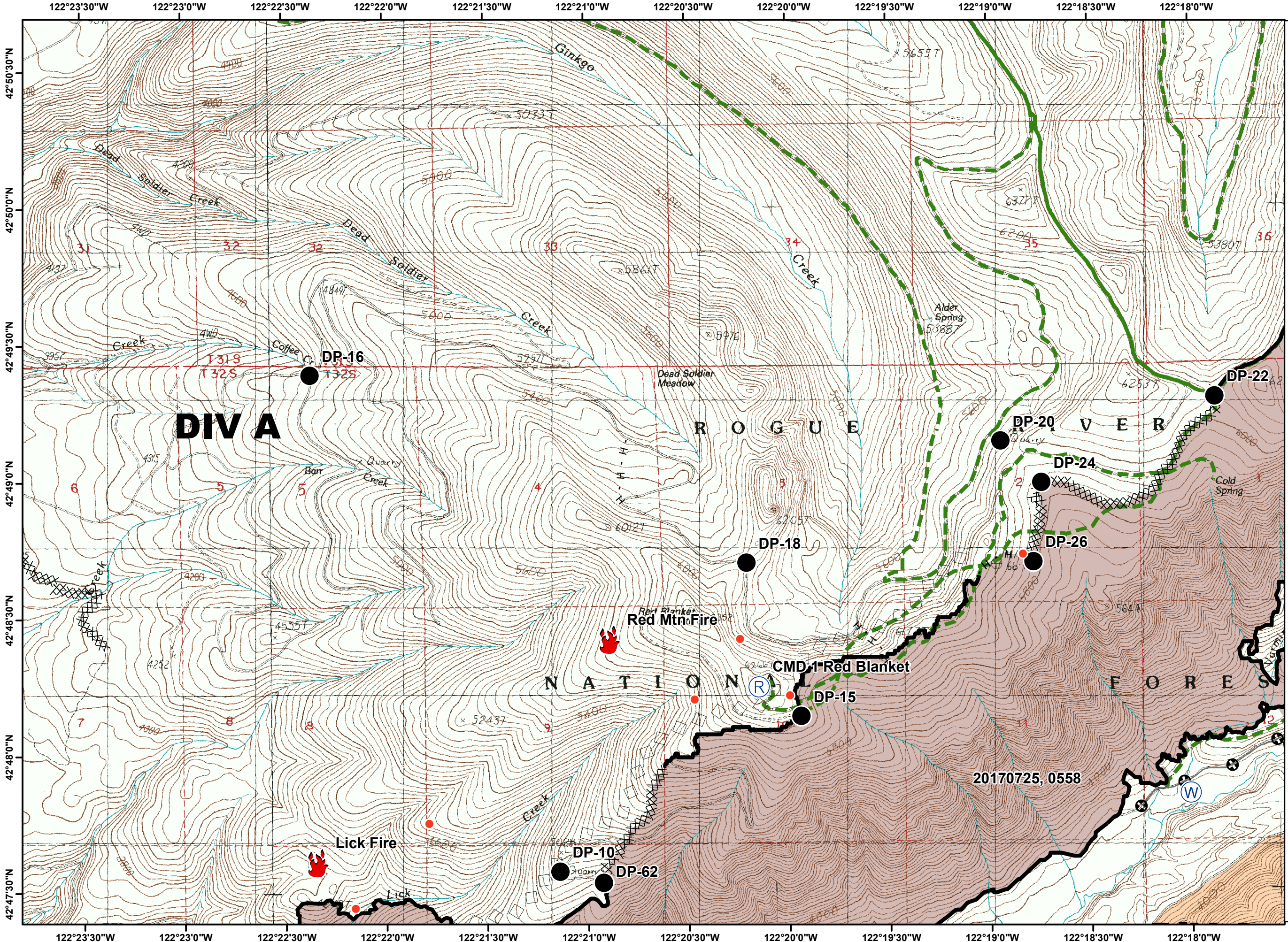
High Cascades Cplx
IAP

August 31, 2017



- highways
- Drop Point
- Water Source
- Uncontrolled Fire Edge
- R - R - Road as Completed Line
- Crater Lake National Park
- Trails
- Fire Area






















Page : 5B


Blanket Creek
High Cascades Cplx
IAP

August 31, 2017




-  Drop Point
-  Fire Location
-  Helispot
-  Hot Spot
-  Repeater
-  Water Source
-  Completed Dozer Line
-  Completed Line
-  Hand Line
-  Aerial Retardant Drop
-  Other
-  USFS
-  Trails
-  Fire Area
-  Historic Fires
-  Historic Fire Perimeters


N



0.5 0.25 0



Miles



-

A horizontal scale bar with a black rectangular fill. Above the bar, the numbers 0.5, 0.25, and 0 are positioned from left to right. Below the bar, the word "Miles" is centered.



122°13'30"W 122°13'0"W 122°12'30"W 122°12'0"W 122°11'30"W 122°11'0"W 122°10'30"W 122°10'0"W 122°9'30"W 122°9'0"W 122°8'30"W 122°8'0"W 122°7'30"W

42°49'30"N

42°49'0"N

42°48'30"N

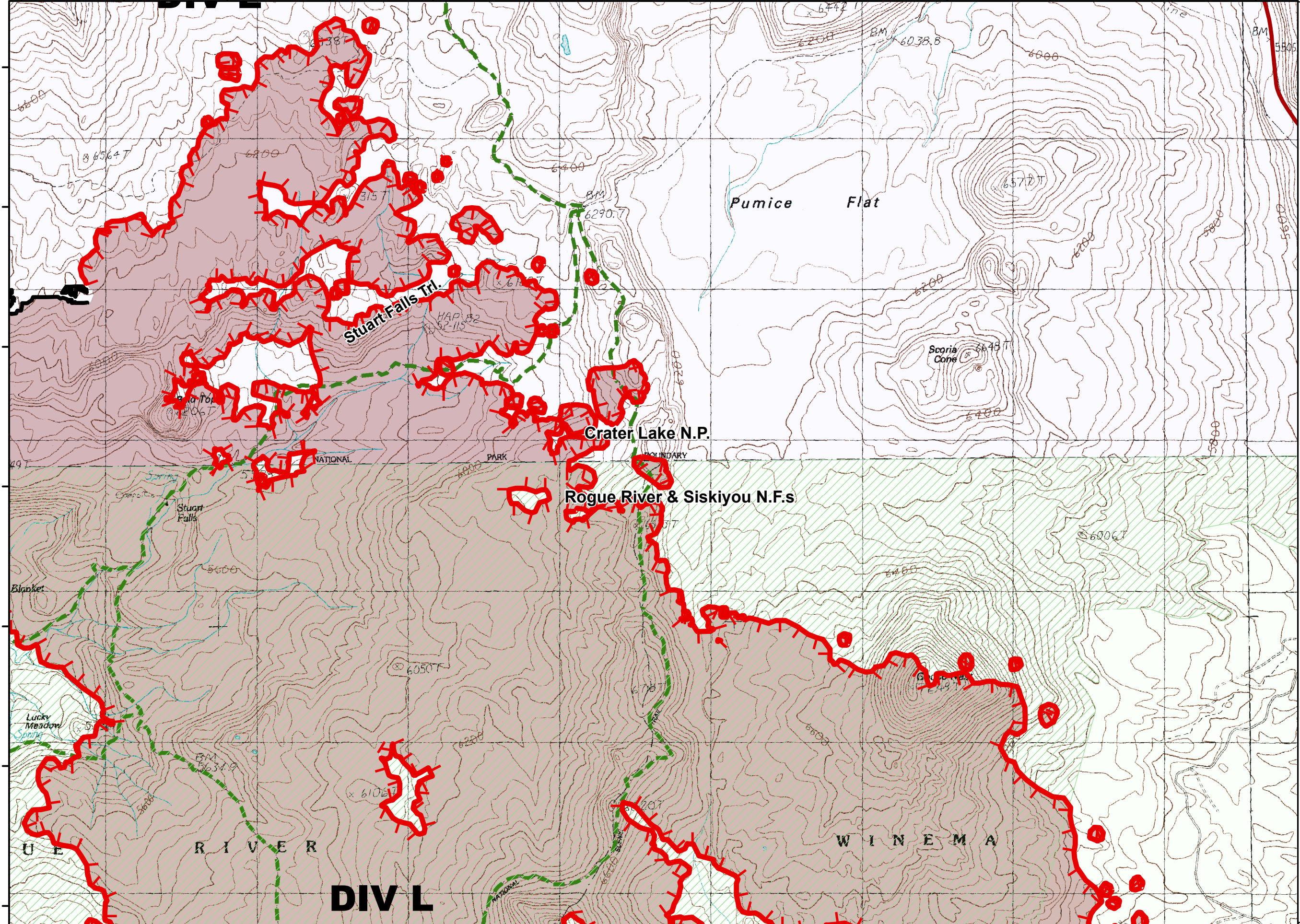
42°48'0"N

42°47'30"N

42°47'0"N

42°46'30"N

42°46'0"N



Page : 7B

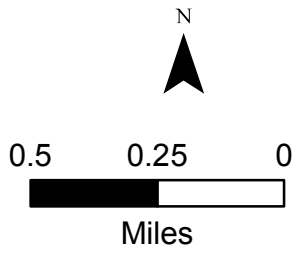
Blanket Creek

High Cascades Cplx
IAP

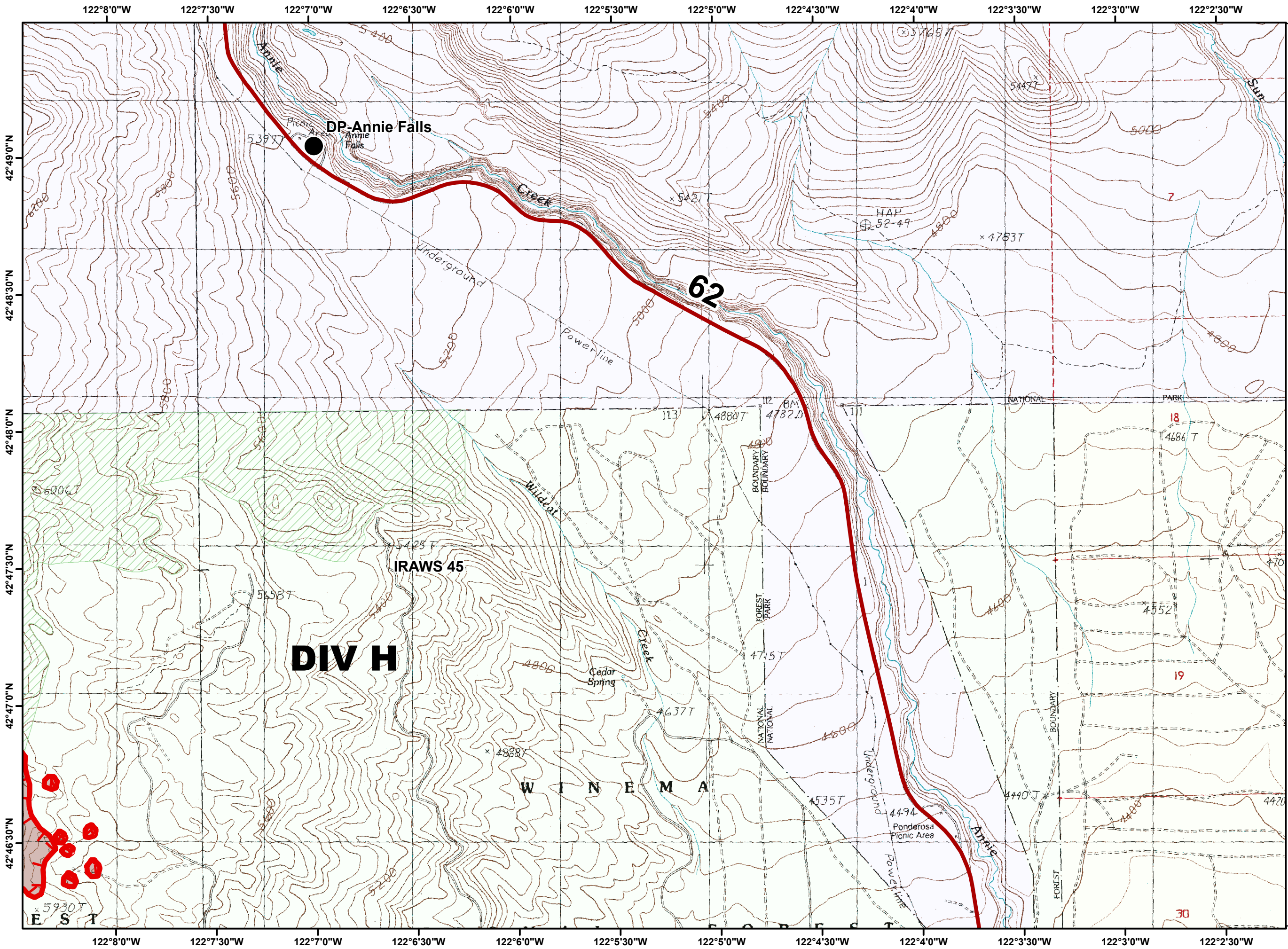
August 31, 2017



- highways
- Uncontrolled Fire Edge
- Completed Line
- Crater Lake National Park
- USFS
- Wilderness
- Trails
- Fire Area



122°13'30"W 122°13'0"W 122°12'30"W 122°12'0"W 122°11'30"W 122°11'0"W 122°10'30"W 122°10'0"W 122°9'30"W 122°9'0"W 122°8'30"W 122°8'0"W 122°7'30"W



Page : 8B

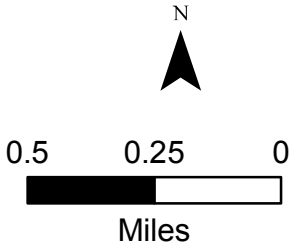
Blanket Creek

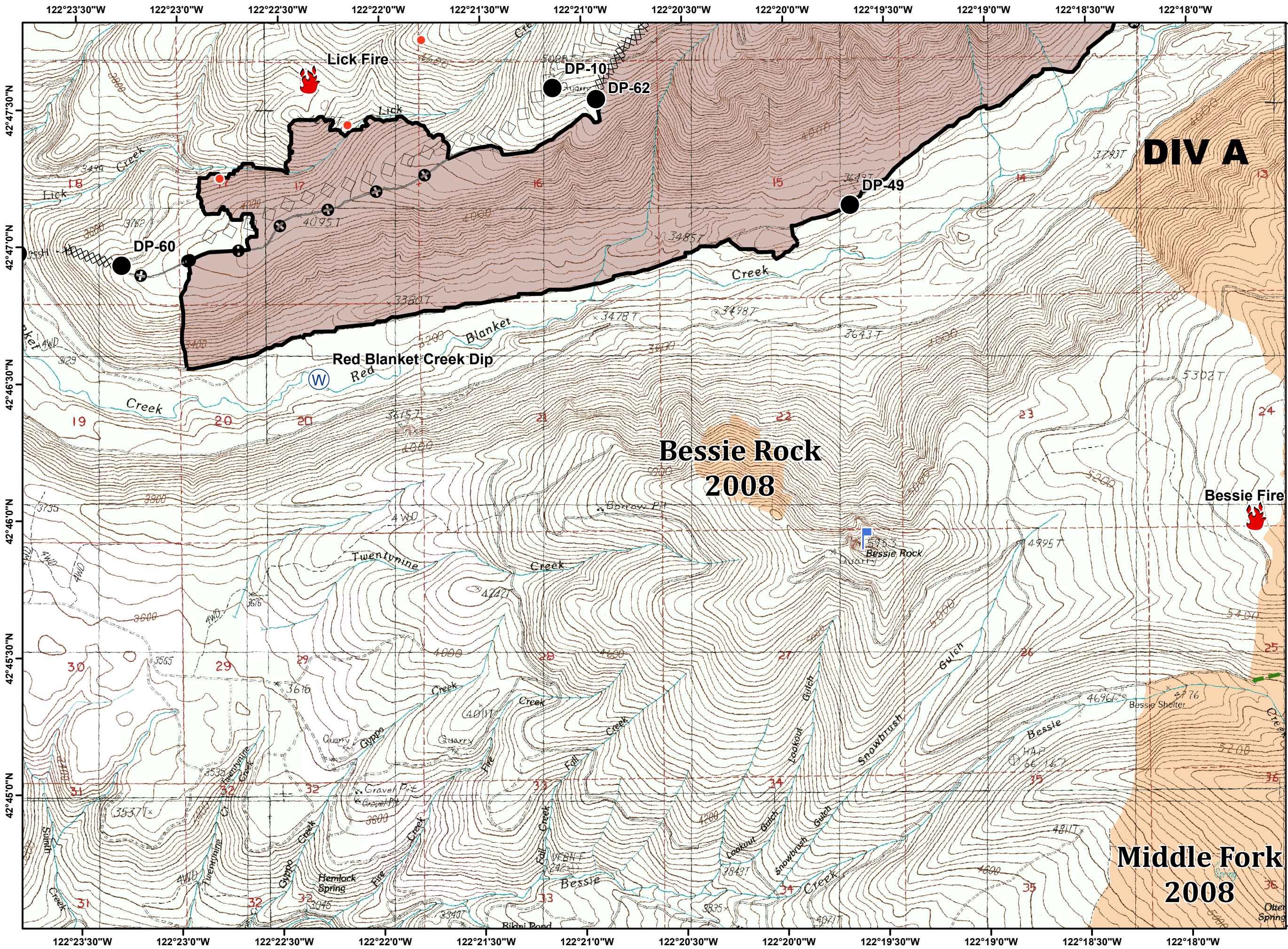
High Cascades Cplx
IAP

August 31, 2017



- highways
- Drop Point
- Uncontrolled Fire Edge
- Crater Lake National Park
- State Forests
- USFS
- Wilderness
- Trails
- Fire Area






Blanket Creek

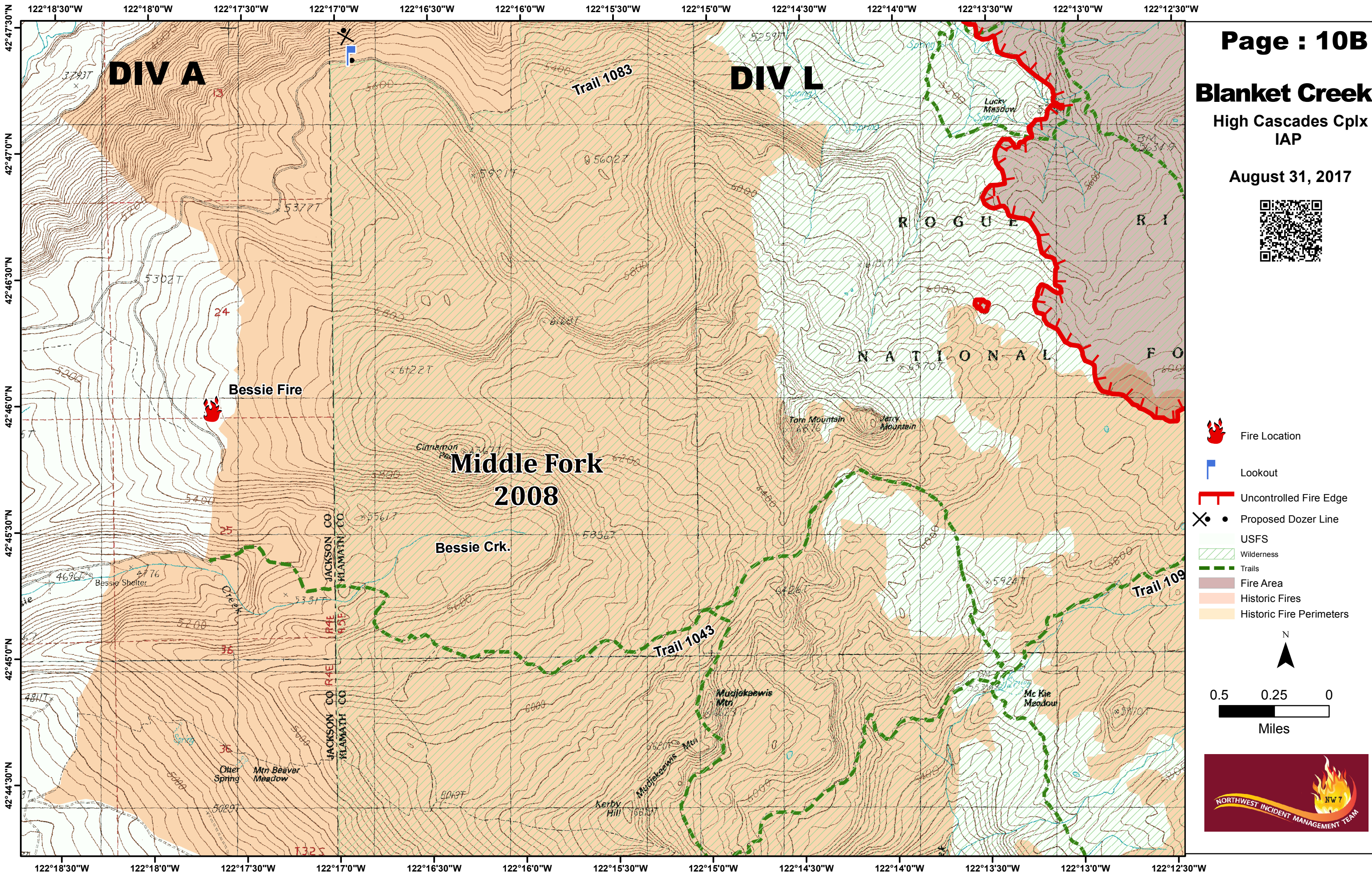
High Cascades Cplx
IAP

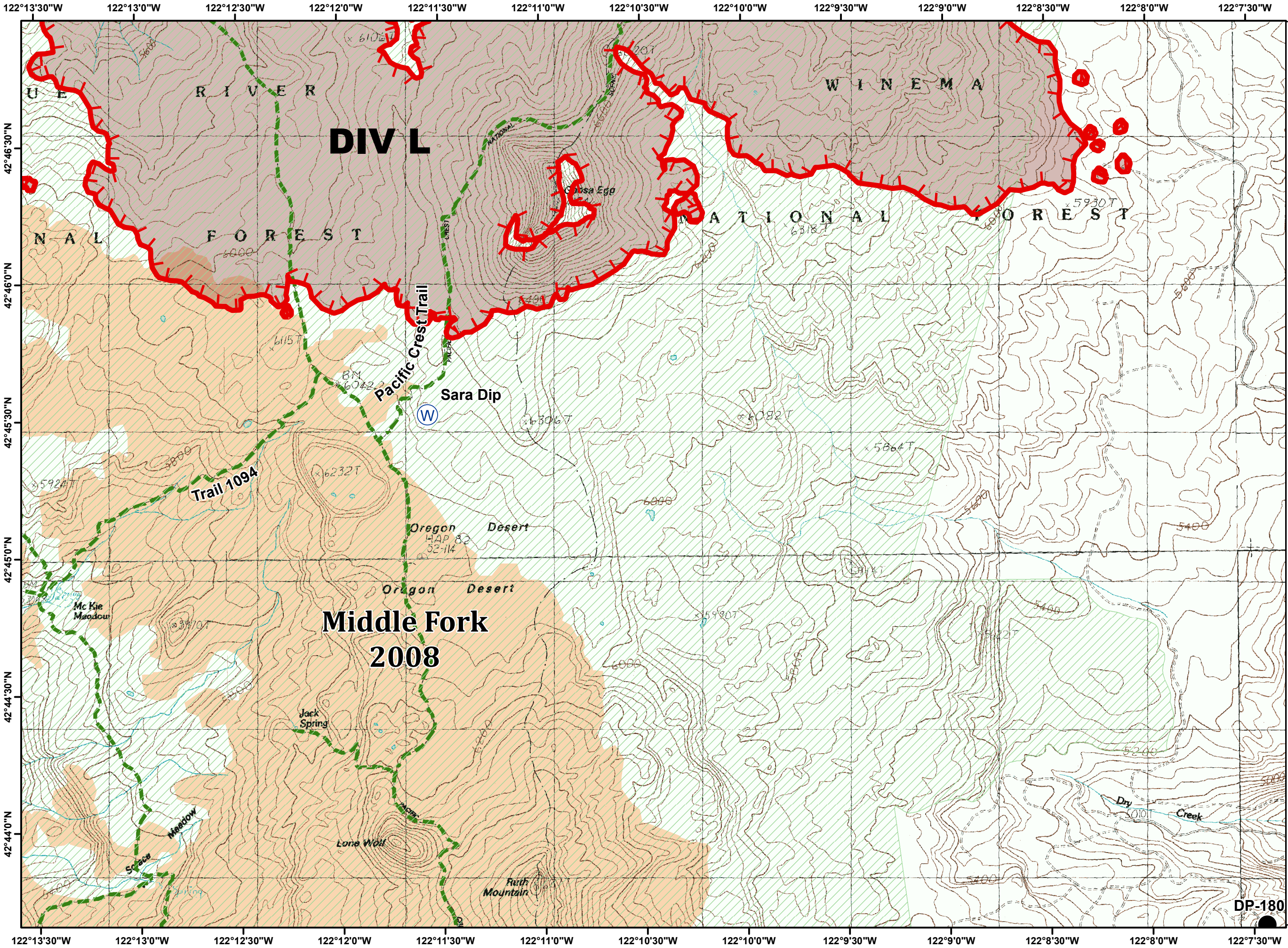
August 31, 2017



- Drop Point
- Fire Location
- Hot Spot
- Lookout
- Water Source
- Completed Dozer Line
- Completed Line
- Hand Line
- Aerial Retardant Drop
- Other
- USFS Private
- Trails
- Fire Area
- Historic Fires
- Historic Fire Perimeters







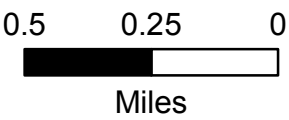
Blanket Creek

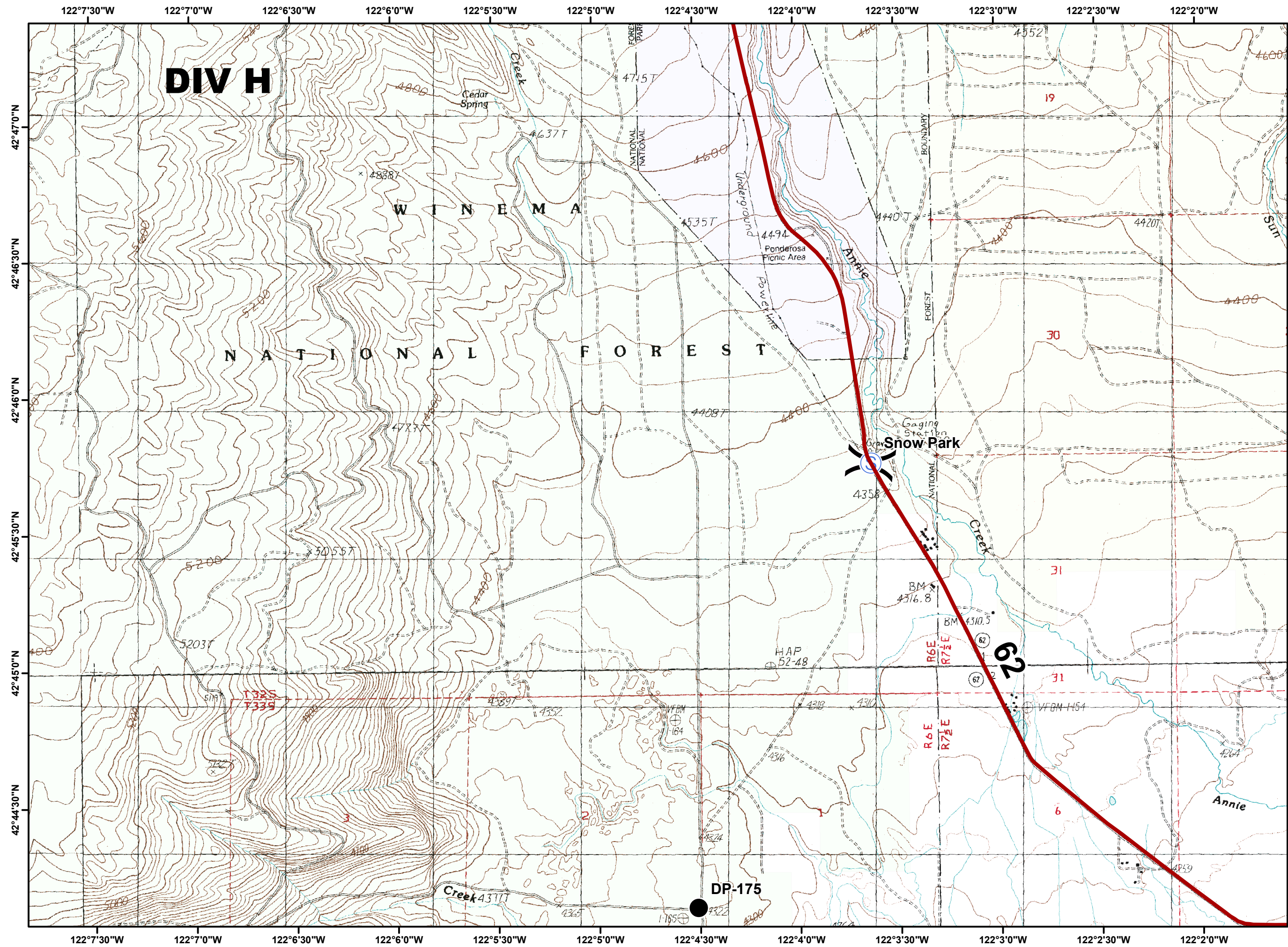
High Cascades Cplx
IAP

August 31, 2017



- Drop Point
- Ⓜ Water Source
- └ Uncontrolled Fire Edge
- USFS
- ▨ Wilderness
- Trails
- Fire Area
- Historic Fires
- Historic Fire Perimeters





Blanket Creek

High Cascades Cplx
IAP

August 31, 2017



- highways
- Drop Point
- Staging Area
- Crater Lake National Park
- State Forests
- USFS
- Private
- Trails

